
# **Christchurch City Council**


# Denton Park Management Plan 1987 (incorporating amendments 6 July 2018)







From Google Maps 2017



From Google Maps 2017

## **TABLE OF CONTENTS**

1	OVERVIEW	1
	1.1 Location	1
	1.2 Park Map	2
2	OBJECTIVES	3
3	MANAGEMENT POLICIES	3
	3.1 CONTROL OF RESERVES	3
	3.2 PLAN REVIEW AND MANAGEMENT	3
	3.3 PLAY EQUIPMENT	3
	3.4 PLAYING FIELDS	3
	3.5 SPORTS FACILITIES	4
	3.6 LANDSCAPE DEVELOPMENT AND MAINTENANCE	4
	3.7 BUILDINGS AND STRUCTURES	4
	3.8 PARK FURNITURE	5
	3.9 SIGNS	5
	3.10 VEHICLES AND PARKING	5
	3.11 PEDESTRIAN AND CYCLE ACCESS	6
	3.12 LIGHTING	6
	3.13 EASEMENTS	6
	3.14 LEASES AND LICENCES	6
	3.15 FENCING	7
	3.16 COMMUNITY INVOLVEMENT	7
4.	RESOURCE INFORMATION	7
	Purpose of the Park	7
	4.1.1 Legal Description	7
	Description	9 ი
	4.1.4 Soils	
	4.1.5 Flora and Fauna	9
	4.1.6 Present use facilities	
	4.1.7 Zoning	
	7. I.U AHAIVƏIƏ ULUR NEƏCIVE III IIIC AİEA	1.1

### 1 OVERVIEW

This management plan has been prepared specifically for Denton Park Recreation Reserve, hereafter referred to as Denton Park.

Denton Park is managed and administered by the Christchurch City Council ("the Council").

This management plan has been prepared pursuant to Section 41 of the Reserves Act 1977, to "... provide for and ensure the use, maintenance, protection (or) preservation ..." of this reserve, and to guide development appropriate to its classified purpose.

Objections and suggestions made to the draft management plan have been incorporated into this document where appropriate.

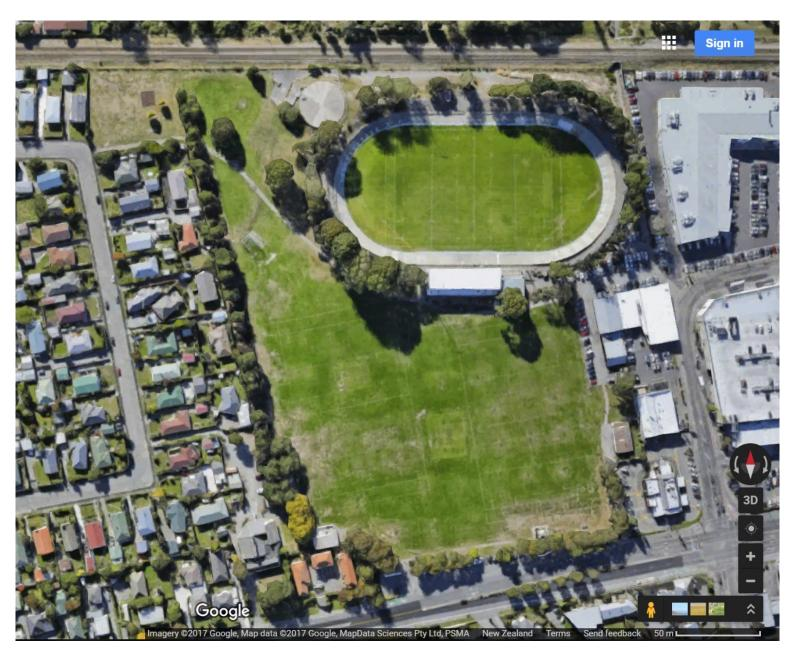
This document was approved by the Paparua County Council on the 2nd June 1987 and is now in force. Amendments were approved by the Halswell-Hornby-Riccarton Community Board on 6<sup>th</sup> July 2018. It is to be used by the Council and its staff in the management of this reserve and provides the public with the guidelines on their rights to and use of the reserve.

### 1.1 Location

Denton Park is situated in the suburb of Hornby. It is located on the Main South Road just south of the Hornby Mall area and extends to frontages on Chalmers Street and Kathleen Crescent.

Access to Denton Park may be gained from the Main South Road, Chalmers Street and Kathleen Crescent. A footpath and cycleway traverses the Park from Kathleen Crescent through to Chalmers Street.

# 1.2 Park Map



From Google Maps 2017

### 2 OBJECTIVES

- (i) To manage Denton Park as recreational open space for the benefit, use and enjoyment of the community.
- (ii) To maintain and develop Denton Park with particular reference to its continued use as an area predominantly for organised outdoor sport.

### 3 MANAGEMENT POLICIES

The objectives set out above, state the Council's intentions for Denton Park and the following policies indicate how the Council proposes to attain these objectives.

### 3.1 CONTROL OF RESERVES

**POLICY:** 1 That the control and administration of this reserve be retained by the Christchurch City Council.

### 3.2 PLAN REVIEW AND MANAGEMENT

POLICY: 2 That this management plan be reviewed as necessary in accordance with changing circumstances on the Park.

### 3.3 PLAY EQUIPMENT

**POLICIES:** 3 That further play equipment or extensions to existing play facilities may be constructed if considered appropriate.

That all play equipment be maintained and installed to a safe and acceptable standard in accordance with the N.Z. Standard Specification for Playgrounds and Playground Equipment.

### 3.4 PLAYING FIELDS

**POLICIES:** 5 That the playing fields be maintained to an acceptable standard.

That the organised use of sports fields and play areas be subject to annually reviewed rental agreements.

7 That flexibility of use of sports fields and play areas be encouraged where possible.

<u>Explanation</u>: The demand for outdoor playing space necessitates a multi-use approach where practicable.

### 3.5 SPORTS FACILITIES

**POLICIES:** 8 That t

- **8** That the cycle track and surrounds be maintained to an acceptable condition.
- **9** That the Denton Oval grandstand, changing rooms and ancillary facilities be maintained to a satisfactory standard and kept clear of all club equipment.
- That use of and admission to Denton Oval be regulated and determined as the Council sees fit in accordance with Section 53 of the Reserves Act 1977.
- That the Canterbury Track Cycling Committee be permitted to retain a storage facility under the Denton Oval grandstand.
- That a custodian be appointed to open, close and oversee the use of Denton Oval when booked for sporting functions.

### 3.6 LANDSCAPE DEVELOPMENT AND MAINTENANCE

**POLICIES:** 

- That the grassed area and plantings be maintained to an acceptable standard.
- 14 That landscape development plans aimed at widening the use and improving the appearance of Denton Park be prepared and implemented as required.

<u>Explanation</u>: Effective landscape planning is required to enhance the visual and functional features of the Park.

### 3.7 BUILDINGS AND STRUCTURES

**POLICIES:** 

- That the only buildings permitted to be constructed on Denton Park are those considered appropriate to the predominantly outdoor recreational use of the Park.
- That all buildings be maintained to an acceptable standard.

- 17 That a multi-use approach to existing buildings be encouraged where practicable.
- That extensions to existing buildings will be permitted as considered necessary and desirable, and where they meet Park landscape, design and Reserves Act requirements.
- That new public utilities on Denton Park are primarily to service the Park, comply with all requirements of the Reserves Act and the reserve classification, and are survey mapped.
- That the existing pumping station and reservoir be landscaped to reduce their visual impact.

<u>Explanation</u>: It is essential that buildings on the Park have minimum visual impact and do not inhibit the effective outdoor recreational use.

### 3.8 PARK FURNITURE

**POLICY:** 21 That adequate furniture appropriate to the use of the Park

is to be installed, i.e. seating, tables, rubbish containers,

etc..

### **3.9 SIGNS**

POLICIES: 22 That those signs necessary for the identification, control

and management of the Park will be provided.

That advertising hoardings be permitted to be erected

inside the Oval fence.

### 3.10 VEHICLES AND PARKING

POLICIES: 24 That no motor vehicles or motor cycles, other than those required for maintenance and development, be permitted on the Park except in properly formed and clearly defined

parking areas or roadways.

That the metal led roadway servicing the pumping station be maintained to an acceptable standard.

That shade trees are established and maintained to moderate the visual effect and the temperature of the parking areas.

### 3.11 PEDESTRIAN AND CYCLE ACCESS

### POLICIES:

- That continued access for pedestrians be provided into Denton Park and pathways constructed and maintained as appropriate.
- That a network of safe and accessible walking, running and cycle routes linking through the Park are provided and maintained.
- 29 That cycle parking be provided where considered necessary.
- That the pathway across Denton Park linking Kathleen Crescent and Chalmers Street be retained for both cycle and pedestrian use.
- That provision be made for a future cycleway route crossing from Kyle Park to Denton Park via the existing driveway to link with Chalmers Street.

### 3.12 LIGHTING

### **POLICIES:**

- That outdoor lighting be provided if considered necessary to ensure safe and convenient use of the Park.
- That the floodlights installed to illuminate Denton Park Oval be maintained in good condition.

### 3.13 EASEMENTS

POLICY:

That easements over the Park be granted only for essential underground services, and that restoration be required as a condition of the easement being granted.

### 3.14 LEASES AND LICENCES

34

### **POLICIES:**

- That any new leases shall be for building sites only and granted in accordance with the Council Lease policy.
- That all existing leases shall, at the date of expiry, be renegotiated in terms of the Council Lease policy.
- 37 That annual inspections be carried out in respect of all ancillary liquor licences, held by organisations resident on Denton Park.

### 3.15 FENCING

### **POLICIES:** 38 That all existing fencing be maintained in good condition.

- That all road boundary fences be of low profile and remain visually unobtrusive.
- That consistency in fencing design and materials be encouraged around the perimeter of the Park.
- That, if necessary, internal fencing shall be erected to facilitate more effective control and. safe use of the Park (i.e. around carpark or driveway areas).

### 3.16 COMMUNITY INVOLVEMENT

# POLICY: 42

- That local residents and/or service groups be encouraged to take an interest in the management of Denton Park and to help with its development.
- That local groups, schools and the general public are encouraged to use the Park for educational and recreational purposes.

### 4. RESOURCE INFORMATION

### **Purpose of the Park**

The Park was initially created due to a gift of most of the land by Mr Stanley Denton in 1952 for the purpose of a recreation ground.

### 4.1.1 Legal Description

Denton Park is comprised of RS 41304 and Lot 77 DP 27454 with a total area of 7. 3850 hectares.

### 4.1.2 Reserve Classification

Denton Park is mostly classified Recreation Reserve in accordance with the Reserves Act 1977.

Recreation Reserves are classified for two purposes. To provide for: —

- i. The recreation and sporting activities and the physical welfare and enjoyment of the public.
- ii. The protection of the natural environment and beauty of the countryside, with emphasis on the retention of open space, and on outdoor recreational activities.



### **Description**

### 4.1.3 History

The land on which Denton Park is now situated was originally a rough broom covered paddock owned by a Christchurch businessman, Mr Stanley Denton. In 1952 Mr Denton gifted the equivalent of just over six hectares of this land to the residents of Hornby as for the purpose of a recreational ground. Then, in 1953 a further one hectare (approximately) of the land was purchased from Mr Denton to improve the Park's frontage with what is the current day Main South Road. In July 1955 the Paparua County council assumed control of the reserve in the capacity of a Domains Board. Soon after, the Council organised a public meeting with all interested parties invited to attend to decide on the future use of the reserve.

This meeting resulted in the decision to construct a cycle track on the reserve despite some opposition in respect of the fluctuating interest and involvement in the local cycling clubs at that time. In 1974 the original cycle track was upgraded to international standards as the cycling venue for the Commonwealth Games. In 1981 the Park was formally vested in the Council as a recreation reserve. In 1969 an area of 2,557 square metres that adjoined the Park was taken as reserve contribution from a residential subdivision in Kathleen Crescent, and was incorporated as part of the Park.

### 4.1.4 Soils

The predominant soil types on Denton Park are Waimakariri very stony sandy loam, Waimakariri shallow fine sandy loam and Waimakariri fine sandy loam on sand. These soils are well drained to excessively drained and prone to moisture deficiency in summer.

### 4.1.5 Flora and Fauna

Established shelter plantings of both evergreen and deciduous trees are concentrated mainly around the perimeter of the Park and around the cycle track embankment. Further ornamental shrub and tree plantings are located in other areas of the Park. Some more recent planting was carried out along the Main South Road frontage and alongside the cycle/pedestrian pathway.

No significant fauna species exist on Denton Park.

### 4.1.6 Present use facilities

Denton Park is primarily used for active outdoor sports and caters for a number of different uses and codes with Denton Oval being a venue of regional significance.

Denton Oval: This facility includes a cycling velodrome which was upgraded from an old cycling track to international standards for the 1974 Commonwealth Games. It provides the main venue for track cycling in Canterbury and was used for competitive meetings and practices as well as the Combined Schools Cycling programme. Changing rooms, toilets and a covered grandstand with seating for 1,200 people were included as integral parts of the facility. A rugby playing field is located within the inner track area. Flood lighting is provided for both the cycle track and the playing field, which is utilised as the venue for senior night rugby in Christchurch.

Rugby: As well as the Oval being used for rugby there is one other field located on the Park. The Hornby Rugby Football Club have their headquarters on Denton Park with a club pavilion.

Cricket: The Hornby Cricket Club have a pavilion on the Park under which a changing facility is located. The Club has one block on the Park.

Softball: The Hornby United Softball Club use a practice diamond on the Park.

Former Cubs and Scouts den: This building is potentially available for future formalised recreational use.

Denton Park is also used for other organised activities such as fairs. The Park also attracts considerable casual use such as jogging and ball games.

A fitness track with eleven exercise stations has been installed around the perimeter of the Park and some items of play equipment are located in the area of the Park near the Kathleen Crescent frontage.

The cycle and pedestrian pathway that traverses Denton Park provides an important link between the residential area and the Hornby Mall area.

A high-pressure water pumping station and reservoir are also located on the Park, as well as a toilet block open to the public.

### **4.1.7 Zoning**

Denton Park is zoned Open Space Metropolitan Facilities (OMF) in the Christchurch District Plan. This zone accommodates public and private major sports facilities, including, amongst other things, larger recreation facilities that provide for:

- Sufficient land area to accommodate large scale buildings, structures, car parking and, where necessary, buffer areas to minimise 'reverse sensitivity\*' [\*... the impacts of newer uses on prior activities ... (source: Wikipedia)]; and
- Capacity for multifunctional use and provision for co-location of complementary or compatible activities, including community and ancillary commercial activities.

### 4.1.8 Analysis of the Reserve in the area

Denton Park is a particularly significant area of recreational open space in both the Hornby area and South-West Christchurch as a whole. Denton Oval provides a venue for track cycling and senior rugby and is a facility of regional significance, used by people from throughout Canterbury. This Park attracts extensive organised sports use as well as catering for a multitude of casual users. Denton Park's central location in the Hornby area contributes to its importance as an area for outdoor and other recreational activities.