
## **Avon Park. Preliminary Design** Ōtākaro Avon River Corridor.

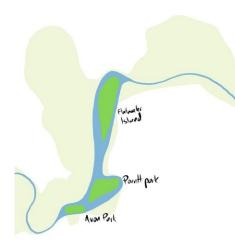
22 December 2022

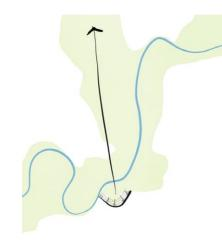
## Isthmus.

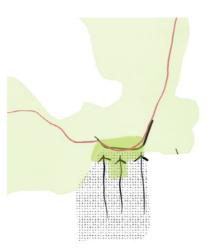


Draft for discussion only.

## **Spatial Principles.**







# Evolve toward an authentic ecosystem.

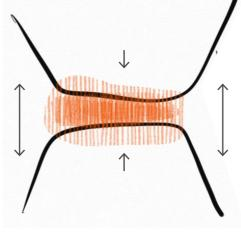
- Give space to the river, for the benefit of all.
- Look ahead to creation of a series of islands or refuges along this reach of the river.
- Lower terrace as a 'habitat island'. Humans and domestic animals discouraged here.
- Self-sustaining environment as a long term goal.
- Focus on moves which will accelerate the area in this direction.
- Integrate stopbanks into authentic ecosystem.

#### An aspect to nature. A place for spectators.

- The park has a long view toward Te Oranga, Waikākāriki.
- Embrace the park's north facing aspect and its history as a river plain below a natural terrace
- Nod to the park's history as a centennial park.
- Look to draw attention to the wider landscape - explore options for both elevation above, and immersion within the landscape.
- Evolution from spectators of sport, to spectators of a selfsustaining ecosystem.

## Bind community, environment and visitors

- Avon Park is the interface between community and the river corridor.
- Park needs to turn from a back to a front.
- City to Sea Pathway will bring visitors, and is an attractive and accessible transport option for the community.
- Work with adjacent land owners to achieve great community connection, ownership and safety.



# Compress and decompress

- Decompress for a better ecological outcomes.
- Compress for a better human outcome.
- In creating space for nature, compress human activities and movement for a higher energy park environment.

### Isthmus.



#### Nothing leaves the site

- Look to reuse all material currently on site.
- Re-purpose creatively to retain energy in this place, reduce transportation costs and carbon impact.

## **General Arrangement Plan.**



0m 20m 40m 100m

ÖARC - Avon Park Redevelopment. Christchurch City Council. 22 December 2022.

Draft for discussion only.

## Isthmus.

Legend.	
01	Avonside Drive entrance and vehicle turnaround.
02	Traditional swing-play area.
03	Elevated walkway to existing bridge
04	Young children play.
05	Family exploration area.
06	Intermediate play
07	Quiet resting platforms with stepping stone access
08	Rest and BBQ area under established oak trees
09	Basketball court and viewing mound
10	Community kaitiaki area building on Whitau School programme.
(11)	Lower terrace with marshland planting and channel cut to allow temporary inundation in high water-level events.
(12)	kick-a-ball lawns
13	Viewing tower aligned to Kerr's Reach cut.
14	Carpark
(15)	Refurbished shared entrance from Kerrs Rd. Vehicle entrance to bowling club + park maintenance.
(16)	Viewing area in planting
17	Existing Avon Park Bowling club
(18)	Exploratory trails through native bush
(19)	Potential temporary carparking
	City to Sea Pathway
	Relocated Exeloo unit

## Site Design Intent. Character Zones.



Precedents.









ÖARC - Avon Park Redevelopment. Christchurch City Council. 22 December 2022.

Draft for discussion only.

## Isthmus.



## **Avon Park Play Elements.**



**Key ideas:** 

Christchurch City Council. 27 January 2023.

Draft for discussion only.

### Isthmus.





**Family Exploration Zone -**Designed for all ages an opportunity for co-design creating a sense of custodianship.





Mounded Play - An open play area on a contoured surface for younger aged children





**Rope Net Climbing Structure** 





Draft for discussion only.

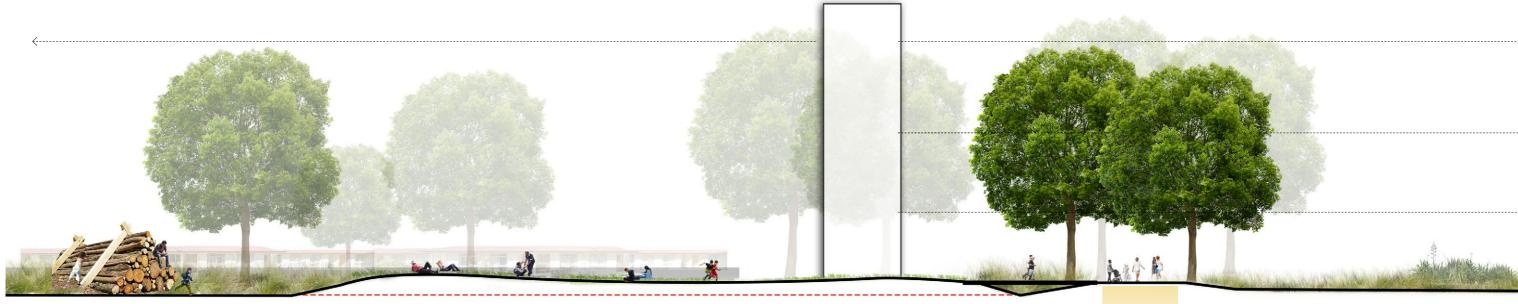
## Isthmus.

Precedents.

# Community and River Zone Section.

#### Location Plan.





Natural engagement space.





Pockets of kai, foraging and rongoā planting

Active Lawn.

Active Lawn space Located away from water habitat. Raised to provide better aspect and generate a cut/fill balance allowing site material to be kept on site.





Native lawn species.

**Potential** 

Viewing

Tower

50% draft for discussion only.

### Isthmus.

### **City to Sea Pathway**

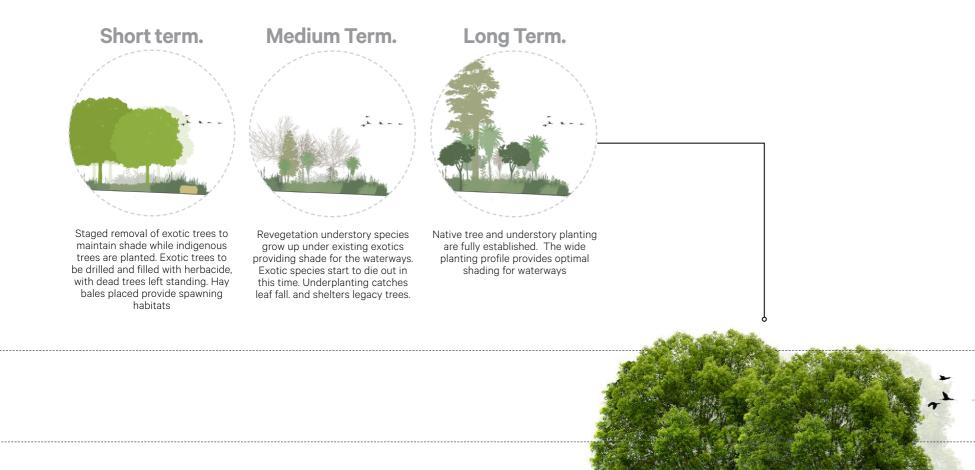
Existing Tree's retained with City to sea Pathway running between. Busy path located away from sensitive habitat and water logged soils.

#### Wet/Dry areas.

Existing levels retained across majority of lower terrace, with full area planted to establish native vegetation cover.



Carex Secta



#### Wet areas.

Water level rise over time encouraged as a natural process. Gradual grading to allow water into the site.



Harakeke

Raupō

#### **Target Marsh Species.**

Trees retained to provide roosting habitat





Marsh Crake



Freshwater Mussel

**ÖARC - Avon Park Redevelopment.** Christchurch City Council. 22 December 2022.

Draft for discussion only.

### Isthmus.



### **Target Aquatic Species.**

Stop bank and road removed. Gradual grading creates a larger variety of habitat for flora and fauna.



Tuna



Īnanga



#### Location Plan.





#### Wet areas.

Entrance bringing water into the site. Graded to sit above water level creating wetter areas without flowing water.



Harakeke

Raupō

Quiet Space.



Simple raised platforms encourage quiet observation.



Stepped access slows movement, connects people with their environment and discourages domestic animals.

Draft for discussion only.

ÖARC - Avon Park Redevelopment. Christchurch City Council. 22 December 2022.

## Isthmus.

#### **City to Sea Pathway**

Stopbank.



Subtle grading combined with regenerating vegetation.