



DISCLAIMER: These data and accompanying reports have been prepared by the Institute of Geological and Nuclear Sciences Limited (GNS Science) exclusively for and under contract to the Canterbury Earthquake Recovery Authority and Christchurch City Council. These data and reports consider the risk associated with geological hazards. As there is always uncertainty inherent within the nature of natural events GNS Science gives no waranties of any kind concerning its assessment and estimates, including accuracy, completeness, timeliness or fitness for purpose and accepts no responsibility for any actions taken based on, or reliance placed on them by any person or organisation other than the Canterbury Earthquake Recovery Authority and Christchurch City Council. GNS Science excludes to the full extent permitted by law any liability to any person or organisation other than the Canterbury Earthquake Recovery Authority and Christchurch City Council for any loss, damage or expense, direct or indirect, and however caused, whether through negligence or otherwise, resulting from any person or organisation's use of, or reliance on this report.

Man Produce

New Zealand Transverse Mercator Geodetic Datum of New Zealand 2000 17/07/2013

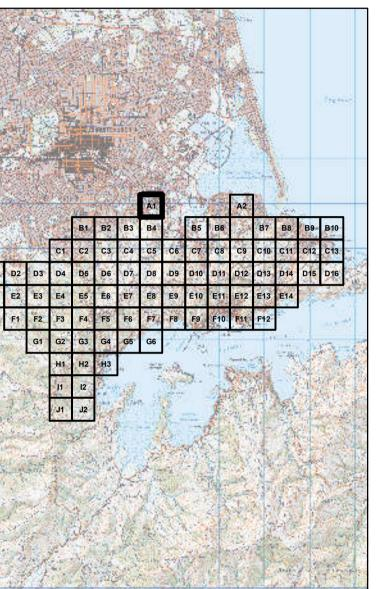


See Map:



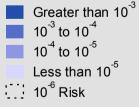
DISCLAIMER: These data and accompanying reports have been prepared by the Institute of Geological and Nuclear Sciences Limited (GNS Science) exclusively for and under contract to the Canterbury Earthquake Recovery Authority and Christchurch City Council. These data and reports consider the risk associated with geological hazards. As there is always uncertainty inherent within the nature of natural events GNS Science gives no warranties of any kind concerning its assessment and estimates, including accuracy, completeness, timeliness or fitness for purpose and accepts no responsibility for any actions taken based on, or reliance placed on them by any person or organisation other than the Canterbury Earthquake Recovery Authority and Christchurch City Council. GNS Science excludes to the full extent permitted by law any liability to any person or organisation other than the Canterbury Earthquake Recovery Authority and Christchurch City Council for any loss, damage or expense, direct or indirect, and however caused, whether through negligence or otherwise, resulting from any person or organisation's use of, or reliance on this report

New Zealand Transverse Mercator Geodetic Datum of New Zealand 2000 17/07/2013



Sourced from NZTopo Database. Crown Copyright Reserved

Annual Risk Yr5



Notes:

These maps should be read in conjunction with supporting technical reports.

Uncoloured areas are those not considered in the risk assessment. It is not implied that in uncoloured areas no risk exists.


File resolution reduced for easier web download.





Maps Produced By





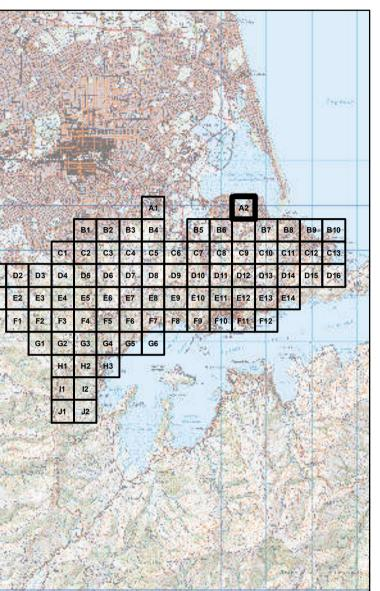
See Map:



DISCLAIMER: These data and accompanying reports have been prepared by the Institute of Geological and Nuclear Sciences Limited (GNS Science) exclusively for and under contract to the Canterbury Earthquake Recovery Authority and Christchurch City Council. These data and reports consider the risk associated with geological hazards. As there is always uncertainty inherent within the nature of natural events GNS Science gives no warranties of any kind concerning its assessment and estimates, including accuracy, completeness, timeliness or fitness for purpose and accepts no responsibility for any actions taken based on, or reliance placed on them by any person or organisation other than the Canterbury Earthquake Recovery Authority and Christchurch City Council. GNS Science excludes to the full extent permitted by law any liability to any person or organisation other than the Canterbury Earthquake Recovery Authority and Christchurch City Council for any loss, damage or expense, direct or indirect, and however caused, whether through negligence or otherwise, resulting from any person or organisation's use of, or reliance on this report



New Zealand Transverse Mercator Geodetic Datum of New Zealand 2000 17/07/2013



Sourced from NZTopo Database. Crown Copyright Reserved

Annual Risk Yr5



Notes:

These maps should be read in conjunction with supporting technical reports.

Uncoloured areas are those not considered in the risk assessment. It is not implied that in uncoloured areas no risk exists.


File resolution reduced for easier web download.






Maps Produced By





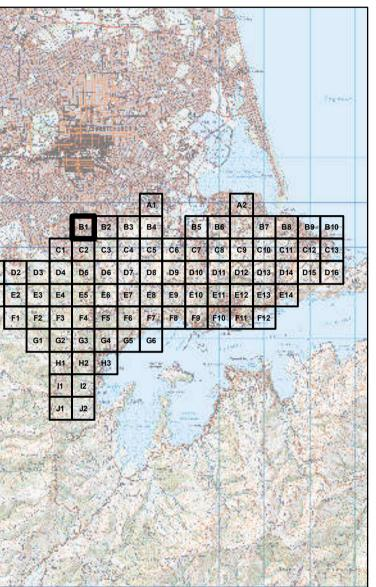
See Map:



DISCLAIMER: These data and accompanying reports have been prepared by the Institute of Geological and Nuclear Sciences Limited (GNS Science) exclusively for and under contract to the Canterbury Earthquake Recovery Authority and Christchurch City Council. These data and reports consider the risk associated with geological hazards. As there is always uncertainty inherent within the nature of natural events GNS Science gives no warranties of any kind concerning its assessment and estimates, including accuracy, completeness, timeliness or fitness for purpose and accepts no responsibility for any actions taken based on, or reliance placed on them by any person or organisation other than the Canterbury Earthquake Recovery Authority and Christchurch City Council. GNS Science excludes to the full extent permitted by law any liability to any person or organisation other than the Canterbury Earthquake Recovery Authority and Christchurch City Council for any loss, damage or expense, direct or indirect, and however caused, whether through negligence or otherwise, resulting from any person or organisation's use of, or reliance on this report



New Zealand Transverse Mercator Geodetic Datum of New Zealand 2000 17/07/2013



Sourced from NZTopo Database. Crown Copyright Reserved

Annual Risk Yr5



Notes:

These maps should be read in conjunction with supporting technical reports.

Uncoloured areas are those not considered in the risk assessment. It is not implied that in uncoloured areas no risk exists.


File resolution reduced for easier web download.



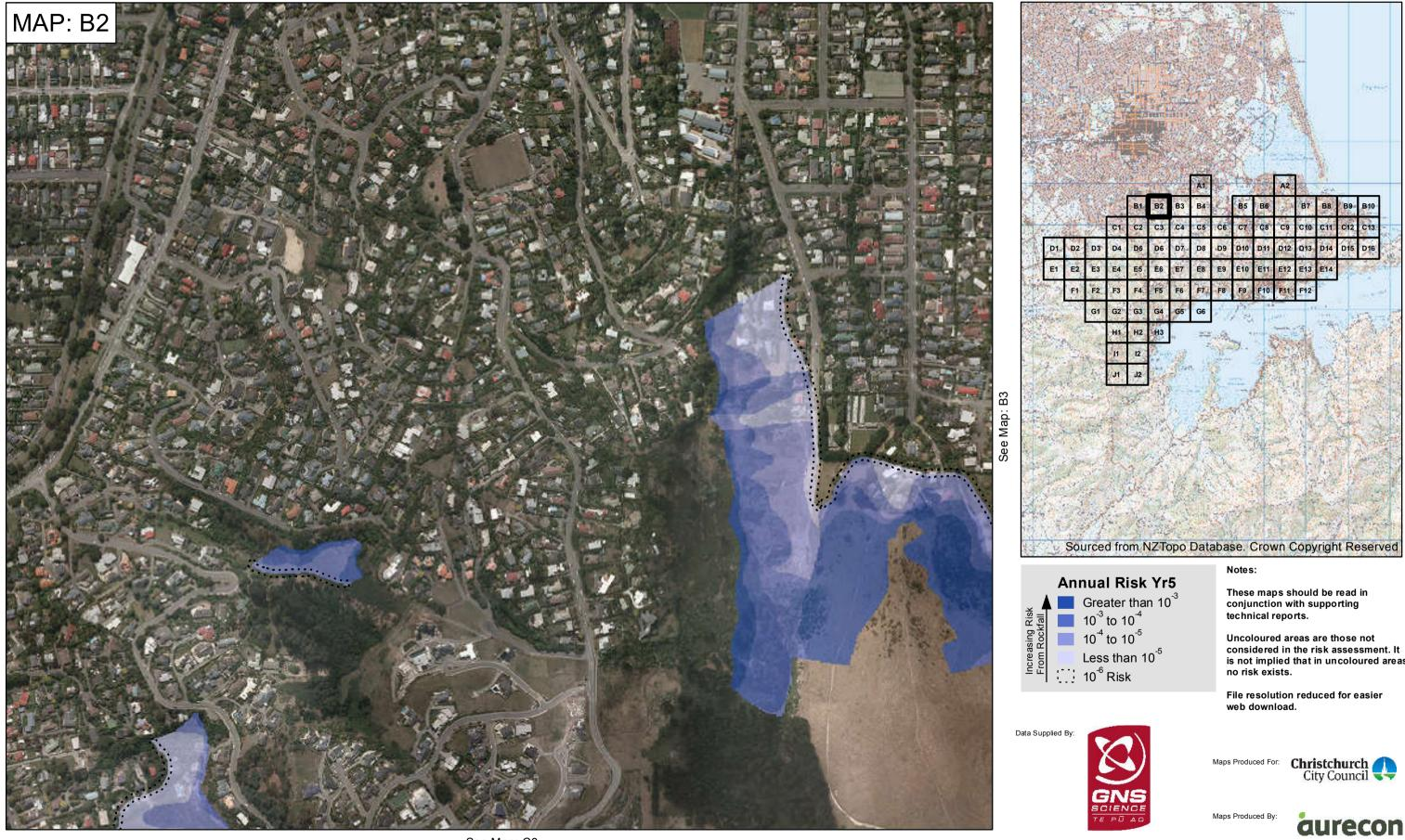


Maps Produced By






See Map:



DISCLAIMER: These data and accompanying reports have been prepared by the Institute of Geological and Nuclear Sciences Limited (GNS Science) exclusively for and under contract to the Canterbury Earthquake Recovery Authority and Christchurch City Council. These data and reports consider the risk associated with geological hazards. As there is always uncertainty inherent within the nature of natural events GNS Science gives no warranties of any kind concerning its assessment and estimates, including accuracy, completeness, timeliness or fitness for purpose and accepts no responsibility for any actions taken based on, or reliance placed on them by any person or organisation other than the Canterbury Earthquake Recovery Authority and Christchurch City Council. GNS Science excludes to the full extent permitted by law any liability to any person or organisation other than the Canterbury Earthquake Recovery Authority and Christchurch City Council for any loss, damage or expense, direct or indirect, and however caused, whether through negligence or otherwise, resulting from any person or organisation's use of, or reliance on this report

New Zealand Transverse Mercator Geodetic Datum of New Zealand 2000 17/07/2013

is not implied that in uncoloured areas

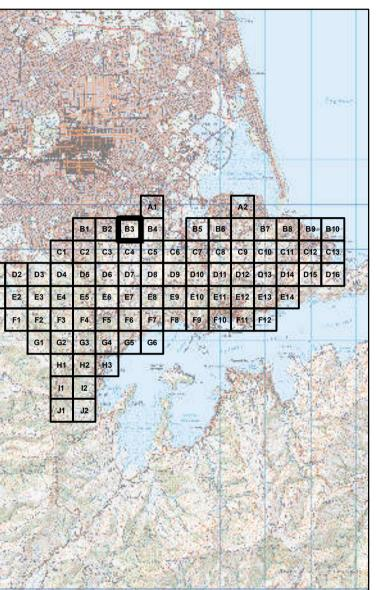


See Map:



DISCLAIMER: These data and accompanying reports have been prepared by the Institute of Geological and Nuclear Sciences Limited (GNS Science) exclusively for and under contract to the Canterbury Earthquake Recovery Authority and Christchurch City Council. These data and reports consider the risk associated with geological hazards. As there is always uncertainty inherent within the nature of natural events GNS Science gives no warranties of any kind concerning its assessment and estimates, including accuracy, completeness, timeliness or fitness for purpose and accepts no responsibility for any actions taken based on, or reliance placed on them by any person or organisation other than the Canterbury Earthquake Recovery Authority and Christchurch City Council. GNS Science excludes to the full extent permitted by law any liability to any person or organisation other than the Canterbury Earthquake Recovery Authority and Christchurch City Council for any loss, damage or expense, direct or indirect, and however caused, whether through negligence or otherwise, resulting from any person or organisation's use of, or reliance on this report.

New Zealand Transverse Mercator Geodetic Datum of New Zealand 2000 17/07/2013



Sourced from NZTopo Database. Crown Copyright Reserved

Annual Risk Yr5



Notes:

These maps should be read in conjunction with supporting technical reports.

Uncoloured areas are those not considered in the risk assessment. It is not implied that in uncoloured areas no risk exists.


File resolution reduced for easier web download.





Maps Produced By:



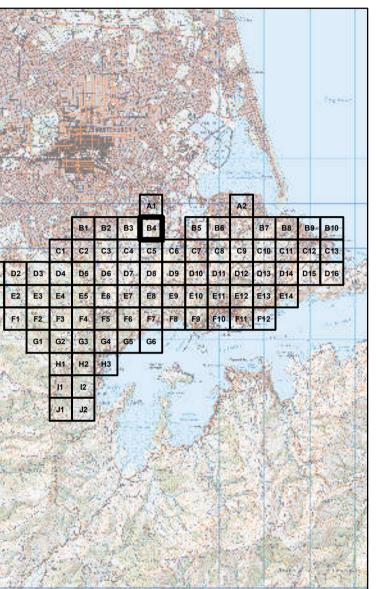


See Map: A1



DISCLAIMER: These data and accompanying reports have been prepared by the Institute of Geological and Nuclear Sciences Limited (GNS Science) exclusively for and under contract to the Canterbury Earthquake Recovery Authority and Christchurch City Council. These data and reports consider the risk associated with geological hazards. As there is always uncertainty inherent within the nature of natural events GNS Science gives no warranties of any kind concerning its assessment and estimates, including accuracy, completeness, timeliness or fitness for purpose and accepts no responsibility for any actions taken based on, or reliance placed on them by any person or organisation other than the Canterbury Earthquake Recovery Authority and Christchurch City Council. GNS Science excludes to the full extent permitted by law any liability to any person or organisation other than the Canterbury Earthquake Recovery Authority and Christchurch City Council for any loss, damage or expense, direct or indirect, and however caused, whether through negligence or otherwise, resulting from any person or organisation's use of, or reliance on this report.

New Zealand Transverse Mercator Geodetic Datum of New Zealand 2000 17/07/2013



Sourced from NZTopo Database. Crown Copyright Reserved

Annual Risk Yr5



Notes:

These maps should be read in conjunction with supporting technical reports.

Uncoloured areas are those not considered in the risk assessment. It is not implied that in uncoloured areas no risk exists.


File resolution reduced for easier web download.





Maps Produced By:





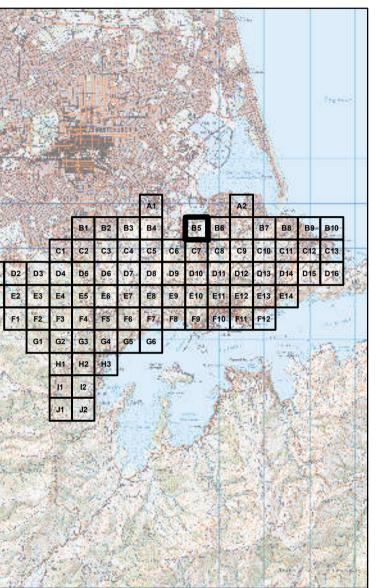
See Map:



DISCLAIMER: These data and accompanying reports have been prepared by the Institute of Geological and Nuclear Sciences Limited (GNS Science) exclusively for and under contract to the Canterbury Earthquake Recovery Authority and Christchurch City Council. These data and reports consider the risk associated with geological hazards. As there is always uncertainty inherent within the nature of natural events GNS Science gives no warranties of any kind concerning its assessment and estimates, including accuracy, completeness, timeliness or fitness for purpose and accepts no responsibility for any actions taken based on, or reliance placed on them by any person or organisation other than the Canterbury Earthquake Recovery Authority and Christchurch City Council. GNS Science excludes to the full extent permitted by law any liability to any person or organisation other than the Canterbury Earthquake Recovery Authority and Christchurch City Council for any loss, damage or expense, direct or indirect, and however caused, whether through negligence or otherwise, resulting from any person or organisation's use of, or reliance on this report



New Zealand Transverse Mercator Geodetic Datum of New Zealand 2000 17/07/2013



Sourced from NZTopo Database. Crown Copyright Reserved

Annual Risk Yr5



Notes:

These maps should be read in conjunction with supporting technical reports.

Uncoloured areas are those not considered in the risk assessment. It is not implied that in uncoloured areas no risk exists.

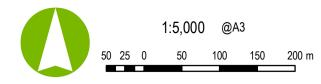
File resolution reduced for easier web download.



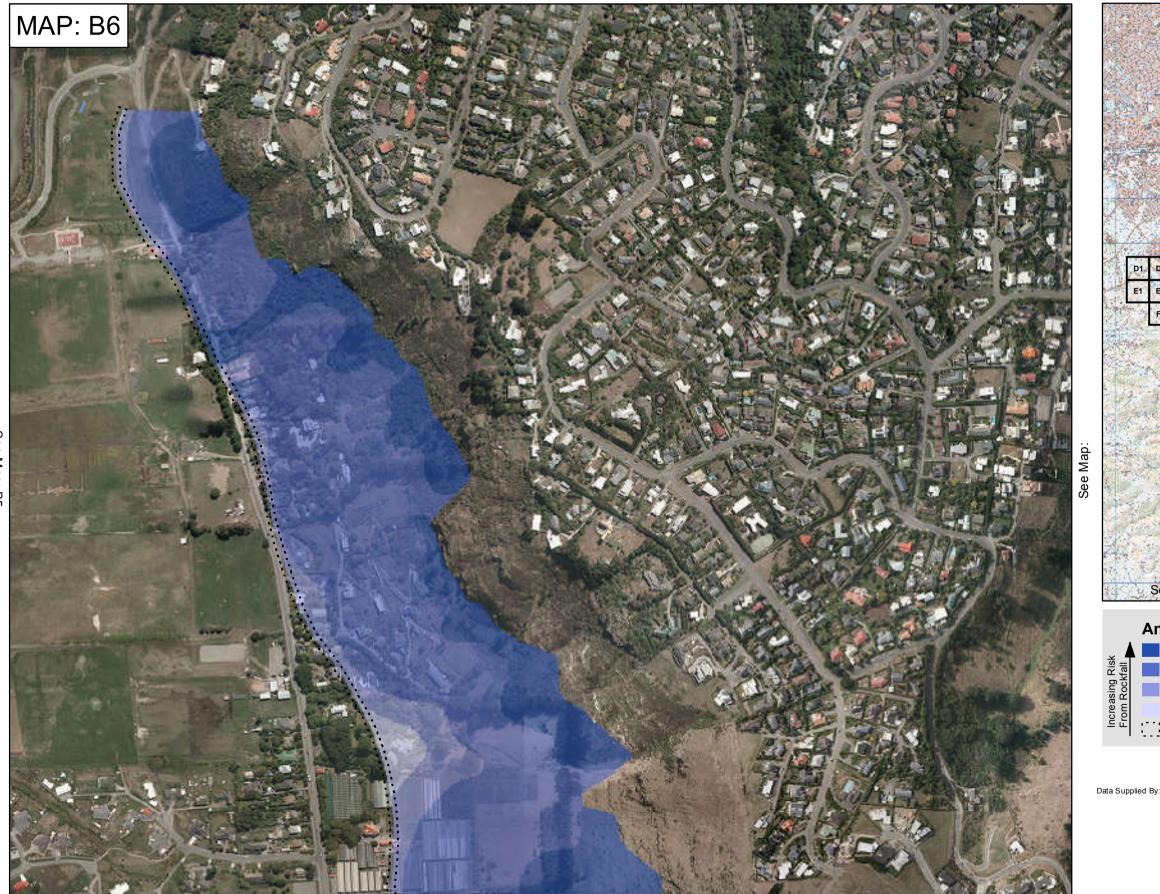


Maps Produced By





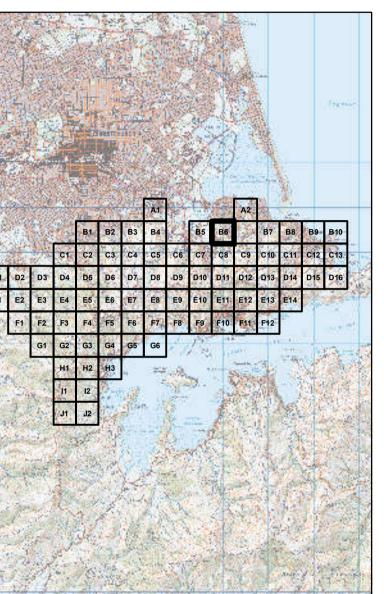
See Map:



DISCLAIMER: These data and accompanying reports have been prepared by the Institute of Geological and Nuclear Sciences Limited (GNS Science) exclusively for and under contract to the Canterbury Earthquake Recovery Authority and Christchurch City Council. These data and reports consider the risk associated with geological hazards. As there is always uncertainty inherent within the nature of natural events GNS Science gives no warranties of any kind concerning its assessment and estimates, including accuracy, completeness, timeliness or fitness for purpose and accepts no responsibility for any actions taken based on, or reliance placed on them by any person or organisation other than the Canterbury Earthquake Recovery Authority and Christchurch City Council. GNS Science excludes to the full extent permitted by law any liability to any person or organisation other than the Canterbury Earthquake Recovery Authority and Christchurch City Council for any loss, damage or expense, direct or indirect, and however caused, whether through negligence or otherwise, resulting from any person or organisation's use of, or reliance on this report



New Zealand Transverse Mercator Geodetic Datum of New Zealand 2000 17/07/2013



Sourced from NZTopo Database. Crown Copyright Reserved

Annual Risk Yr5



Notes:

These maps should be read in conjunction with supporting technical reports.

Uncoloured areas are those not considered in the risk assessment. It is not implied that in uncoloured areas no risk exists.


File resolution reduced for easier web download.



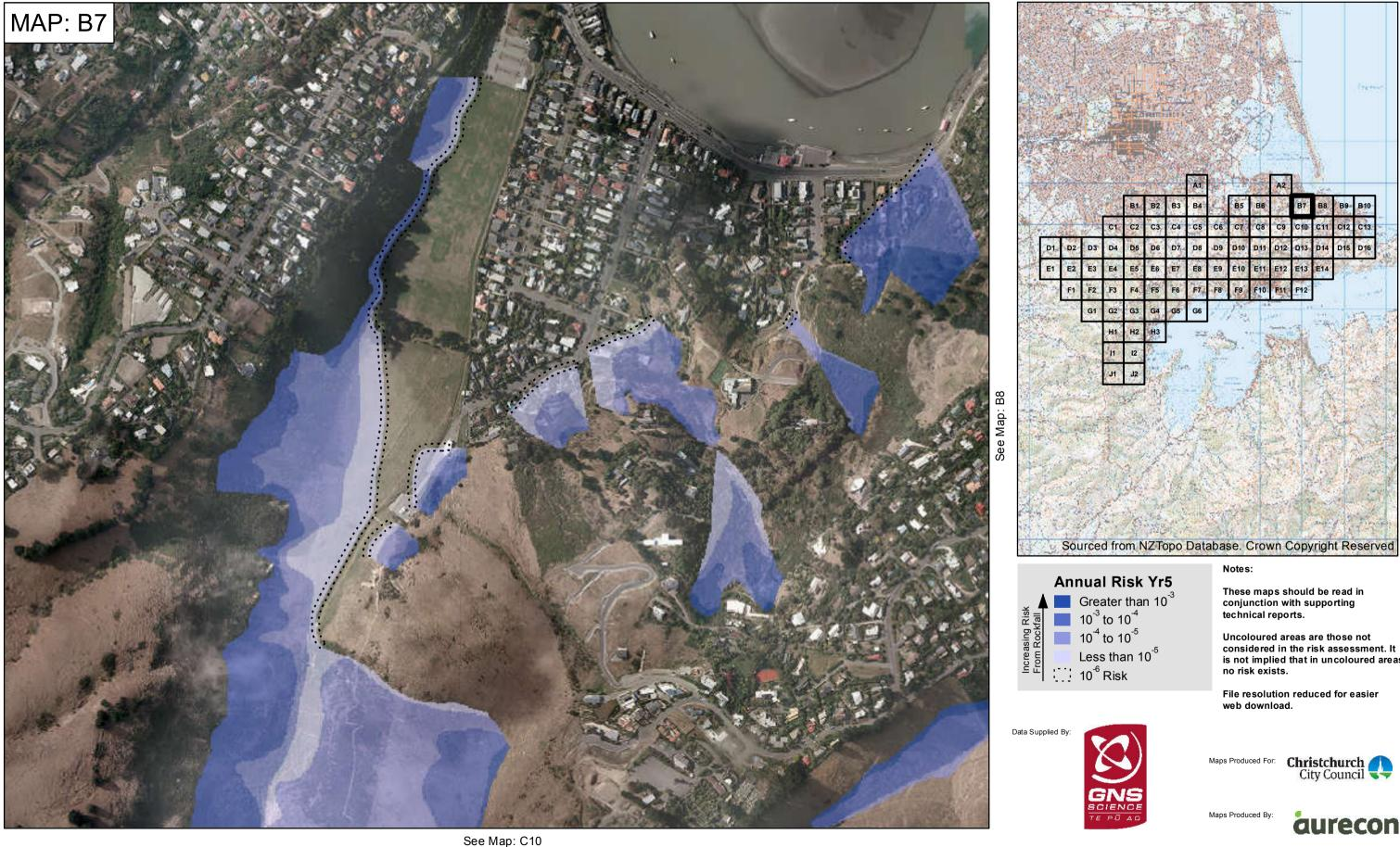


Maps Produced By





See Map:




DISCLAIMER: These data and accompanying reports have been prepared by the Institute of Geological and Nuclear Sciences Limited (GNS Science) exclusively for and under contract to the Canterbury Earthquake Recovery Authority and Christchurch City Council. These data and reports consider the risk associated with geological hazards. As there is always uncertainty inherent within the nature of natural events GNS Science gives no warranties of any kind concerning its assessment and estimates, including accuracy, completeness, timeliness or fitness for purpose and accepts no responsibility for any actions taken based on, or reliance placed on them by any person or organisation other than the Canterbury Earthquake Recovery Authority and Christchurch City Council. GNS Science excludes to the full extent permitted by law any liability to any person or organisation other than the Canterbury Earthquake Recovery Authority and Christchurch City Council for any loss, damage or expense, direct or indirect, and however caused, whether through negligence or otherwise, resulting from any person or organisation's use of, or reliance on this report

See Map



New Zealand Transverse Mercator Geodetic Datum of New Zealand 2000 17/07/2013

is not implied that in uncoloured areas



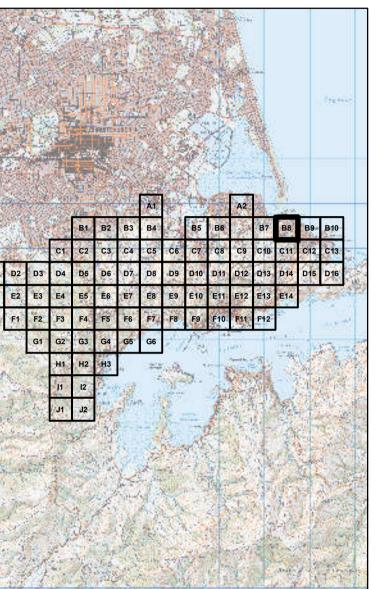
See Map:



DISCLAIMER: These data and accompanying reports have been prepared by the Institute of Geological and Nuclear Sciences Limited (GNS Science) exclusively for and under contract to the Canterbury Earthquake Recovery Authority and Christchurch City Council. These data and reports consider the risk associated with geological hazards. As there is always uncertainty inherent within the nature of natural events GNS Science gives no warranties of any kind concerning its assessment and estimates, including accuracy, completeness, timeliness or fitness for purpose and accepts no responsibility for any actions taken based on, or reliance placed on them by any person or organisation other than the Canterbury Earthquake Recovery Authority and Christchurch City Council. GNS Science excludes to the full extent permitted by law any liability to any person or organisation other than the Canterbury Earthquake Recovery Authority and Christchurch City Council for any loss, damage or expense, direct or indirect, and however caused, whether through negligence or otherwise, resulting from any person or organisation's use of, or reliance on this report



New Zealand Transverse Mercator Geodetic Datum of New Zealand 2000 17/07/2013



Sourced from NZTopo Database. Crown Copyright Reserved

Annual Risk Yr5



Notes:

These maps should be read in conjunction with supporting technical reports.

Uncoloured areas are those not considered in the risk assessment. It is not implied that in uncoloured areas no risk exists.

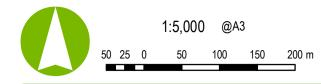
File resolution reduced for easier web download.





Maps Produced By





See Map:



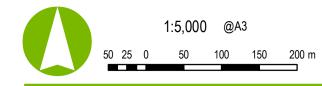
See Map: C12

DISCLAIMER: These data and accompanying reports have been prepared by the Institute of Geological and Nuclear Sciences Limited (GNS Science) exclusively for and under contract to the Canterbury Earthquake Recovery Authority and Christchurch City Council. These data and reports consider the risk associated with geological hazards. As there is always uncertainty inherent within the nature of natural events GNS Science gives no warranties of any kind concerning its assessment and estimates, including accuracy, completeness, timeliness or fitness for purpose and accepts no responsibility for any actions taken based on, or reliance placed on them by any person or organisation other than the Canterbury Earthquake Recovery Authority and Christchurch City Council. GNS Science excludes to the full extent permitted by law any liability to any person or organisation other than the Canterbury Earthquake Recovery Authority and Christchurch City Council for any loss, damage or expense, direct or indirect, and however caused, whether through negligence or otherwise, resulting from any person or organisation's use of, or reliance on this report

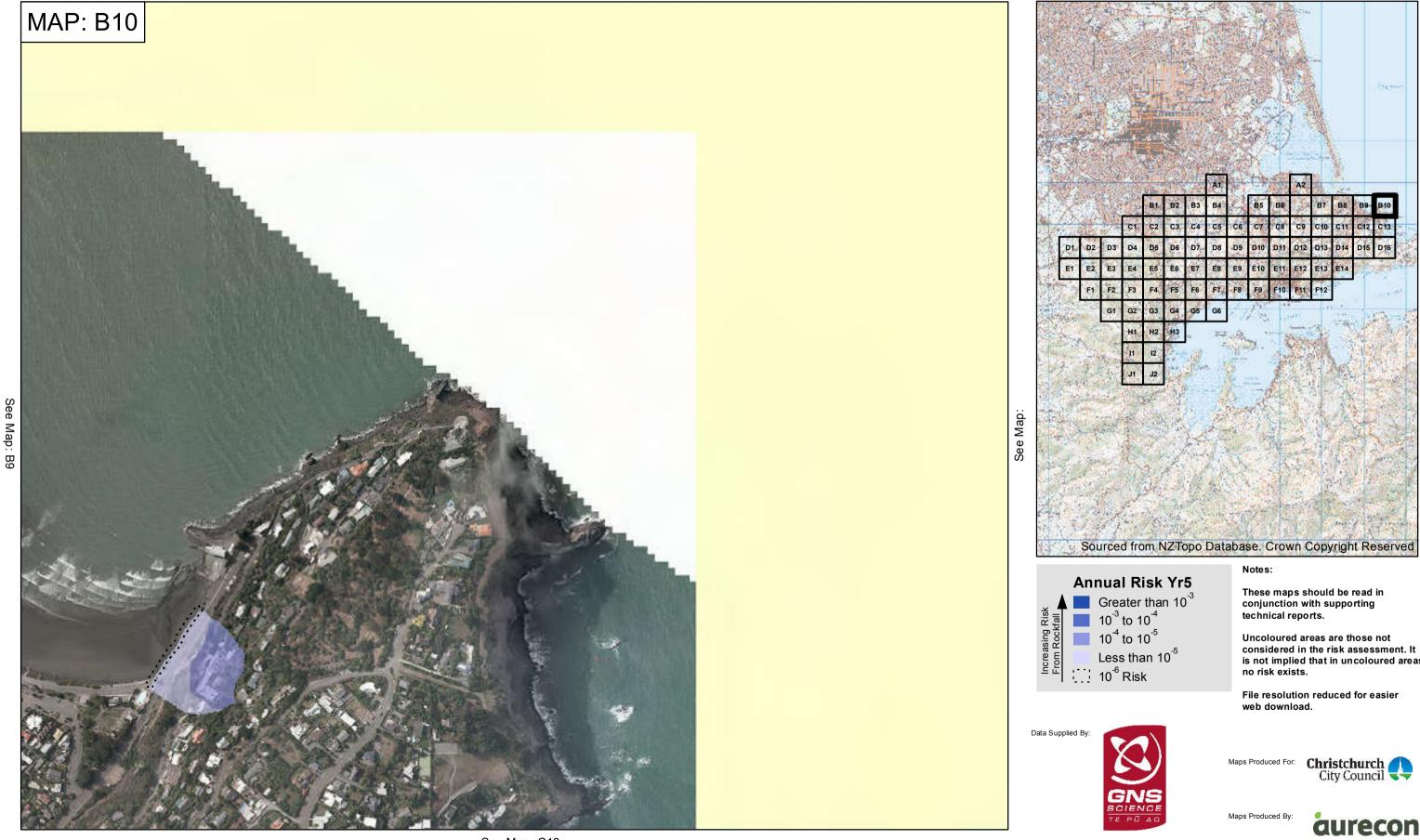


New Zealand Transverse Mercator Geodetic Datum of New Zealand 2000 17/07/2013

is not implied that in uncoloured areas



See Map:




See Map: C13

DISCLAIMER: These data and accompanying reports have been prepared by the Institute of Geological and Nuclear Sciences Limited (GNS Science) exclusively for and under contract to the Canterbury Earthquake Recovery Authority and Christchurch City Council. These data and reports consider the risk associated with geological hazards. As there is always uncertainty inherent within the nature of natural events GNS Science gives no warranties of any kind concerning its assessment and estimates, including accuracy, completeness, timeliness or fitness for purpose and accepts no responsibility for any actions taken based on, or reliance placed on them by any person or organisation other than the Canterbury Earthquake Recovery Authority and Christchurch City Council. GNS Science excludes to the full extent permitted by law any liability to any person or organisation other than the Canterbury Earthquake Recovery Authority and Christchurch City Council for any loss, damage or expense, direct or indirect, and however caused, whether through negligence or otherwise, resulting from any person or organisation's use of, or reliance on this report.

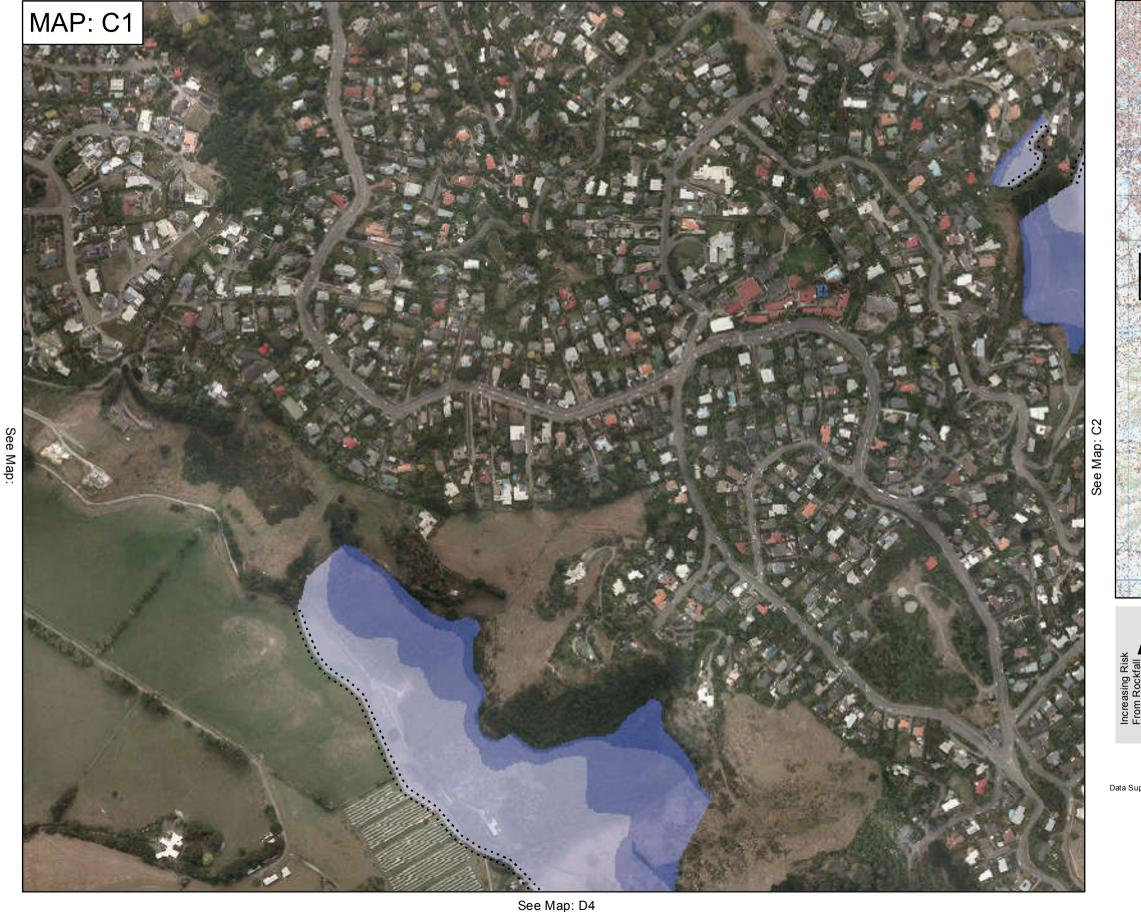


New Zealand Transverse Mercator Geodetic Datum of New Zealand 2000 17/07/2013

is not implied that in uncoloured areas



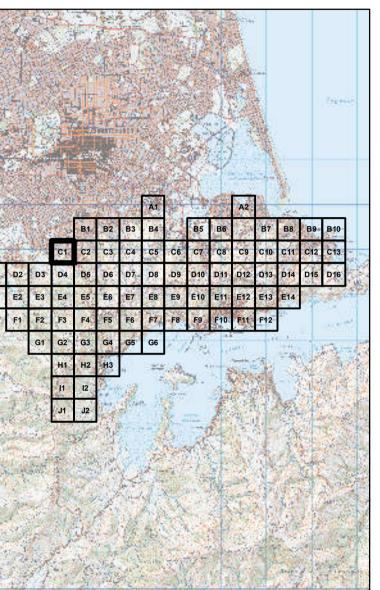
See Map:



DISCLAIMER: These data and accompanying reports have been prepared by the Institute of Geological and Nuclear Sciences Limited (GNS Science) exclusively for and under contract to the Canterbury Earthquake Recovery Authority and Christchurch City Council. These data and reports consider the risk associated with geological hazards. As there is always uncertainty inherent within the nature of natural events GNS Science gives no warranties of any kind concerning its assessment and estimates, including accuracy, completeness, timeliness or fitness for purpose and accepts no responsibility for any actions taken based on, or reliance placed on them by any person or organisation other than the Canterbury Earthquake Recovery Authority and Christchurch City Council. GNS Science excludes to the full extent permitted by law any liability to any person or organisation other than the Canterbury Earthquake Recovery Authority and Christchurch City Council for any loss, damage or expense, direct or indirect, and however caused, whether through negligence or otherwise, resulting from any person or organisation's use of, or reliance on this report

Data Supplied By:

New Zealand Transverse Mercator Geodetic Datum of New Zealand 2000 17/07/2013



Sourced from NZTopo Database. Crown Copyright Reserved

Annual Risk Yr5



Notes:

These maps should be read in conjunction with supporting technical reports.

Uncoloured areas are those not considered in the risk assessment. It is not implied that in uncoloured areas no risk exists.


File resolution reduced for easier web download.





Maps Produced By





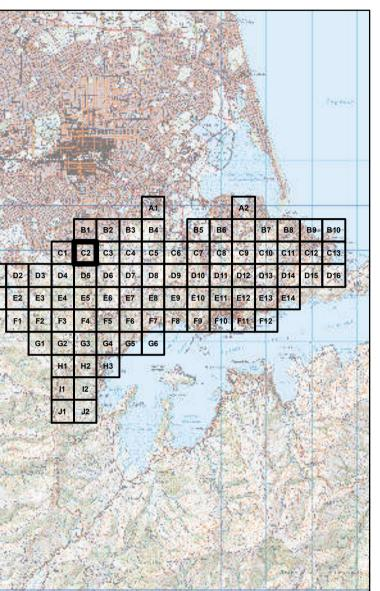
See Map: B1



DISCLAIMER: These data and accompanying reports have been prepared by the Institute of Geological and Nuclear Sciences Limited (GNS Science) exclusively for and under contract to the Canterbury Earthquake Recovery Authority and Christchurch City Council. These data and reports consider the risk associated with geological hazards. As there is always uncertainty inherent within the nature of natural events GNS Science gives no warranties of any kind concerning its assessment and estimates, including accuracy, completeness, timeliness or fitness for purpose and accepts no responsibility for any actions taken based on, or reliance placed on them by any person or organisation other than the Canterbury Earthquake Recovery Authority and Christchurch City Council. GNS Science excludes to the full extent permitted by law any liability to any person or organisation other than the Canterbury Earthquake Recovery Authority and Christchurch City Council for any loss, damage or expense, direct or indirect, and however caused, whether through negligence or otherwise, resulting from any person or organisation's use of, or reliance on this report



New Zealand Transverse Mercator Geodetic Datum of New Zealand 2000 17/07/2013



Sourced from NZTopo Database. Crown Copyright Reserved

Annual Risk Yr5



Notes:

These maps should be read in conjunction with supporting technical reports.

Uncoloured areas are those not considered in the risk assessment. It is not implied that in uncoloured areas no risk exists.


File resolution reduced for easier web download.





Maps Produced By





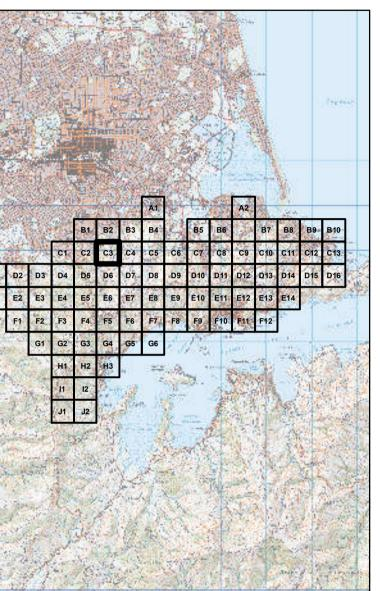
See Map: B2



DISCLAIMER: These data and accompanying reports have been prepared by the Institute of Geological and Nuclear Sciences Limited (GNS Science) exclusively for and under contract to the Canterbury Earthquake Recovery Authority and Christchurch City Council. These data and reports consider the risk associated with geological hazards. As there is always uncertainty inherent within the nature of natural events GNS Science gives no warranties of any kind concerning its assessment and estimates, including accuracy, completeness, timeliness or fitness for purpose and accepts no responsibility for any actions taken based on, or reliance placed on them by any person or organisation other than the Canterbury Earthquake Recovery Authority and Christchurch City Council. GNS Science excludes to the full extent permitted by law any liability to any person or organisation other than the Canterbury Earthquake Recovery Authority and Christchurch City Council for any loss, damage or expense, direct or indirect, and however caused, whether through negligence or otherwise, resulting from any person or organisation's use of, or reliance on this report.



New Zealand Transverse Mercator Geodetic Datum of New Zealand 2000 17/07/2013



Sourced from NZTopo Database. Crown Copyright Reserved

Annual Risk Yr5



Notes:

These maps should be read in conjunction with supporting technical reports.

Uncoloured areas are those not considered in the risk assessment. It is not implied that in uncoloured areas no risk exists.


File resolution reduced for easier web download.



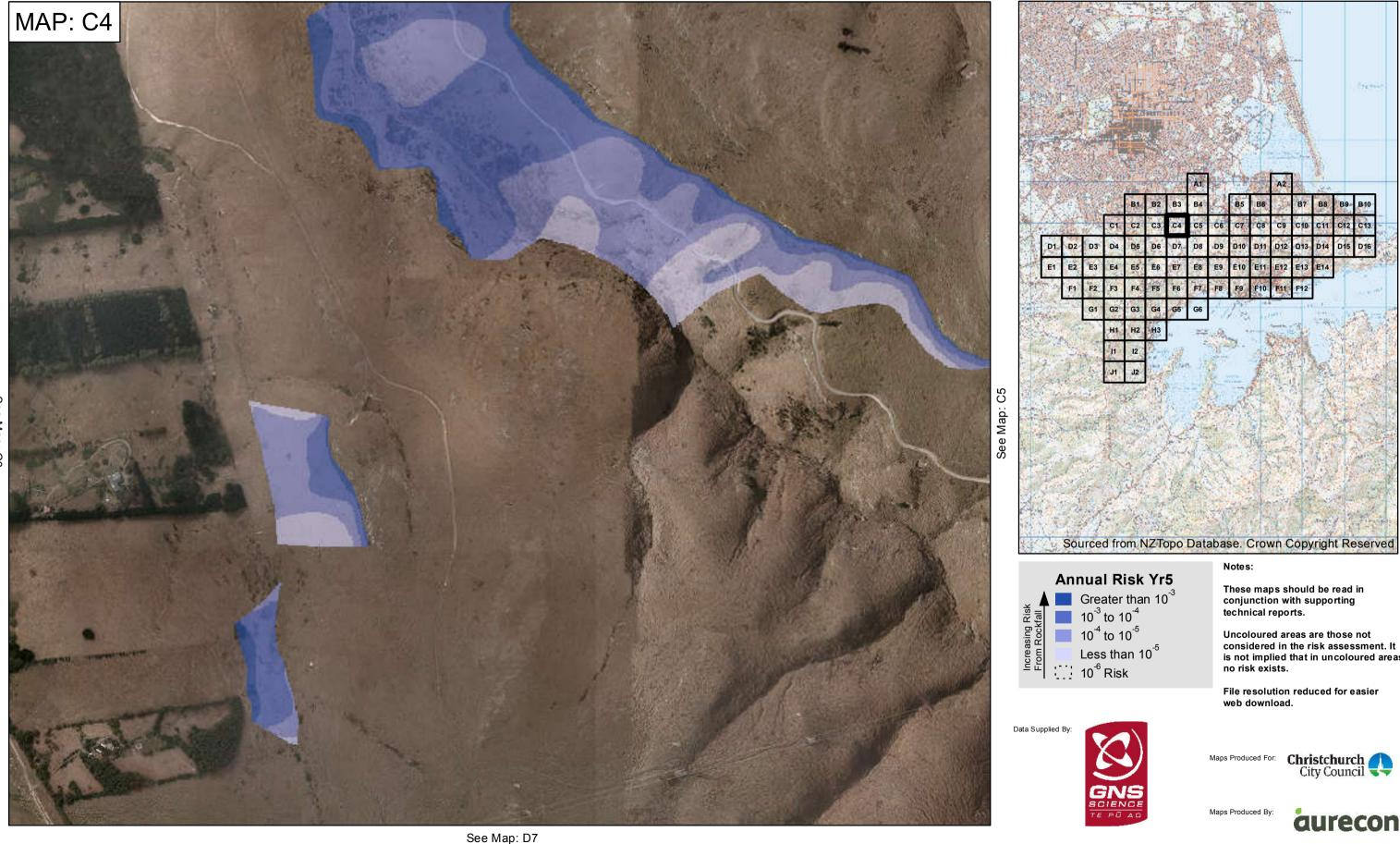


Maps Produced By





See Map: B3




See Map: C3



New Zealand Transverse Mercator Geodetic Datum of New Zealand 2000 17/07/2013

is not implied that in uncoloured areas



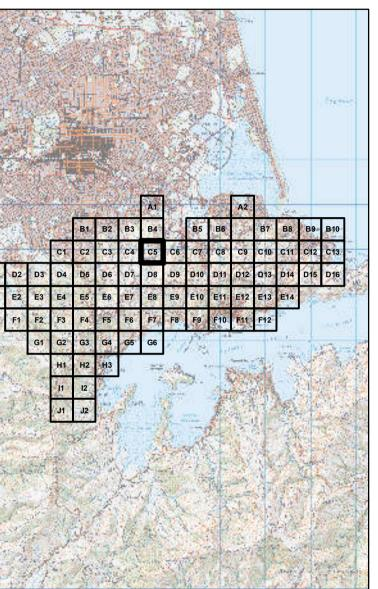
See Map: B4



DISCLAIMER: These data and accompanying reports have been prepared by the Institute of Geological and Nuclear Sciences Limited (GNS Science) exclusively for and under contract to the Canterbury Earthquake Recovery Authority and Christchurch City Council. These data and reports consider the risk associated with geological hazards. As there is always uncertainty inherent within the nature of natural events GNS Science gives no warranties of any kind concerning its assessment and estimates, including accuracy, completeness, timeliness or fitness for purpose and accepts no responsibility for any actions taken based on, or reliance placed on them by any person or organisation other than the Canterbury Earthquake Recovery Authority and Christchurch City Council. GNS Science excludes to the full extent permitted by law any liability to any person or organisation other than the Canterbury Earthquake Recovery Authority and Christchurch City Council for any loss, damage or expense, direct or indirect, and however caused, whether through negligence or otherwise, resulting from any person or organisation's use of, or reliance on this report.



New Zealand Transverse Mercator Geodetic Datum of New Zealand 2000 17/07/2013



Sourced from NZTopo Database. Crown Copyright Reserved

Annual Risk Yr5



Notes:

These maps should be read in conjunction with supporting technical reports.

Uncoloured areas are those not considered in the risk assessment. It is not implied that in uncoloured areas no risk exists.


File resolution reduced for easier web download.



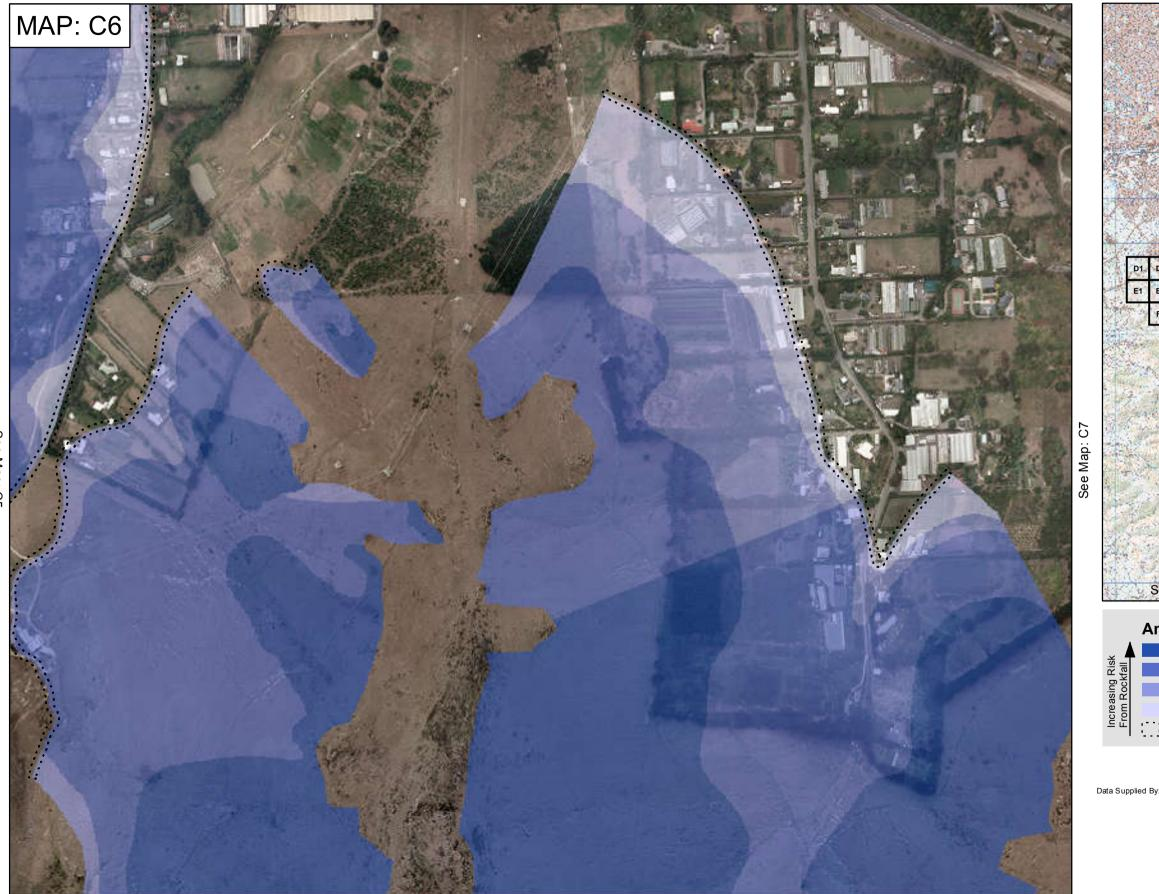


Maps Produced By





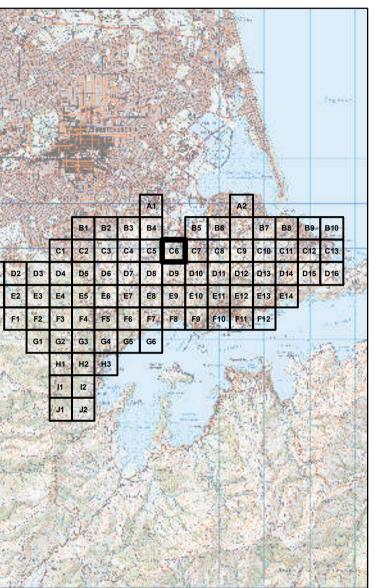
See Map:



DISCLAIMER: These data and accompanying reports have been prepared by the Institute of Geological and Nuclear Sciences Limited (GNS Science) exclusively for and under contract to the Canterbury Earthquake Recovery Authority and Christchurch City Council. These data and reports consider the risk associated with geological hazards. As there is always uncertainty inherent within the nature of natural events GNS Science gives no warranties of any kind concerning its assessment and estimates, including accuracy, completeness, timeliness or fitness for purpose and accepts no responsibility for any actions taken based on, or reliance placed on them by any person or organisation other than the Canterbury Earthquake Recovery Authority and Christchurch City Council. GNS Science excludes to the full extent permitted by law any liability to any person or organisation other than the Canterbury Earthquake Recovery Authority and Christchurch City Council for any loss, damage or expense, direct or indirect, and however caused, whether through negligence or otherwise, resulting from any person or organisation's use of, or reliance on this report.



New Zealand Transverse Mercator Geodetic Datum of New Zealand 2000 17/07/2013



Sourced from NZTopo Database. Crown Copyright Reserved

Annual Risk Yr5



Notes:

These maps should be read in conjunction with supporting technical reports.

Uncoloured areas are those not considered in the risk assessment. It is not implied that in uncoloured areas no risk exists.


File resolution reduced for easier web download.



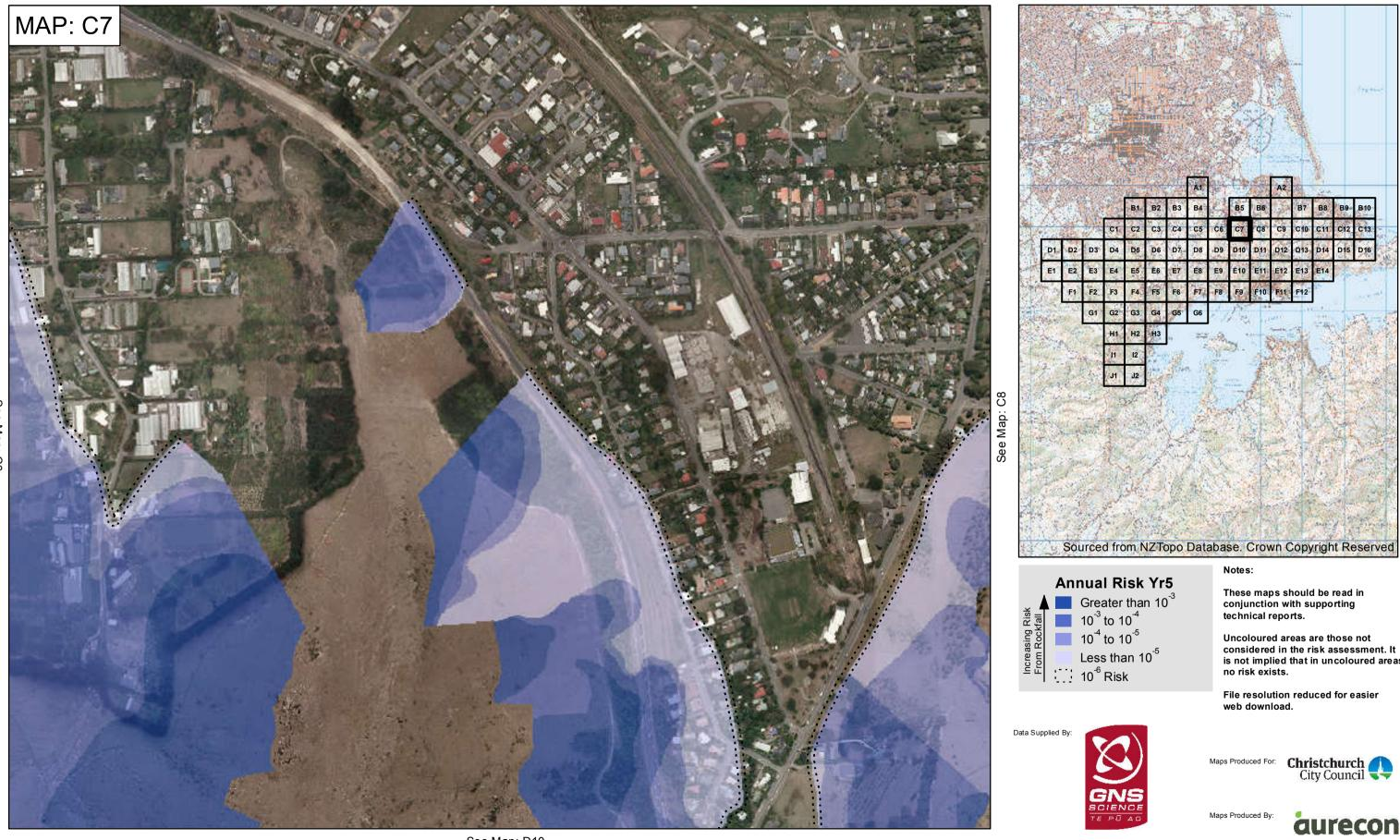


Maps Produced By





See Map: B5




DISCLAIMER: These data and accompanying reports have been prepared by the Institute of Geological and Nuclear Sciences Limited (GNS Science) exclusively for and under contract to the Canterbury Earthquake Recovery Authority and Christchurch City Council. These data and reports consider the risk associated with geological hazards. As there is always uncertainty inherent within the nature of natural events GNS Science gives no warranties of any kind concerning its assessment and estimates, including accuracy, completeness, timeliness or fitness for purpose and accepts no responsibility for any actions taken based on, or reliance placed on them by any person or organisation other than the Canterbury Earthquake Recovery Authority and Christchurch City Council. GNS Science excludes to the full extent permitted by law any liability to any person or organisation other than the Canterbury Earthquake Recovery Authority and Christchurch City Council for any loss, damage or expense, direct or indirect, and however caused, whether through negligence or otherwise, resulting from any person or organisation's use of, or reliance on this report.

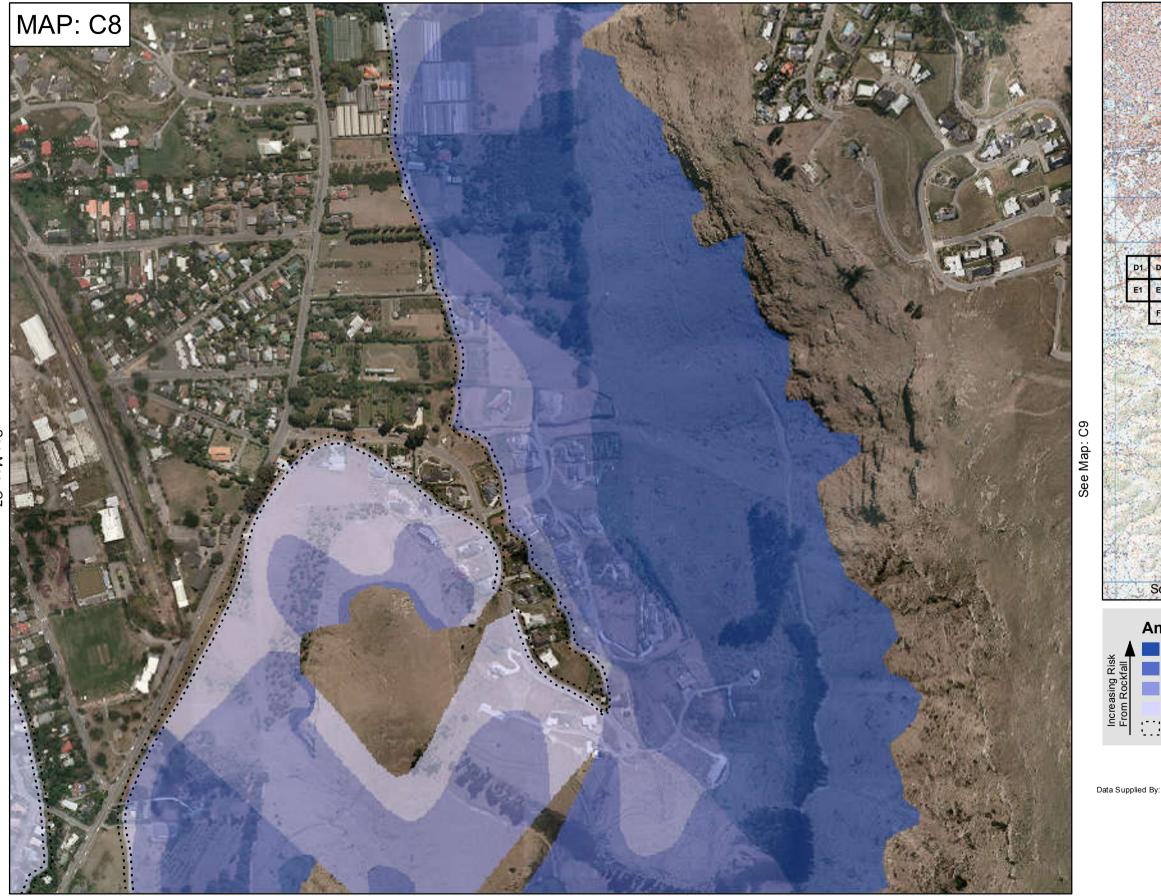


New Zealand Transverse Mercator Geodetic Datum of New Zealand 2000 17/07/2013

is not implied that in uncoloured areas



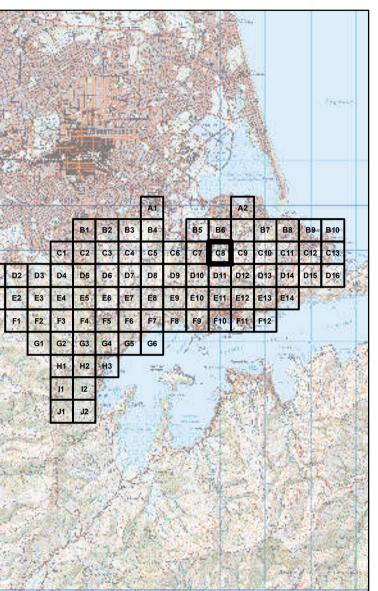
See Map: B6



DISCLAIMER: These data and accompanying reports have been prepared by the Institute of Geological and Nuclear Sciences Limited (GNS Science) exclusively for and under contract to the Canterbury Earthquake Recovery Authority and Christchurch City Council. These data and reports consider the risk associated with geological hazards. As there is always uncertainty inherent within the nature of natural events GNS Science gives no warranties of any kind concerning its assessment and estimates, including accuracy, completeness, timeliness or fitness for purpose and accepts no responsibility for any actions taken based on, or reliance placed on them by any person or organisation other than the Canterbury Earthquake Recovery Authority and Christchurch City Council. GNS Science excludes to the full extent permitted by law any liability to any person or organisation other than the Canterbury Earthquake Recovery Authority and Christchurch City Council for any loss, damage or expense, direct or indirect, and however caused, whether through negligence or otherwise, resulting from any person or organisation's use of, or reliance on this report.



New Zealand Transverse Mercator Geodetic Datum of New Zealand 2000 17/07/2013



Sourced from NZTopo Database. Crown Copyright Reserved

Annual Risk Yr5



Notes:

These maps should be read in conjunction with supporting technical reports.

Uncoloured areas are those not considered in the risk assessment. It is not implied that in uncoloured areas no risk exists.


File resolution reduced for easier web download.





Maps Produced By





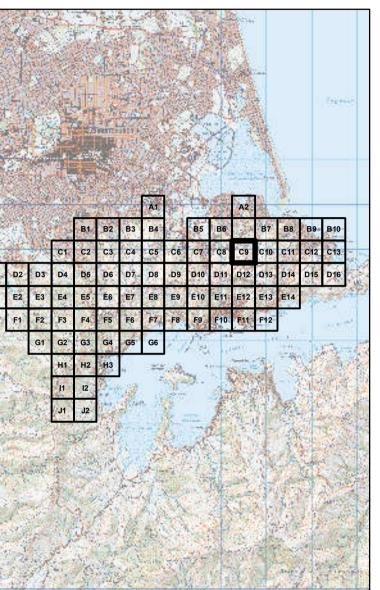
See Map:



DISCLAIMER: These data and accompanying reports have been prepared by the Institute of Geological and Nuclear Sciences Limited (GNS Science) exclusively for and under contract to the Canterbury Earthquake Recovery Authority and Christchurch City Council. These data and reports consider the risk associated with geological hazards. As there is always uncertainty inherent within the nature of natural events GNS Science gives no warranties of any kind concerning its assessment and estimates, including accuracy, completeness, timeliness or fitness for purpose and accepts no responsibility for any actions taken based on, or reliance placed on them by any person or organisation other than the Canterbury Earthquake Recovery Authority and Christchurch City Council. GNS Science excludes to the full extent permitted by law any liability to any person or organisation other than the Canterbury Earthquake Recovery Authority and Christchurch City Council for any loss, damage or expense, direct or indirect, and however caused, whether through negligence or otherwise, resulting from any person or organisation's use of, or reliance on this report.



New Zealand Transverse Mercator Geodetic Datum of New Zealand 2000 17/07/2013



Sourced from NZTopo Database. Crown Copyright Reserved

Annual Risk Yr5



Notes:

These maps should be read in conjunction with supporting technical reports.

Uncoloured areas are those not considered in the risk assessment. It is not implied that in uncoloured areas no risk exists.


File resolution reduced for easier web download.





Maps Produced By





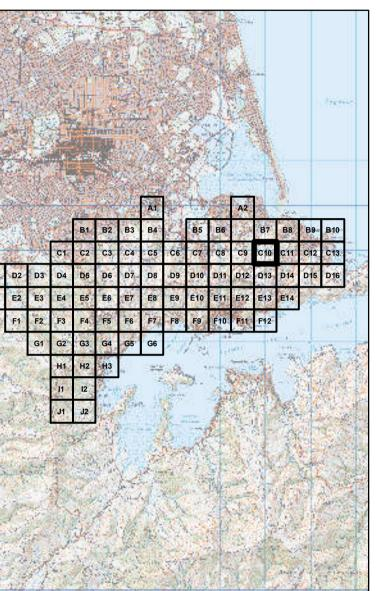
See Map: B7



DISCLAIMER: These data and accompanying reports have been prepared by the Institute of Geological and Nuclear Sciences Limited (GNS Science) exclusively for and under contract to the Canterbury Earthquake Recovery Authority and Christchurch City Council. These data and reports consider the risk associated with geological hazards. As there is always uncertainty inherent within the nature of natural events GNS Science gives no warranties of any kind concerning its assessment and estimates, including accuracy, completeness, timeliness or fitness for purpose and accepts no responsibility for any actions taken based on, or reliance placed on them by any person or organisation other than the Canterbury Earthquake Recovery Authority and Christchurch City Council. GNS Science excludes to the full extent permitted by law any liability to any person or organisation other than the Canterbury Earthquake Recovery Authority and Christchurch City Council for any loss, damage or expense, direct or indirect, and however caused, whether through negligence or otherwise, resulting from any person or organisation's use of, or reliance on this report.



New Zealand Transverse Mercator Geodetic Datum of New Zealand 2000 17/07/2013



Sourced from NZTopo Database. Crown Copyright Reserved

Annual Risk Yr5



Notes:

These maps should be read in conjunction with supporting technical reports.

Uncoloured areas are those not considered in the risk assessment. It is not implied that in uncoloured areas no risk exists.


File resolution reduced for easier web download.





Maps Produced By





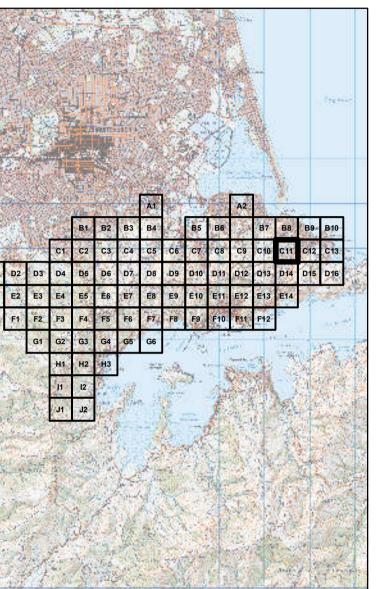
See Map: B8



DISCLAIMER: These data and accompanying reports have been prepared by the Institute of Geological and Nuclear Sciences Limited (GNS Science) exclusively for and under contract to the Canterbury Earthquake Recovery Authority and Christchurch City Council. These data and reports consider the risk associated with geological hazards. As there is always uncertainty inherent within the nature of natural events GNS Science gives no warranties of any kind concerning its assessment and estimates, including accuracy, completeness, timeliness or fitness for purpose and accepts no responsibility for any actions taken based on, or reliance placed on them by any person or organisation other than the Canterbury Earthquake Recovery Authority and Christchurch City Council. GNS Science excludes to the full extent permitted by law any liability to any person or organisation other than the Canterbury Earthquake Recovery Authority and Christchurch City Council for any loss, damage or expense, direct or indirect, and however caused, whether through negligence or otherwise, resulting from any person or organisation's use of, or reliance on this report.



New Zealand Transverse Mercator Geodetic Datum of New Zealand 2000 17/07/2013



Sourced from NZTopo Database. Crown Copyright Reserved

Annual Risk Yr5



Notes:

These maps should be read in conjunction with supporting technical reports.

Uncoloured areas are those not considered in the risk assessment. It is not implied that in uncoloured areas no risk exists.


File resolution reduced for easier web download.





Maps Produced By





See Map: B9

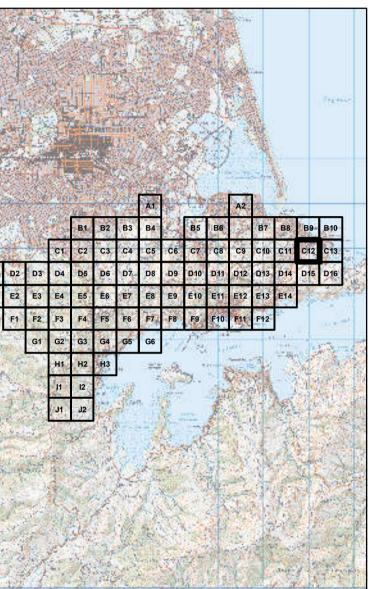


See Map: D15

Data Supplied By:



New Zealand Transverse Mercator Geodetic Datum of New Zealand 2000 17/07/2013



Sourced from NZTopo Database. Crown Copyright Reserved

Annual Risk Yr5



Notes:

These maps should be read in conjunction with supporting technical reports.

Uncoloured areas are those not considered in the risk assessment. It is not implied that in uncoloured areas no risk exists.


File resolution reduced for easier web download.



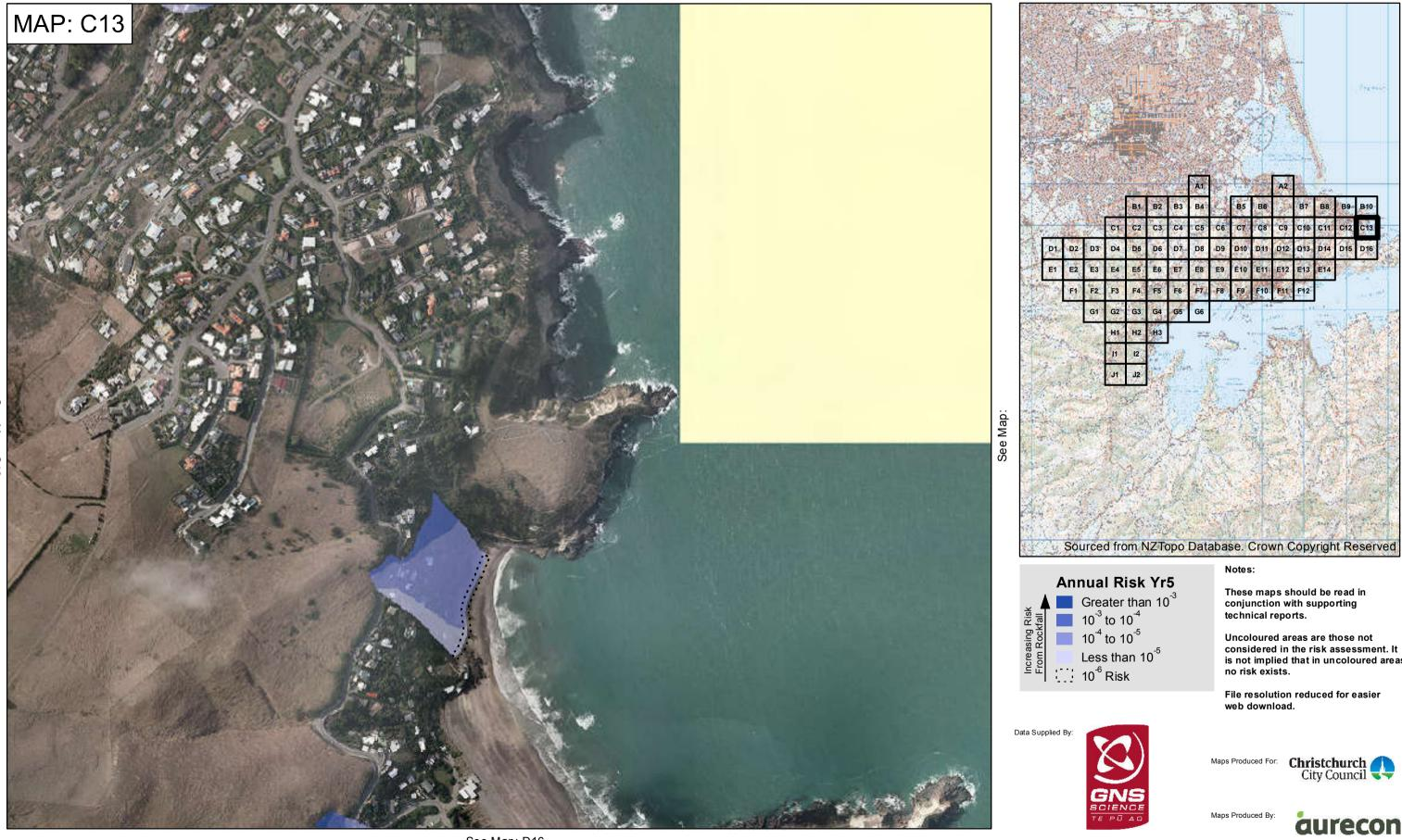


Maps Produced By





See Map: B10




DISCLAIMER: These data and accompanying reports have been prepared by the Institute of Geological and Nuclear Sciences Limited (GNS Science) exclusively for and under contract to the Canterbury Earthquake Recovery Authority and Christchurch City Council. These data and reports consider the risk associated with geological hazards. As there is always uncertainty inherent within the nature of natural events GNS Science gives no warranties of any kind concerning its assessment and estimates, including accuracy, completeness, timeliness or fitness for purpose and accepts no responsibility for any actions taken based on, or reliance placed on them by any person or organisation other than the Canterbury Earthquake Recovery Authority and Christchurch City Council. GNS Science excludes to the full extent permitted by law any liability to any person or organisation other than the Canterbury Earthquake Recovery Authority and Christchurch City Council for any loss, damage or expense, direct or indirect, and however caused, whether through negligence or otherwise, resulting from any person or organisation's use of, or reliance on this report.



New Zealand Transverse Mercator Geodetic Datum of New Zealand 2000 17/07/2013

is not implied that in uncoloured areas

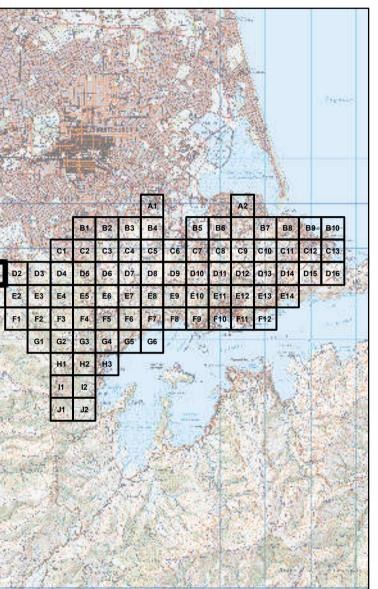


See Map:



DISCLAIMER: These data and accompanying reports have been prepared by the Institute of Geological and Nuclear Sciences Limited (GNS Science) exclusively for and under contract to the Canterbury Earthquake Recovery Authority and Christchurch City Council. These data and reports consider the risk associated with geological hazards. As there is always uncertainty inherent within the nature of natural events GNS Science gives no warranties of any kind concerning its assessment and estimates, including accuracy, completeness, timeliness or fitness for purpose and accepts no responsibility for any actions taken based on, or reliance placed on them by any person or organisation other than the Canterbury Earthquake Recovery Authority and Christchurch City Council. GNS Science excludes to the full extent permitted by law any liability to any person or organisation other than the Canterbury Earthquake Recovery Authority and Christchurch City Council for any loss, damage or expense, direct or indirect, and however caused, whether through negligence or otherwise, resulting from any person or organisation's use of, or reliance on this report.

New Zealand Transverse Mercator Geodetic Datum of New Zealand 2000 17/07/2013



Sourced from NZTopo Database. Crown Copyright Reserved

Annual Risk Yr5



Notes:

These maps should be read in conjunction with supporting technical reports.

Uncoloured areas are those not considered in the risk assessment. It is not implied that in uncoloured areas no risk exists.


File resolution reduced for easier web download.





Maps Produced By





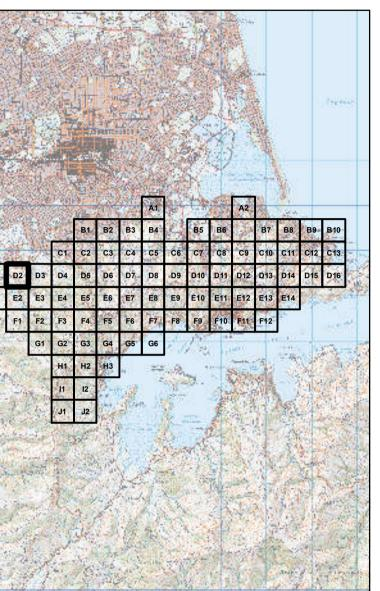
See Map:



DISCLAIMER: These data and accompanying reports have been prepared by the Institute of Geological and Nuclear Sciences Limited (GNS Science) exclusively for and under contract to the Canterbury Earthquake Recovery Authority and Christchurch City Council. These data and reports consider the risk associated with geological hazards. As there is always uncertainty inherent within the nature of natural events GNS Science gives no warranties of any kind concerning its assessment and estimates, including accuracy, completeness, timeliness or fitness for purpose and accepts no responsibility for any actions taken based on, or reliance placed on them by any person or organisation other than the Canterbury Earthquake Recovery Authority and Christchurch City Council. GNS Science excludes to the full extent permitted by law any liability to any person or organisation other than the Canterbury Earthquake Recovery Authority and Christchurch City Council for any loss, damage or expense, direct or indirect, and however caused, whether through negligence or otherwise, resulting from any person or organisation's use of, or reliance on this report.



New Zealand Transverse Mercator Geodetic Datum of New Zealand 2000 17/07/2013



Sourced from NZTopo Database. Crown Copyright Reserved

Annual Risk Yr5



Notes:

These maps should be read in conjunction with supporting technical reports.

Uncoloured areas are those not considered in the risk assessment. It is not implied that in uncoloured areas no risk exists.


File resolution reduced for easier web download.





Maps Produced By





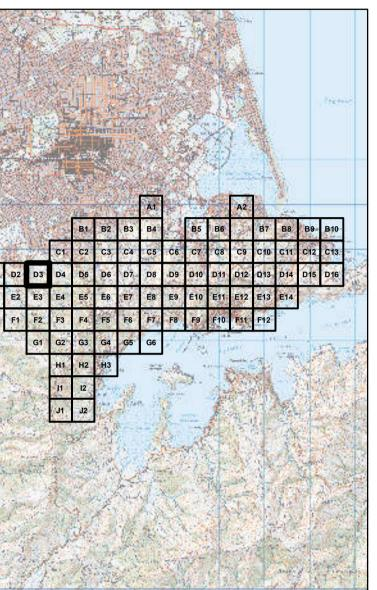
See Map:



DISCLAIMER: These data and accompanying reports have been prepared by the Institute of Geological and Nuclear Sciences Limited (GNS Science) exclusively for and under contract to the Canterbury Earthquake Recovery Authority and Christchurch City Council. These data and reports consider the risk associated with geological hazards. As there is always uncertainty inherent within the nature of natural events GNS Science gives no warranties of any kind concerning its assessment and estimates, including accuracy, completeness, timeliness or fitness for purpose and accepts no responsibility for any actions taken based on, or reliance placed on them by any person or organisation other than the Canterbury Earthquake Recovery Authority and Christchurch City Council. GNS Science excludes to the full extent permitted by law any liability to any person or organisation other than the Canterbury Earthquake Recovery Authority and Christchurch City Council for any loss, damage or expense, direct or indirect, and however caused, whether through negligence or otherwise, resulting from any person or organisation's use of, or reliance on this report.



New Zealand Transverse Mercator Geodetic Datum of New Zealand 2000 17/07/2013



Sourced from NZTopo Database. Crown Copyright Reserved

Annual Risk Yr5



Notes:

These maps should be read in conjunction with supporting technical reports.

Uncoloured areas are those not considered in the risk assessment. It is not implied that in uncoloured areas no risk exists.


File resolution reduced for easier web download.





Maps Produced By





See Map: C1

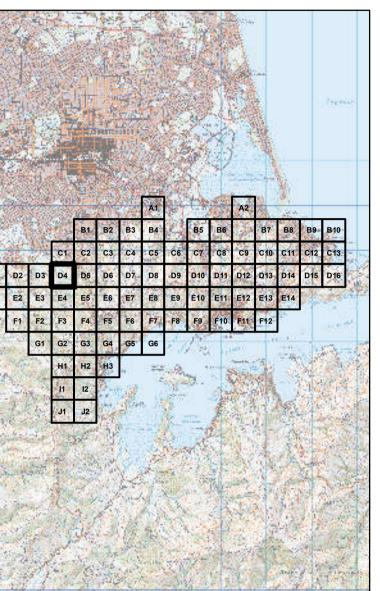


See Map: E4

DISCLAIMER: These data and accompanying reports have been prepared by the Institute of Geological and Nuclear Sciences Limited (GNS Science) exclusively for and under contract to the Canterbury Earthquake Recovery Authority and Christchurch City Council. These data and reports consider the risk associated with geological hazards. As there is always uncertainty inherent within the nature of natural events GNS Science gives no warranties of any kind concerning its assessment and estimates, including accuracy, completeness, timeliness or fitness for purpose and accepts no responsibility for any actions taken based on, or reliance placed on them by any person or organisation other than the Canterbury Earthquake Recovery Authority and Christchurch City Council. GNS Science excludes to the full extent permitted by law any liability to any person or organisation other than the Canterbury Earthquake Recovery Authority and Christchurch City Council for any loss, damage or expense, direct or indirect, and however caused, whether through negligence or otherwise, resulting from any person or organisation's use of, or reliance on this report.



New Zealand Transverse Mercator Geodetic Datum of New Zealand 2000 17/07/2013



Sourced from NZTopo Database. Crown Copyright Reserved

Annual Risk Yr5



Notes:

These maps should be read in conjunction with supporting technical reports.

Uncoloured areas are those not considered in the risk assessment. It is not implied that in uncoloured areas no risk exists.


File resolution reduced for easier web download.





Maps Produced By





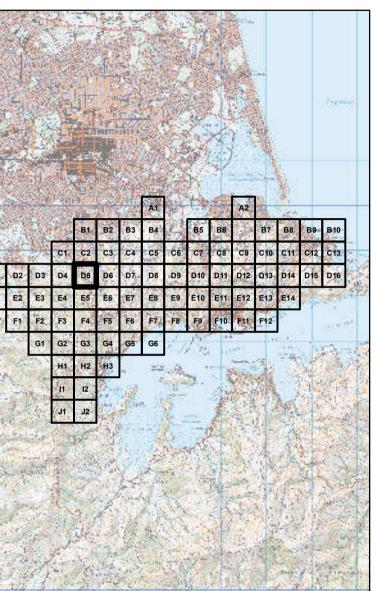
See Map: C2



DISCLAIMER: These data and accompanying reports have been prepared by the Institute of Geological and Nuclear Sciences Limited (GNS Science) exclusively for and under contract to the Canterbury Earthquake Recovery Authority and Christchurch City Council. These data and reports consider the risk associated with geological hazards. As there is always uncertainty inherent within the nature of natural events GNS Science gives no warranties of any kind concerning its assessment and estimates, including accuracy, completeness, timeliness or fitness for purpose and accepts no responsibility for any actions taken based on, or reliance placed on them by any person or organisation other than the Canterbury Earthquake Recovery Authority and Christchurch City Council. GNS Science excludes to the full extent permitted by law any liability to any person or organisation other than the Canterbury Earthquake Recovery Authority and Christchurch City Council for any loss, damage or expense, direct or indirect, and however caused, whether through negligence or otherwise, resulting from any person or organisation's use of, or reliance on this report.



New Zealand Transverse Mercator Geodetic Datum of New Zealand 2000 17/07/2013



Sourced from NZTopo Database. Crown Copyright Reserved

Annual Risk Yr5



Notes:

These maps should be read in conjunction with supporting technical reports.

Uncoloured areas are those not considered in the risk assessment. It is not implied that in uncoloured areas no risk exists.


File resolution reduced for easier web download.



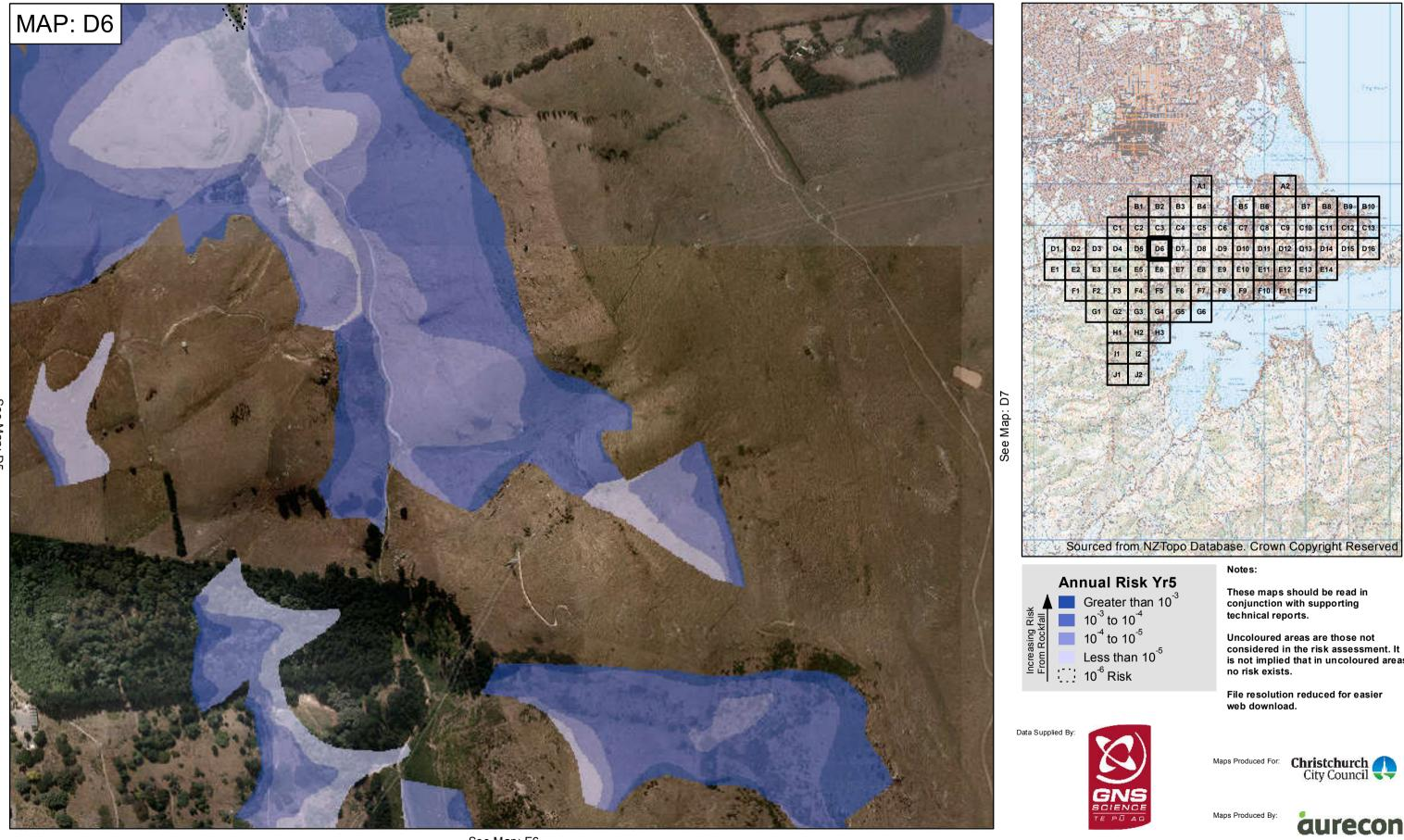


Maps Produced By





See Map: C3




DISCLAIMER: These data and accompanying reports have been prepared by the Institute of Geological and Nuclear Sciences Limited (GNS Science) exclusively for and under contract to the Canterbury Earthquake Recovery Authority and Christchurch City Council. These data and reports consider the risk associated with geological hazards. As there is always uncertainty inherent within the nature of natural events GNS Science gives no warranties of any kind concerning its assessment and estimates, including accuracy, completeness, timeliness or fitness for purpose and accepts no responsibility for any actions taken based on, or reliance placed on them by any person or organisation other than the Canterbury Earthquake Recovery Authority and Christchurch City Council. GNS Science excludes to the full extent permitted by law any liability to any person or organisation other than the Canterbury Earthquake Recovery Authority and Christchurch City Council for any loss, damage or expense, direct or indirect, and however caused, whether through negligence or otherwise, resulting from any person or organisation's use of, or reliance on this report.




New Zealand Transverse Mercator Geodetic Datum of New Zealand 2000 17/07/2013

is not implied that in uncoloured areas



See Map: C4



Data Supplied By:

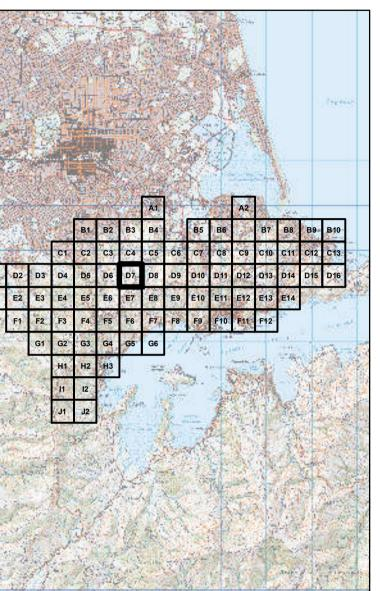
See Map: E7

DISCLAIMER: These data and accompanying reports have been prepared by the Institute of Geological and Nuclear Sciences Limited (GNS Science) exclusively for and under contract to the Canterbury Earthquake Recovery Authority and Christchurch City Council. These data and reports consider the risk associated with geological hazards. As there is always uncertainty inherent within the nature of natural events GNS Science gives no warranties of any kind concerning its assessment and estimates, including accuracy, completeness, timeliness or fitness for purpose and accepts no responsibility for any actions taken based on, or reliance placed on them by any person or organisation other than the Canterbury Earthquake Recovery Authority and Christchurch City Council. GNS Science excludes to the full extent permitted by law any liability to any person or organisation other than the Canterbury Earthquake Recovery Authority and Christchurch City Council for any loss, damage or expense, direct or indirect, and however caused, whether through negligence or otherwise, resulting from any person or organisation's use of, or reliance on this report.



Man Producer

New Zealand Transverse Mercator Geodetic Datum of New Zealand 2000 17/07/2013



Sourced from NZTopo Database. Crown Copyright Reserved

Annual Risk Yr5



Notes:

These maps should be read in conjunction with supporting technical reports.

Uncoloured areas are those not considered in the risk assessment. It is not implied that in uncoloured areas no risk exists.

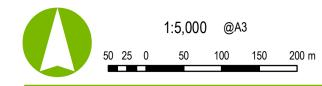
File resolution reduced for easier web download.



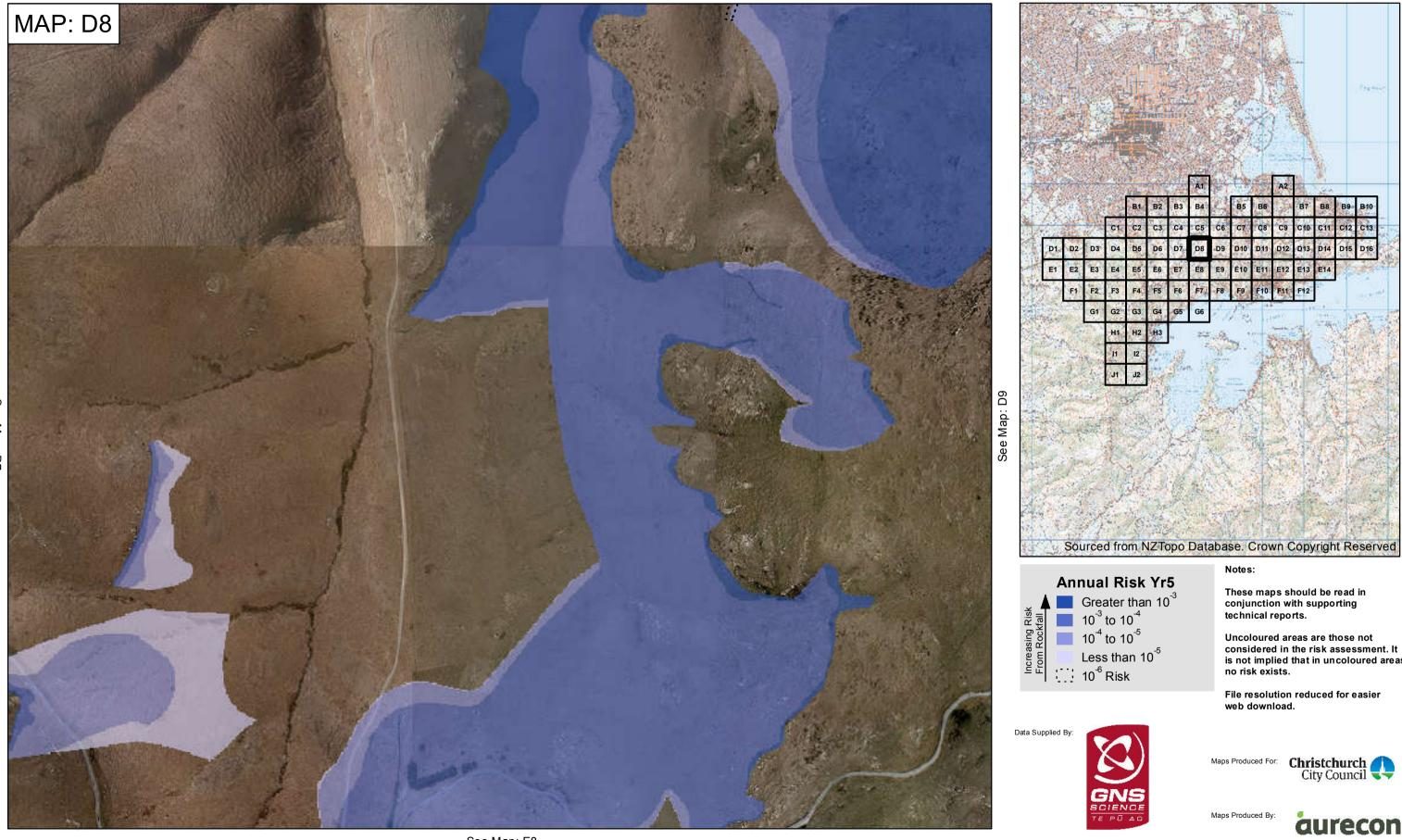


Maps Produced By





See Map: C5




DISCLAIMER: These data and accompanying reports have been prepared by the Institute of Geological and Nuclear Sciences Limited (GNS Science) exclusively for and under contract to the Canterbury Earthquake Recovery Authority and Christchurch City Council. These data and reports consider the risk associated with geological hazards. As there is always uncertainty inherent within the nature of natural events GNS Science gives no warranties of any kind concerning its assessment and estimates, including accuracy, completeness, timeliness or fitness for purpose and accepts no responsibility for any actions taken based on, or reliance placed on them by any person or organisation other than the Canterbury Earthquake Recovery Authority and Christchurch City Council. GNS Science excludes to the full extent permitted by law any liability to any person or organisation other than the Canterbury Earthquake Recovery Authority and Christchurch City Council for any loss, damage or expense, direct or indirect, and however caused, whether through negligence or otherwise, resulting from any person or organisation's use of, or reliance on this report.

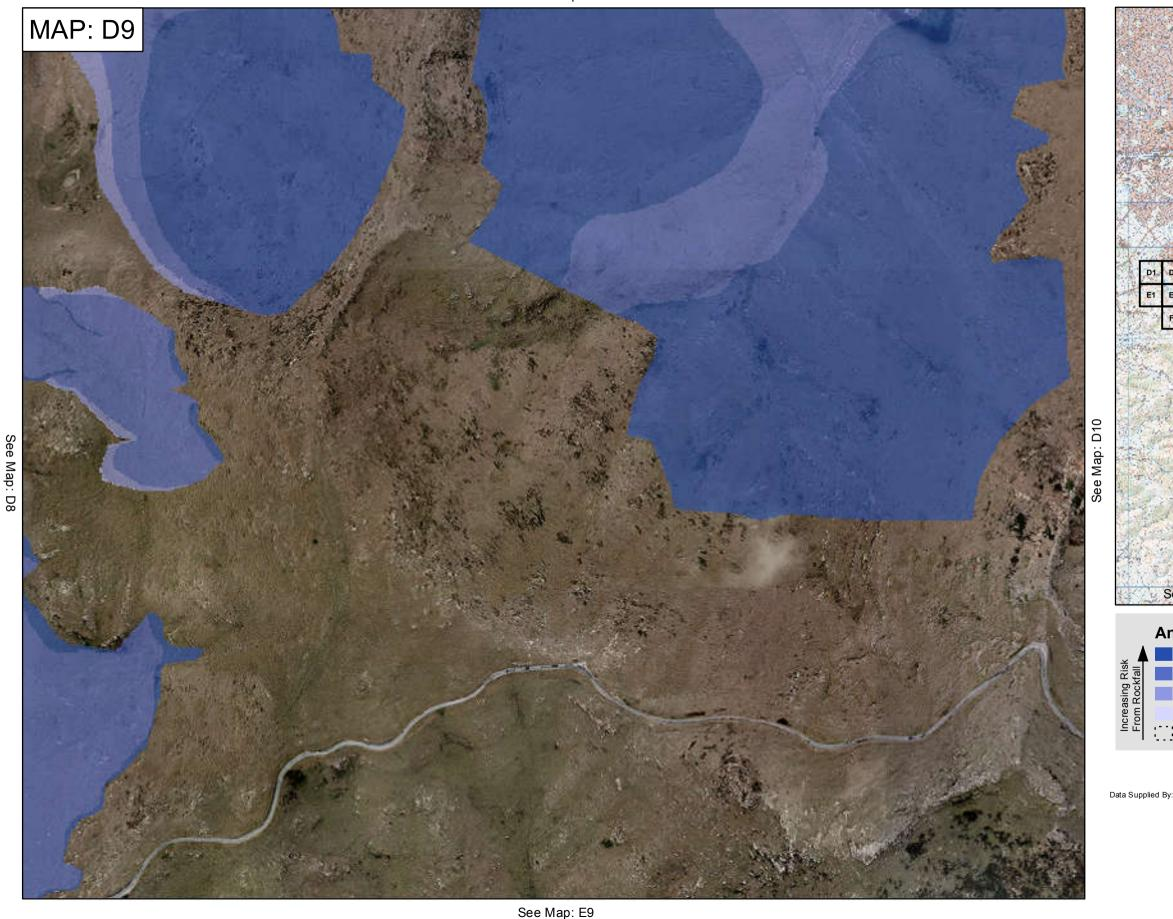


New Zealand Transverse Mercator Geodetic Datum of New Zealand 2000 17/07/2013

is not implied that in uncoloured areas



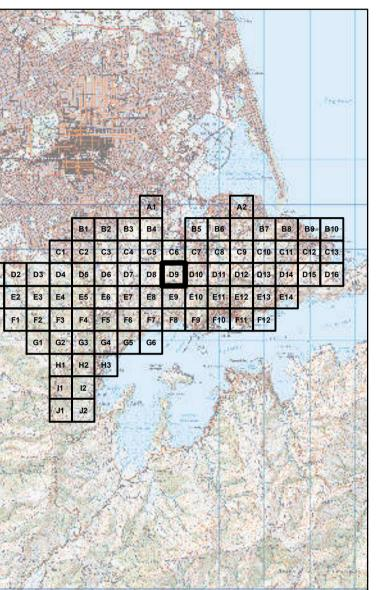
See Map: C6



DISCLAIMER: These data and accompanying reports have been prepared by the Institute of Geological and Nuclear Sciences Limited (GNS Science) exclusively for and under contract to the Canterbury Earthquake Recovery Authority and Christchurch City Council. These data and reports consider the risk associated with geological hazards. As there is always uncertainty inherent within the nature of natural events GNS Science gives no warranties of any kind concerning its assessment and estimates, including accuracy, completeness, timeliness or fitness for purpose and accepts no responsibility for any actions taken based on, or reliance placed on them by any person or organisation other than the Canterbury Earthquake Recovery Authority and Christchurch City Council. GNS Science excludes to the full extent permitted by law any liability to any person or organisation other than the Canterbury Earthquake Recovery Authority and Christchurch City Council for any loss, damage or expense, direct or indirect, and however caused, whether through negligence or otherwise, resulting from any person or organisation's use of, or reliance on this report.



New Zealand Transverse Mercator Geodetic Datum of New Zealand 2000 17/07/2013



Sourced from NZTopo Database. Crown Copyright Reserved

Annual Risk Yr5



Notes:

These maps should be read in conjunction with supporting technical reports.

Uncoloured areas are those not considered in the risk assessment. It is not implied that in uncoloured areas no risk exists.


File resolution reduced for easier web download.



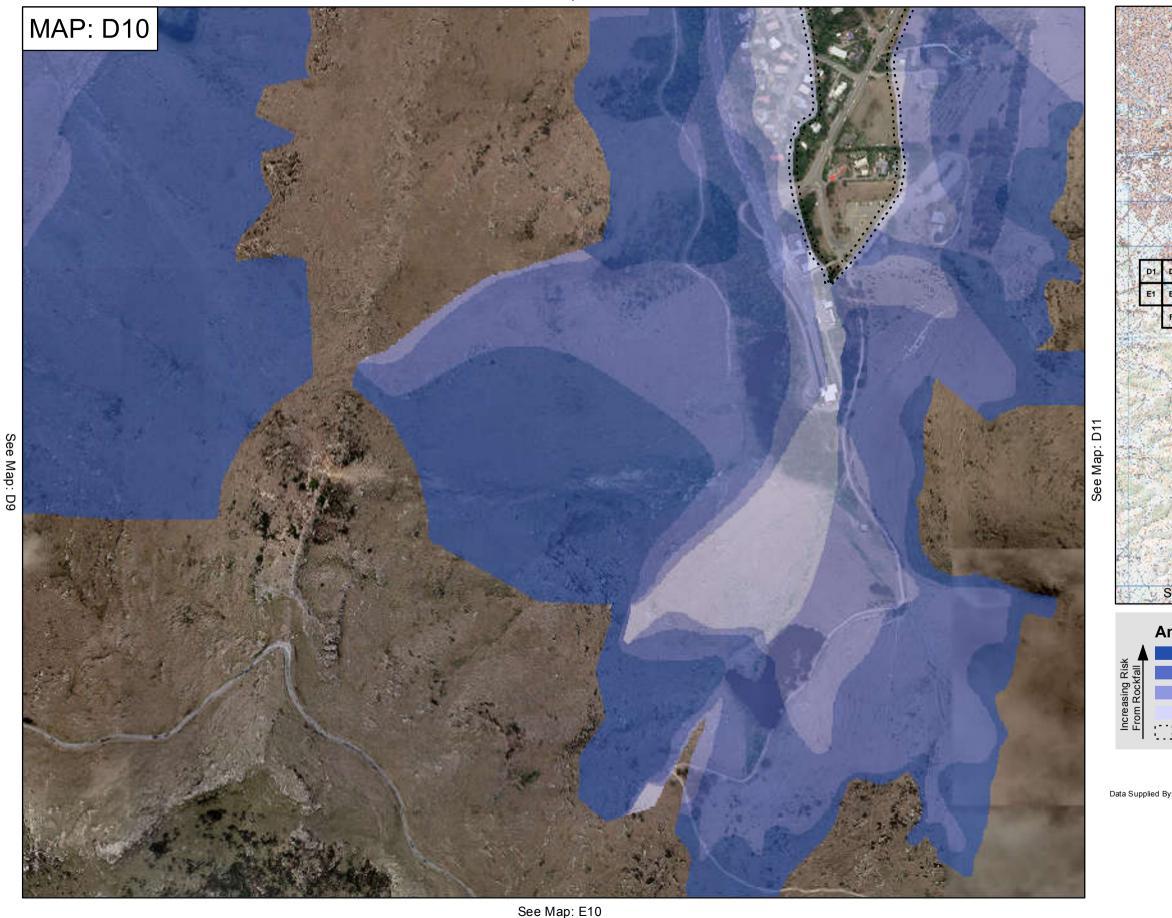


Maps Produced By



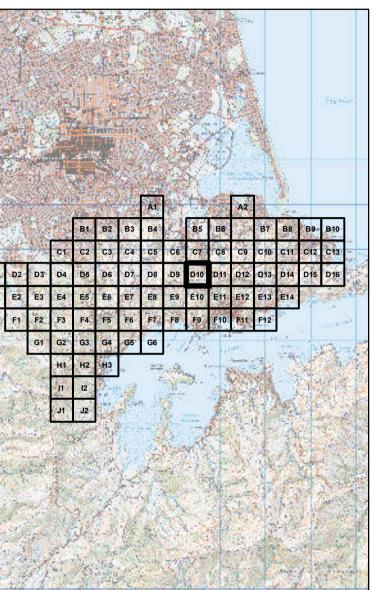


See Map: C7





New Zealand Transverse Mercator Geodetic Datum of New Zealand 2000 17/07/2013



Sourced from NZTopo Database. Crown Copyright Reserved

Annual Risk Yr5



Notes:

These maps should be read in conjunction with supporting technical reports.

Uncoloured areas are those not considered in the risk assessment. It is not implied that in uncoloured areas no risk exists.


File resolution reduced for easier web download.






Maps Produced By





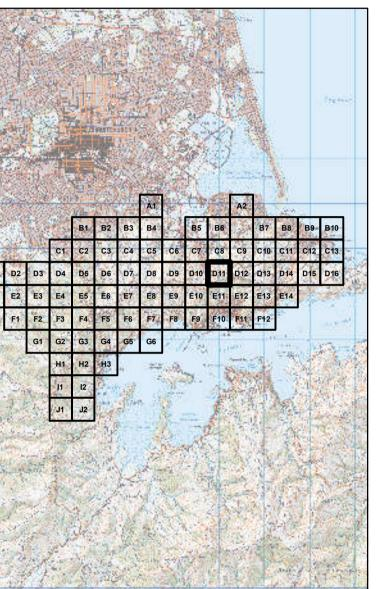
See Map: C8



DISCLAIMER: These data and accompanying reports have been prepared by the Institute of Geological and Nuclear Sciences Limited (GNS Science) exclusively for and under contract to the Canterbury Earthquake Recovery Authority and Christchurch City Council. These data and reports consider the risk associated with geological hazards. As there is always uncertainty inherent within the nature of natural events GNS Science gives no warranties of any kind concerning its assessment and estimates, including accuracy, completeness, timeliness or fitness for purpose and accepts no responsibility for any actions taken based on, or reliance placed on them by any person or organisation other than the Canterbury Earthquake Recovery Authority and Christchurch City Council. GNS Science excludes to the full extent permitted by law any liability to any person or organisation other than the Canterbury Earthquake Recovery Authority and Christchurch City Council for any loss, damage or expense, direct or indirect, and however caused, whether through negligence or otherwise, resulting from any person or organisation's use of, or reliance on this report.



New Zealand Transverse Mercator Geodetic Datum of New Zealand 2000 17/07/2013



Sourced from NZTopo Database. Crown Copyright Reserved

Annual Risk Yr5



Notes:

These maps should be read in conjunction with supporting technical reports.

Uncoloured areas are those not considered in the risk assessment. It is not implied that in uncoloured areas no risk exists.

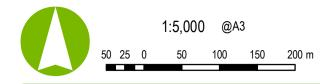
File resolution reduced for easier web download.



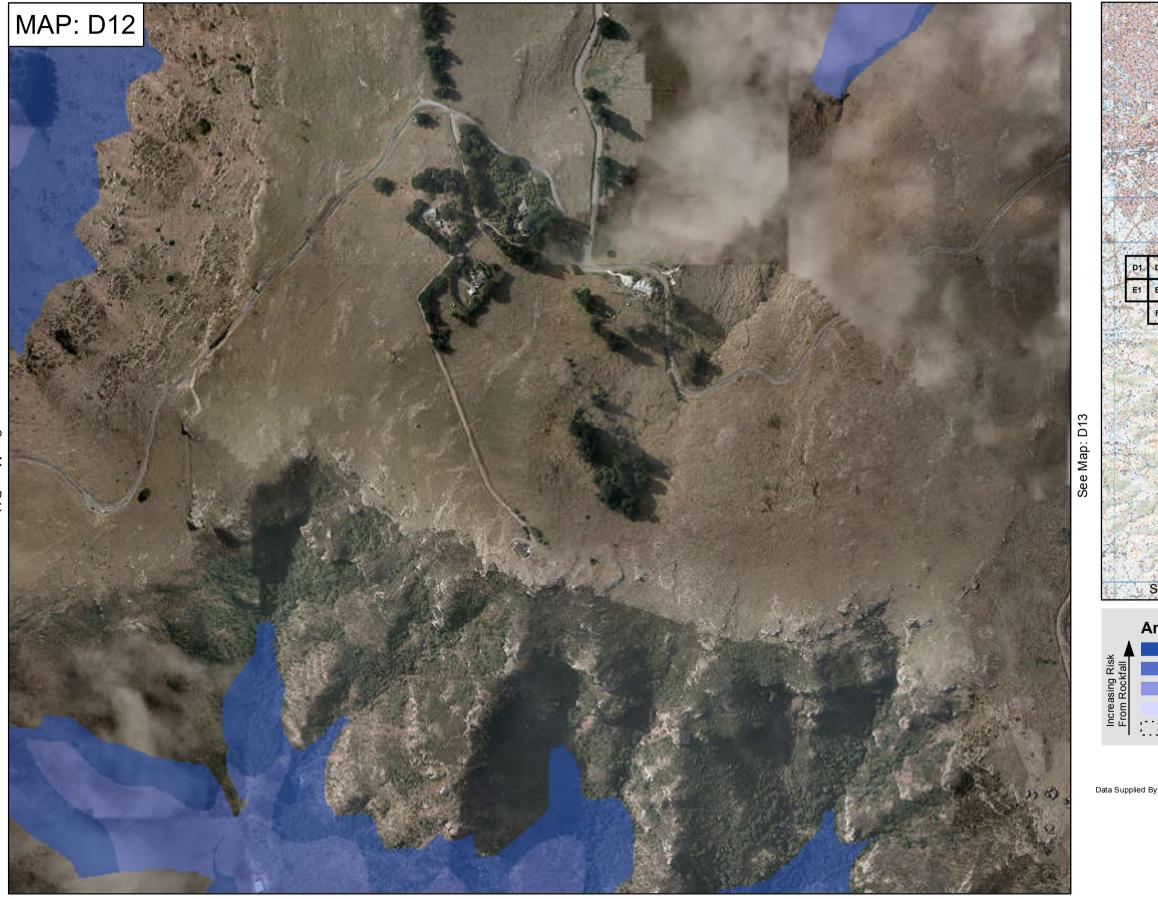


Maps Produced By





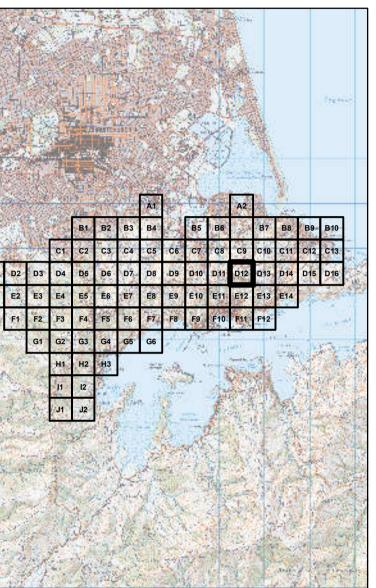
See Map: C9



DISCLAIMER: These data and accompanying reports have been prepared by the Institute of Geological and Nuclear Sciences Limited (GNS Science) exclusively for and under contract to the Canterbury Earthquake Recovery Authority and Christchurch City Council. These data and reports consider the risk associated with geological hazards. As there is always uncertainty inherent within the nature of natural events GNS Science gives no warranties of any kind concerning its assessment and estimates, including accuracy, completeness, timeliness or fitness for purpose and accepts no responsibility for any actions taken based on, or reliance placed on them by any person or organisation other than the Canterbury Earthquake Recovery Authority and Christchurch City Council. GNS Science excludes to the full extent permitted by law any liability to any person or organisation other than the Canterbury Earthquake Recovery Authority and Christchurch City Council for any loss, damage or expense, direct or indirect, and however caused, whether through negligence or otherwise, resulting from any person or organisation's use of, or reliance on this report.



New Zealand Transverse Mercator Geodetic Datum of New Zealand 2000 17/07/2013



Sourced from NZTopo Database. Crown Copyright Reserved

Annual Risk Yr5



Notes:

These maps should be read in conjunction with supporting technical reports.

Uncoloured areas are those not considered in the risk assessment. It is not implied that in uncoloured areas no risk exists.


File resolution reduced for easier web download.



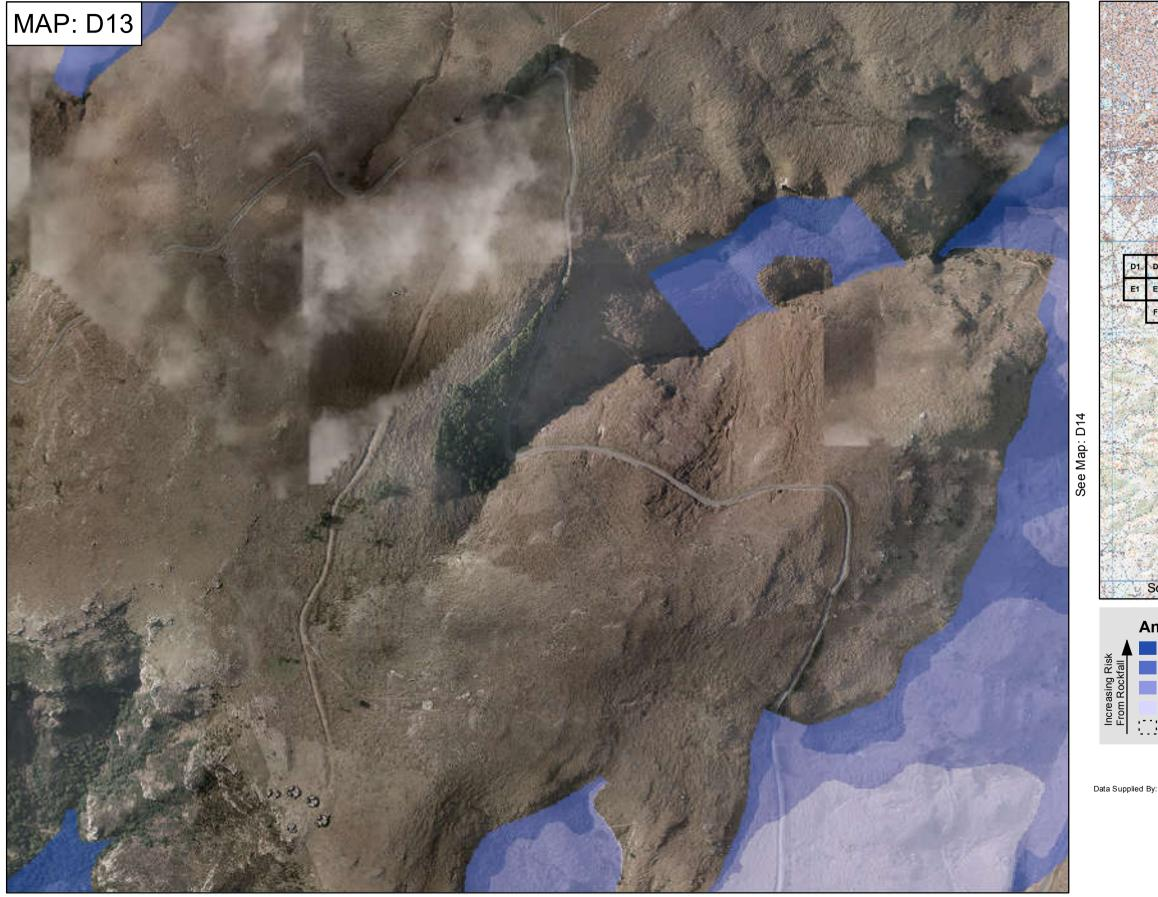


Maps Produced By





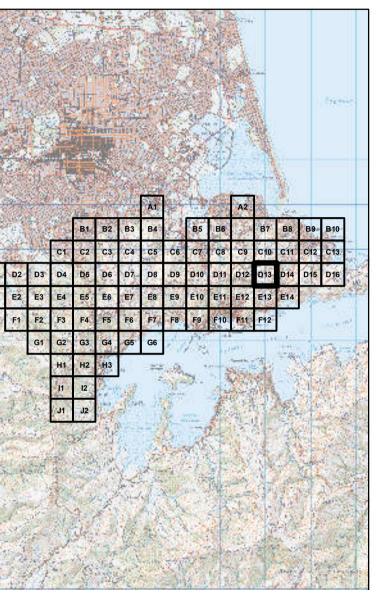
See Map: C10



DISCLAIMER: These data and accompanying reports have been prepared by the Institute of Geological and Nuclear Sciences Limited (GNS Science) exclusively for and under contract to the Canterbury Earthquake Recovery Authority and Christchurch City Council. These data and reports consider the risk associated with geological hazards. As there is always uncertainty inherent within the nature of natural events GNS Science gives no warranties of any kind concerning its assessment and estimates, including accuracy, completeness, timeliness or fitness for purpose and accepts no responsibility for any actions taken based on, or reliance placed on them by any person or organisation other than the Canterbury Earthquake Recovery Authority and Christchurch City Council. GNS Science excludes to the full extent permitted by law any liability to any person or organisation other than the Canterbury Earthquake Recovery Authority and Christchurch City Council for any loss, damage or expense, direct or indirect, and however caused, whether through negligence or otherwise, resulting from any person or organisation's use of, or reliance on this report.



New Zealand Transverse Mercator Geodetic Datum of New Zealand 2000 17/07/2013



Sourced from NZTopo Database. Crown Copyright Reserved

Annual Risk Yr5



Notes:

These maps should be read in conjunction with supporting technical reports.

Uncoloured areas are those not considered in the risk assessment. It is not implied that in uncoloured areas no risk exists.


File resolution reduced for easier web download.



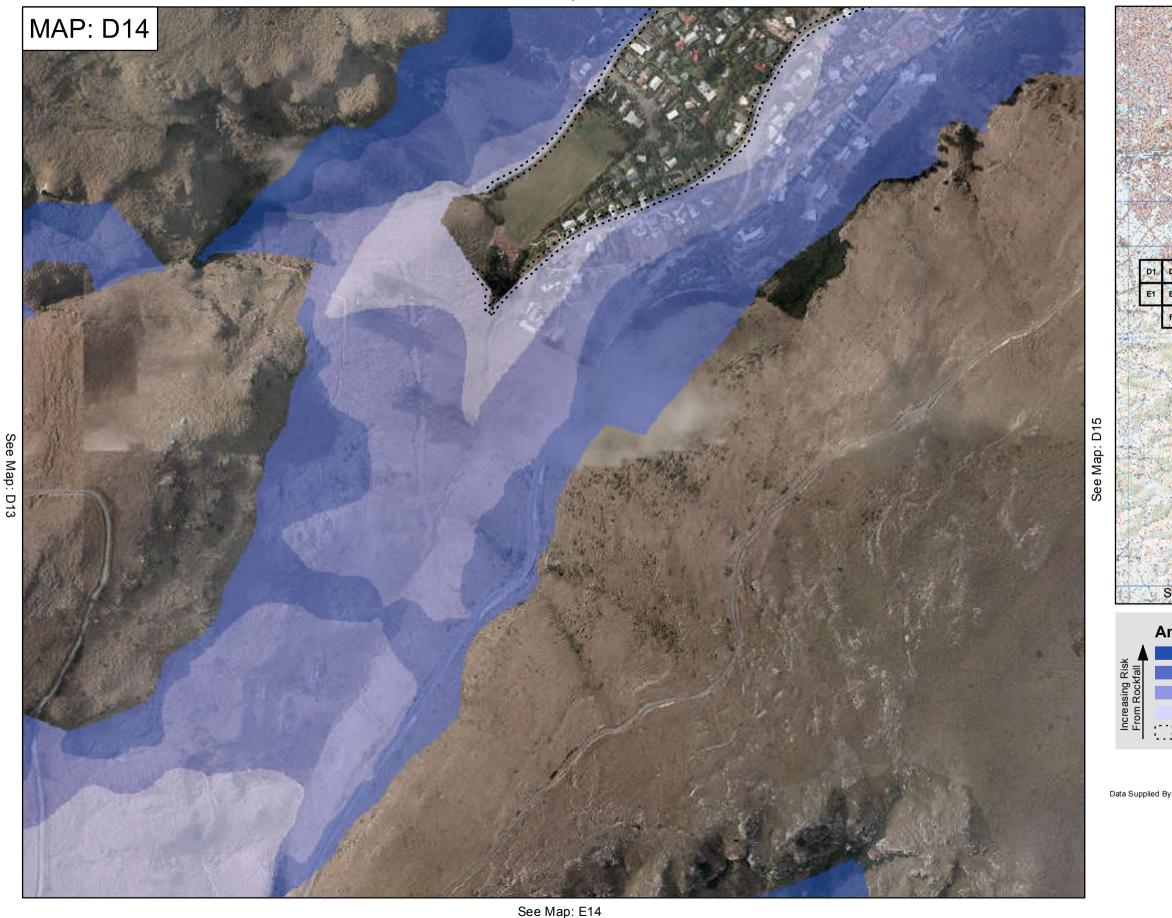


Maps Produced By





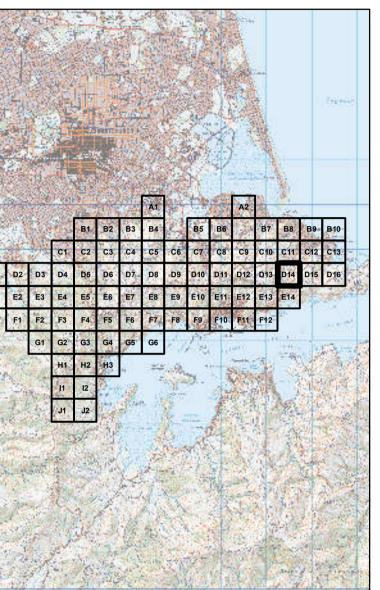
See Map: C11



DISCLAIMER: These data and accompanying reports have been prepared by the Institute of Geological and Nuclear Sciences Limited (GNS Science) exclusively for and under contract to the Canterbury Earthquake Recovery Authority and Christchurch City Council. These data and reports consider the risk associated with geological hazards. As there is always uncertainty inherent within the nature of natural events GNS Science gives no warranties of any kind concerning its assessment and estimates, including accuracy, completeness, timeliness or fitness for purpose and accepts no responsibility for any actions taken based on, or reliance placed on them by any person or organisation other than the Canterbury Earthquake Recovery Authority and Christchurch City Council. GNS Science excludes to the full extent permitted by law any liability to any person or organisation other than the Canterbury Earthquake Recovery Authority and Christchurch City Council for any loss, damage or expense, direct or indirect, and however caused, whether through negligence or otherwise, resulting from any person or organisation's use of, or reliance on this report.



New Zealand Transverse Mercator Geodetic Datum of New Zealand 2000 17/07/2013



Sourced from NZTopo Database. Crown Copyright Reserved

Annual Risk Yr5



Notes:

These maps should be read in conjunction with supporting technical reports.

Uncoloured areas are those not considered in the risk assessment. It is not implied that in uncoloured areas no risk exists.


File resolution reduced for easier web download.





Maps Produced By





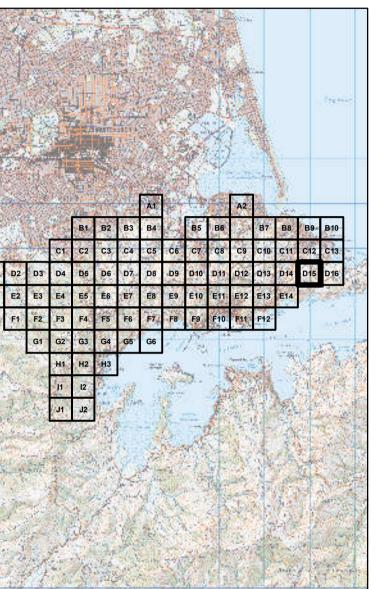
See Map: C12



DISCLAIMER: These data and accompanying reports have been prepared by the Institute of Geological and Nuclear Sciences Limited (GNS Science) exclusively for and under contract to the Canterbury Earthquake Recovery Authority and Christchurch City Council. These data and reports consider the risk associated with geological hazards. As there is always uncertainty inherent within the nature of natural events GNS Science gives no warranties of any kind concerning its assessment and estimates, including accuracy, completeness, timeliness or fitness for purpose and accepts no responsibility for any actions taken based on, or reliance placed on them by any person or organisation other than the Canterbury Earthquake Recovery Authority and Christchurch City Council. GNS Science excludes to the full extent permitted by law any liability to any person or organisation other than the Canterbury Earthquake Recovery Authority and Christchurch City Council for any loss, damage or expense, direct or indirect, and however caused, whether through negligence or otherwise, resulting from any person or organisation's use of, or reliance on this report.



New Zealand Transverse Mercator Geodetic Datum of New Zealand 2000 17/07/2013



Sourced from NZTopo Database. Crown Copyright Reserved

Annual Risk Yr5



Notes:

These maps should be read in conjunction with supporting technical reports.

Uncoloured areas are those not considered in the risk assessment. It is not implied that in uncoloured areas no risk exists.


File resolution reduced for easier web download.





Maps Produced By





See Map: C13



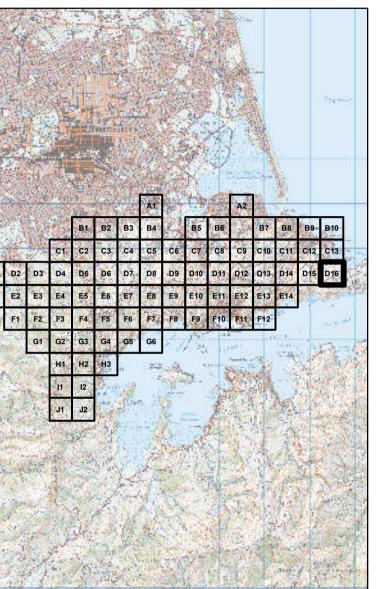
DISCLAIMER: These data and accompanying reports have been prepared by the Institute of Geological and Nuclear Sciences Limited (GNS Science) exclusively for and under contract to the Canterbury Earthquake Recovery Authority and Christchurch City Council. These data and reports consider the risk associated with geological hazards. As there is always uncertainty inherent within the nature of natural events GNS Science gives no warranties of any kind concerning its assessment and estimates, including accuracy, completeness, timeliness or fitness for purpose and accepts no responsibility for any actions taken based on, or reliance placed on them by any person or organisation other than the Canterbury Earthquake Recovery Authority and Christchurch City Council. GNS Science excludes to the full extent permitted by law any liability to any person or organisation other than the Canterbury Earthquake Recovery Authority and Christchurch City Council for any loss, damage or expense, direct or indirect, and however caused, whether through negligence or otherwise, resulting from any person or organisation's use of, or reliance on this report.

See Map:

See Map: D15



New Zealand Transverse Mercator Geodetic Datum of New Zealand 2000 17/07/2013



Sourced from NZTopo Database. Crown Copyright Reserved

Annual Risk Yr5



Notes:

These maps should be read in conjunction with supporting technical reports.

Uncoloured areas are those not considered in the risk assessment. It is not implied that in uncoloured areas no risk exists.


File resolution reduced for easier web download.



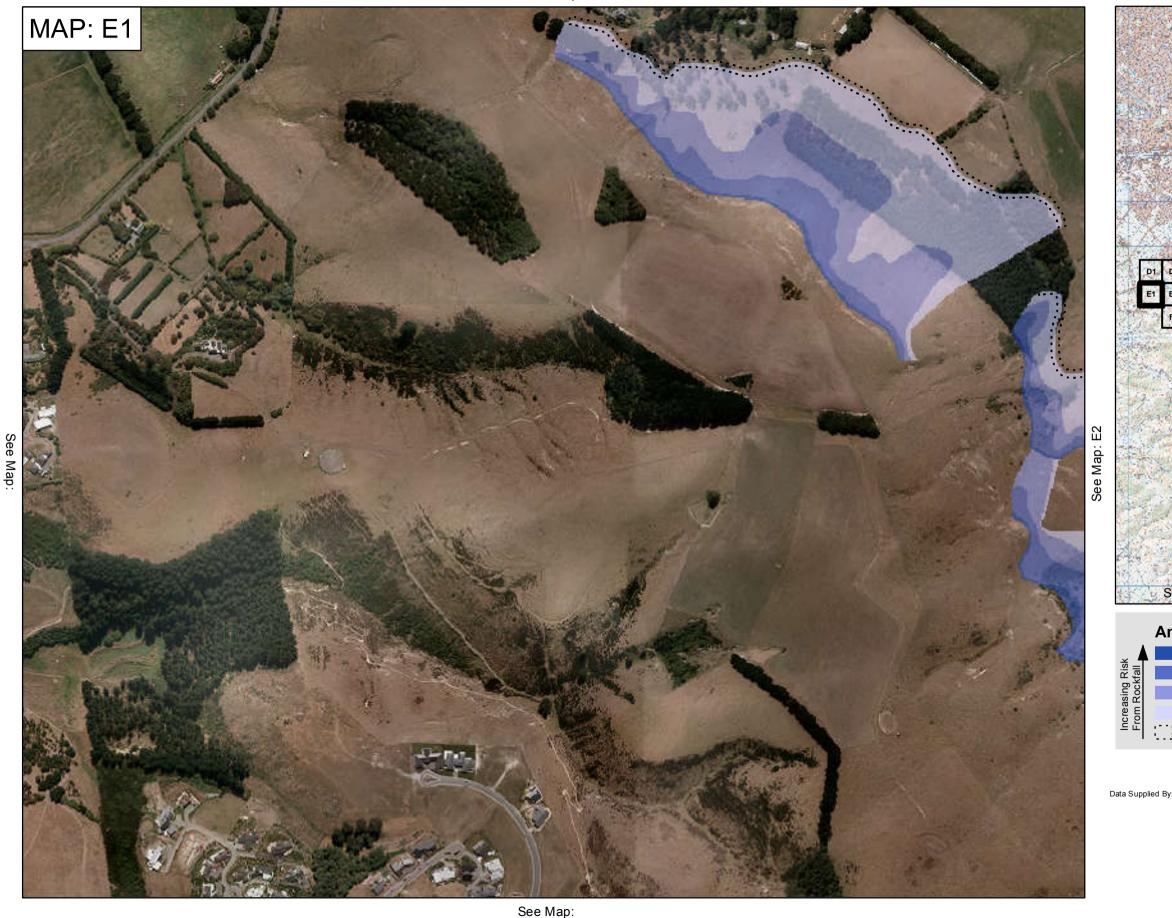


Maps Produced By

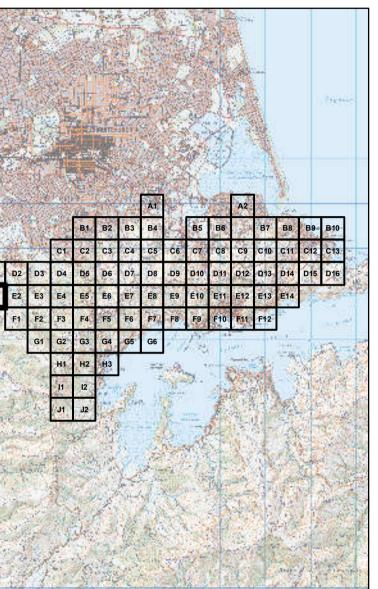




See Map: D1



New Zealand Transverse Mercator Geodetic Datum of New Zealand 2000 17/07/2013



Sourced from NZTopo Database. Crown Copyright Reserved

Annual Risk Yr5



Notes:

These maps should be read in conjunction with supporting technical reports.

Uncoloured areas are those not considered in the risk assessment. It is not implied that in uncoloured areas no risk exists.


File resolution reduced for easier web download.





Maps Produced By





See Map: D2

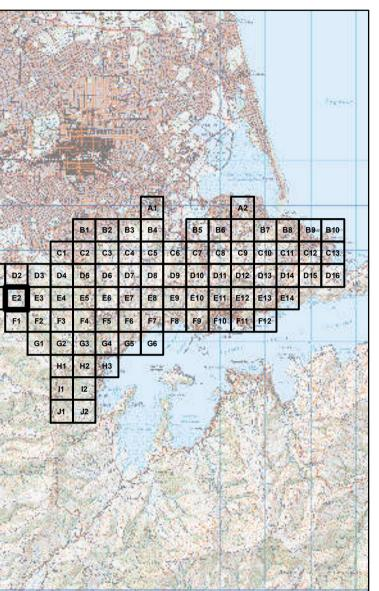


DISCLAIMER: These data and accompanying reports have been prepared by the Institute of Geological and Nuclear Sciences Limited (GNS Science) exclusively for and under contract to the Canterbury Earthquake Recovery Authority and Christchurch City Council. These data and reports consider the risk associated with geological hazards. As there is always uncertainty inherent within the nature of natural events GNS Science gives no warranties of any kind concerning its assessment and estimates, including accuracy, completeness, timeliness or fitness for purpose and accepts no responsibility for any actions taken based on, or reliance placed on them by any person or organisation other than the Canterbury Earthquake Recovery Authority and Christchurch City Council. GNS Science excludes to the full extent permitted by law any liability to any person or organisation other than the Canterbury Earthquake Recovery Authority and Christchurch City Council for any loss, damage or expense, direct or indirect, and however caused, whether through negligence or otherwise, resulting from any person or organisation's use of, or reliance on this report.

See Map: E1



New Zealand Transverse Mercator Geodetic Datum of New Zealand 2000 17/07/2013



Sourced from NZTopo Database. Crown Copyright Reserved

Annual Risk Yr5



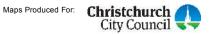
Notes:

These maps should be read in conjunction with supporting technical reports.

Uncoloured areas are those not considered in the risk assessment. It is not implied that in uncoloured areas no risk exists.


File resolution reduced for easier web download.



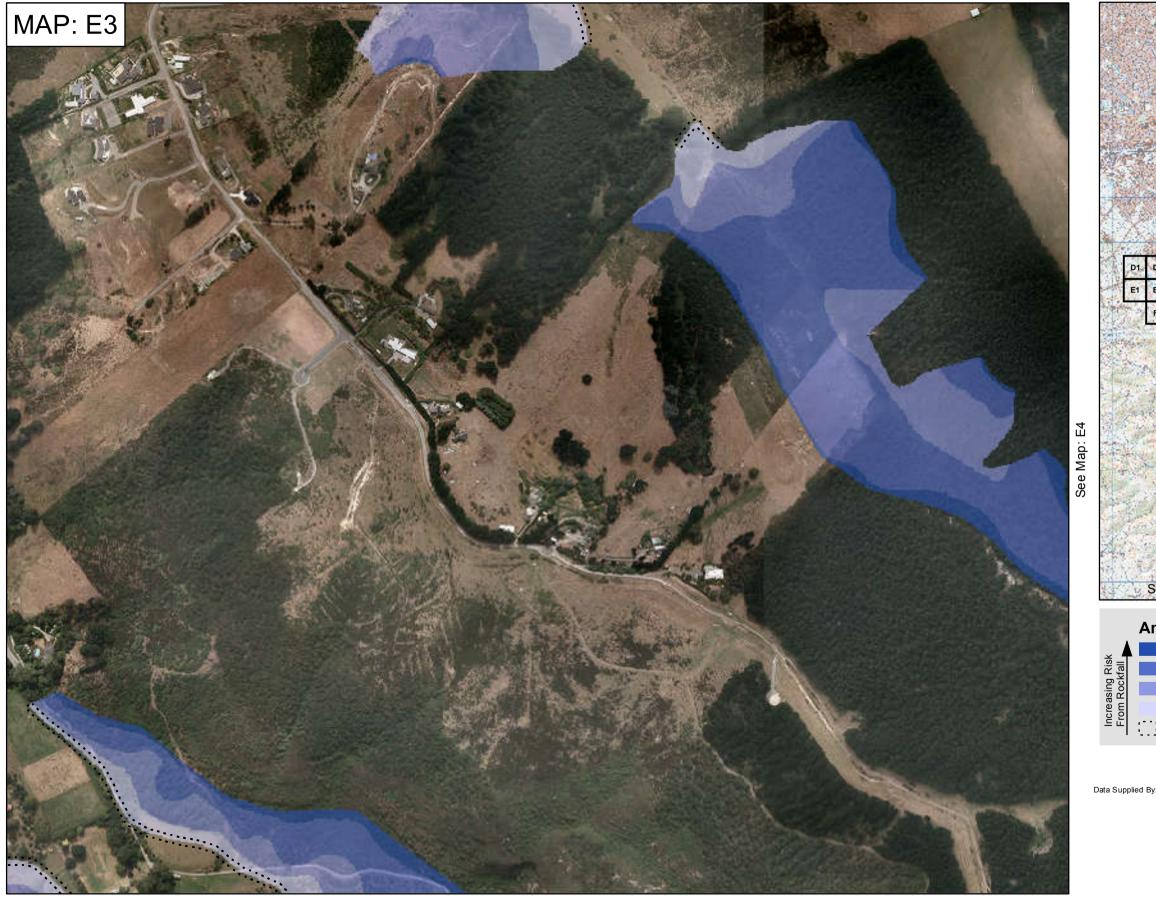


Maps Produced By





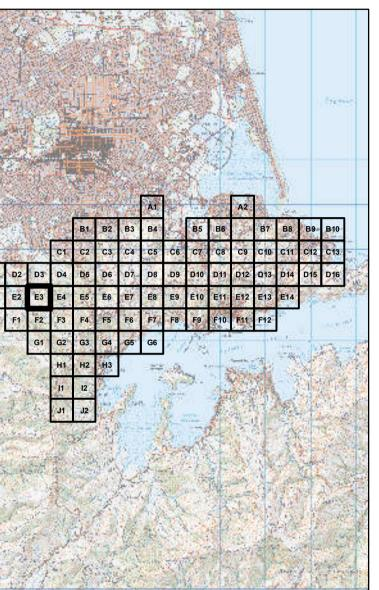
See Map: D3



DISCLAIMER: These data and accompanying reports have been prepared by the Institute of Geological and Nuclear Sciences Limited (GNS Science) exclusively for and under contract to the Canterbury Earthquake Recovery Authority and Christchurch City Council. These data and reports consider the risk associated with geological hazards. As there is always uncertainty inherent within the nature of natural events GNS Science gives no warranties of any kind concerning its assessment and estimates, including accuracy, completeness, timeliness or fitness for purpose and accepts no responsibility for any actions taken based on, or reliance placed on them by any person or organisation other than the Canterbury Earthquake Recovery Authority and Christchurch City Council. GNS Science excludes to the full extent permitted by law any liability to any person or organisation other than the Canterbury Earthquake Recovery Authority and Christchurch City Council for any loss, damage or expense, direct or indirect, and however caused, whether through negligence or otherwise, resulting from any person or organisation's use of, or reliance on this report.



New Zealand Transverse Mercator Geodetic Datum of New Zealand 2000 17/07/2013



Sourced from NZTopo Database. Crown Copyright Reserved

Annual Risk Yr5



Notes:

These maps should be read in conjunction with supporting technical reports.

Uncoloured areas are those not considered in the risk assessment. It is not implied that in uncoloured areas no risk exists.


File resolution reduced for easier web download.






Maps Produced By





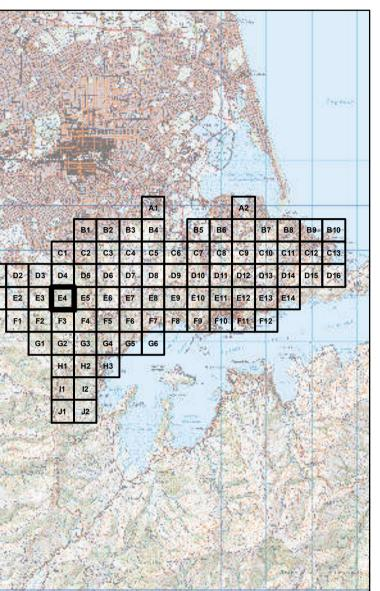
See Map: D4



DISCLAIMER: These data and accompanying reports have been prepared by the Institute of Geological and Nuclear Sciences Limited (GNS Science) exclusively for and under contract to the Canterbury Earthquake Recovery Authority and Christchurch City Council. These data and reports consider the risk associated with geological hazards. As there is always uncertainty inherent within the nature of natural events GNS Science gives no warranties of any kind concerning its assessment and estimates, including accuracy, completeness, timeliness or fitness for purpose and accepts no responsibility for any actions taken based on, or reliance placed on them by any person or organisation other than the Canterbury Earthquake Recovery Authority and Christchurch City Council. GNS Science excludes to the full extent permitted by law any liability to any person or organisation other than the Canterbury Earthquake Recovery Authority and Christchurch City Council for any loss, damage or expense, direct or indirect, and however caused, whether through negligence or otherwise, resulting from any person or organisation's use of, or reliance on this report.



New Zealand Transverse Mercator Geodetic Datum of New Zealand 2000 17/07/2013



Sourced from NZTopo Database. Crown Copyright Reserved

Annual Risk Yr5



Notes:

These maps should be read in conjunction with supporting technical reports.

Uncoloured areas are those not considered in the risk assessment. It is not implied that in uncoloured areas no risk exists.


File resolution reduced for easier web download.





Maps Produced By





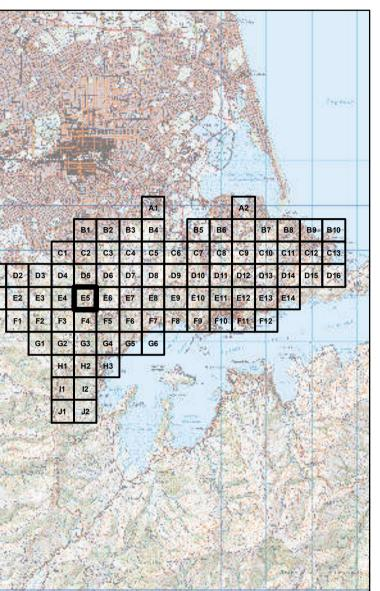
See Map: D5



DISCLAIMER: These data and accompanying reports have been prepared by the Institute of Geological and Nuclear Sciences Limited (GNS Science) exclusively for and under contract to the Canterbury Earthquake Recovery Authority and Christchurch City Council. These data and reports consider the risk associated with geological hazards. As there is always uncertainty inherent within the nature of natural events GNS Science gives no warranties of any kind concerning its assessment and estimates, including accuracy, completeness, timeliness or fitness for purpose and accepts no responsibility for any actions taken based on, or reliance placed on them by any person or organisation other than the Canterbury Earthquake Recovery Authority and Christchurch City Council. GNS Science excludes to the full extent permitted by law any liability to any person or organisation other than the Canterbury Earthquake Recovery Authority and Christchurch City Council for any loss, damage or expense, direct or indirect, and however caused, whether through negligence or otherwise, resulting from any person or organisation's use of, or reliance on this report.



New Zealand Transverse Mercator Geodetic Datum of New Zealand 2000 17/07/2013



Sourced from NZTopo Database. Crown Copyright Reserved

Annual Risk Yr5



Notes:

These maps should be read in conjunction with supporting technical reports.

Uncoloured areas are those not considered in the risk assessment. It is not implied that in uncoloured areas no risk exists.


File resolution reduced for easier web download.





Maps Produced By



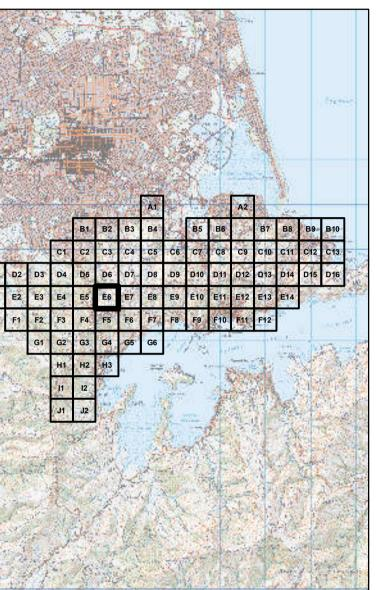


See Map: D6



DISCLAIMER: These data and accompanying reports have been prepared by the Institute of Geological and Nuclear Sciences Limited (GNS Science) exclusively for and under contract to the Canterbury Earthquake Recovery Authority and Christchurch City Council. These data and reports consider the risk associated with geological hazards. As there is always uncertainty inherent within the nature of natural events GNS Science gives no warranties of any kind concerning its assessment and estimates, including accuracy, completeness, timeliness or fitness for purpose and accepts no responsibility for any actions taken based on, or reliance placed on them by any person or organisation other than the Canterbury Earthquake Recovery Authority and Christchurch City Council. GNS Science excludes to the full extent permitted by law any liability to any person or organisation other than the Canterbury Earthquake Recovery Authority and Christchurch City Council for any loss, damage or expense, direct or indirect, and however caused, whether through negligence or otherwise, resulting from any person or organisation's use of, or reliance on this report.

New Zealand Transverse Mercator Geodetic Datum of New Zealand 2000 17/07/2013



Sourced from NZTopo Database. Crown Copyright Reserved

Annual Risk Yr5



Notes:

These maps should be read in conjunction with supporting technical reports.

Uncoloured areas are those not considered in the risk assessment. It is not implied that in uncoloured areas no risk exists.


File resolution reduced for easier web download.






Maps Produced By





See Map: D7

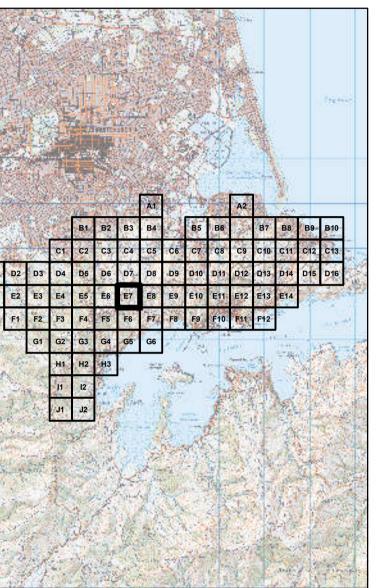


DISCLAIMER: These data and accompanying reports have been prepared by the Institute of Geological and Nuclear Sciences Limited (GNS Science) exclusively for and under contract to the Canterbury Earthquake Recovery Authority and Christchurch City Council. These data and reports consider the risk associated with geological hazards. As there is always uncertainty inherent within the nature of natural events GNS Science gives no warranties of any kind concerning its assessment and estimates, including accuracy, completeness, timeliness or fitness for purpose and accepts no responsibility for any actions taken based on, or reliance placed on them by any person or organisation other than the Canterbury Earthquake Recovery Authority and Christchurch City Council. GNS Science excludes to the full extent permitted by law any liability to any person or organisation other than the Canterbury Earthquake Recovery Authority and Christchurch City Council for any loss, damage or expense, direct or indirect, and however caused, whether through negligence or otherwise, resulting from any person or organisation's use of, or reliance on this report.

See Map: E6



New Zealand Transverse Mercator Geodetic Datum of New Zealand 2000 17/07/2013



Sourced from NZTopo Database. Crown Copyright Reserved

Annual Risk Yr5



Notes:

These maps should be read in conjunction with supporting technical reports.

Uncoloured areas are those not considered in the risk assessment. It is not implied that in uncoloured areas no risk exists.


File resolution reduced for easier web download.






Maps Produced By





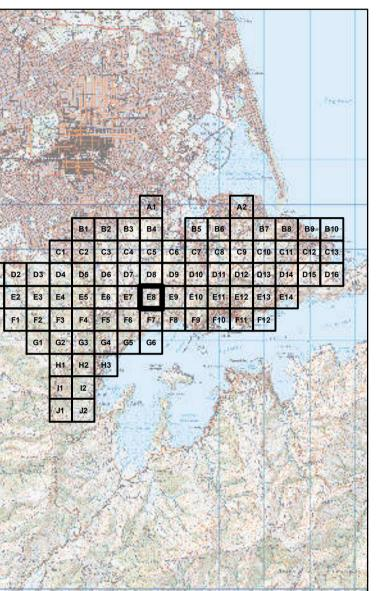
See Map: D8



DISCLAIMER: These data and accompanying reports have been prepared by the Institute of Geological and Nuclear Sciences Limited (GNS Science) exclusively for and under contract to the Canterbury Earthquake Recovery Authority and Christchurch City Council. These data and reports consider the risk associated with geological hazards. As there is always uncertainty inherent within the nature of natural events GNS Science gives no warranties of any kind concerning its assessment and estimates, including accuracy, completeness, timeliness or fitness for purpose and accepts no responsibility for any actions taken based on, or reliance placed on them by any person or organisation other than the Canterbury Earthquake Recovery Authority and Christchurch City Council. GNS Science excludes to the full extent permitted by law any liability to any person or organisation other than the Canterbury Earthquake Recovery Authority and Christchurch City Council for any loss, damage or expense, direct or indirect, and however caused, whether through negligence or otherwise, resulting from any person or organisation's use of, or reliance on this report.



New Zealand Transverse Mercator Geodetic Datum of New Zealand 2000 17/07/2013



Sourced from NZTopo Database. Crown Copyright Reserved

Annual Risk Yr5



Notes:

These maps should be read in conjunction with supporting technical reports.

Uncoloured areas are those not considered in the risk assessment. It is not implied that in uncoloured areas no risk exists.


File resolution reduced for easier web download.



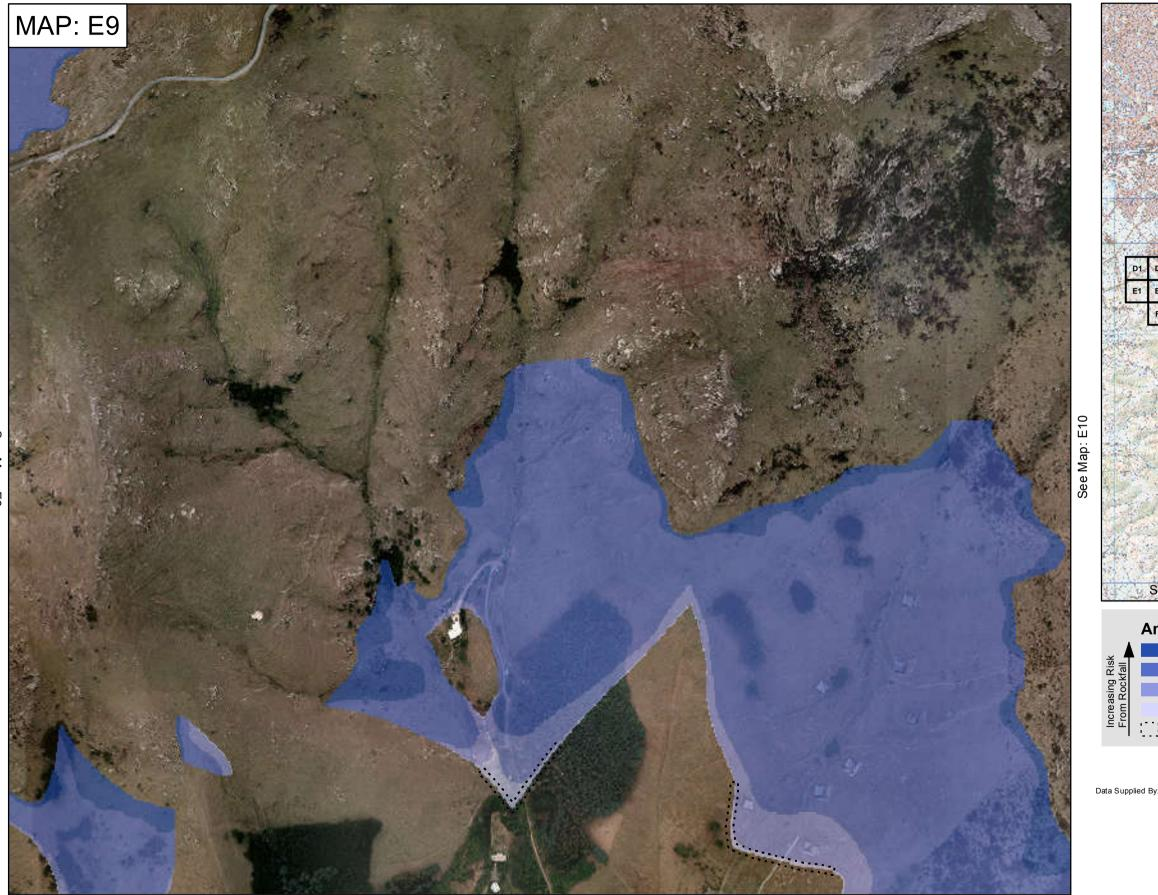


Maps Produced By





See Map: D9

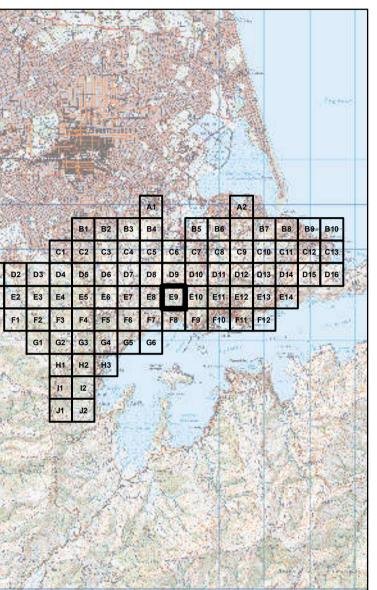


See Map: F8

DISCLAIMER: These data and accompanying reports have been prepared by the Institute of Geological and Nuclear Sciences Limited (GNS Science) exclusively for and under contract to the Canterbury Earthquake Recovery Authority and Christchurch City Council. These data and reports consider the risk associated with geological hazards. As there is always uncertainty inherent within the nature of natural events GNS Science gives no warranties of any kind concerning its assessment and estimates, including accuracy, completeness, timeliness or fitness for purpose and accepts no responsibility for any actions taken based on, or reliance placed on them by any person or organisation other than the Canterbury Earthquake Recovery Authority and Christchurch City Council. GNS Science excludes to the full extent permitted by law any liability to any person or organisation other than the Canterbury Earthquake Recovery Authority and Christchurch City Council for any loss, damage or expense, direct or indirect, and however caused, whether through negligence or otherwise, resulting from any person or organisation's use of, or reliance on this report.



New Zealand Transverse Mercator Geodetic Datum of New Zealand 2000 17/07/2013



Sourced from NZTopo Database. Crown Copyright Reserved

Annual Risk Yr5



Notes:

These maps should be read in conjunction with supporting technical reports.

Uncoloured areas are those not considered in the risk assessment. It is not implied that in uncoloured areas no risk exists.


File resolution reduced for easier web download.



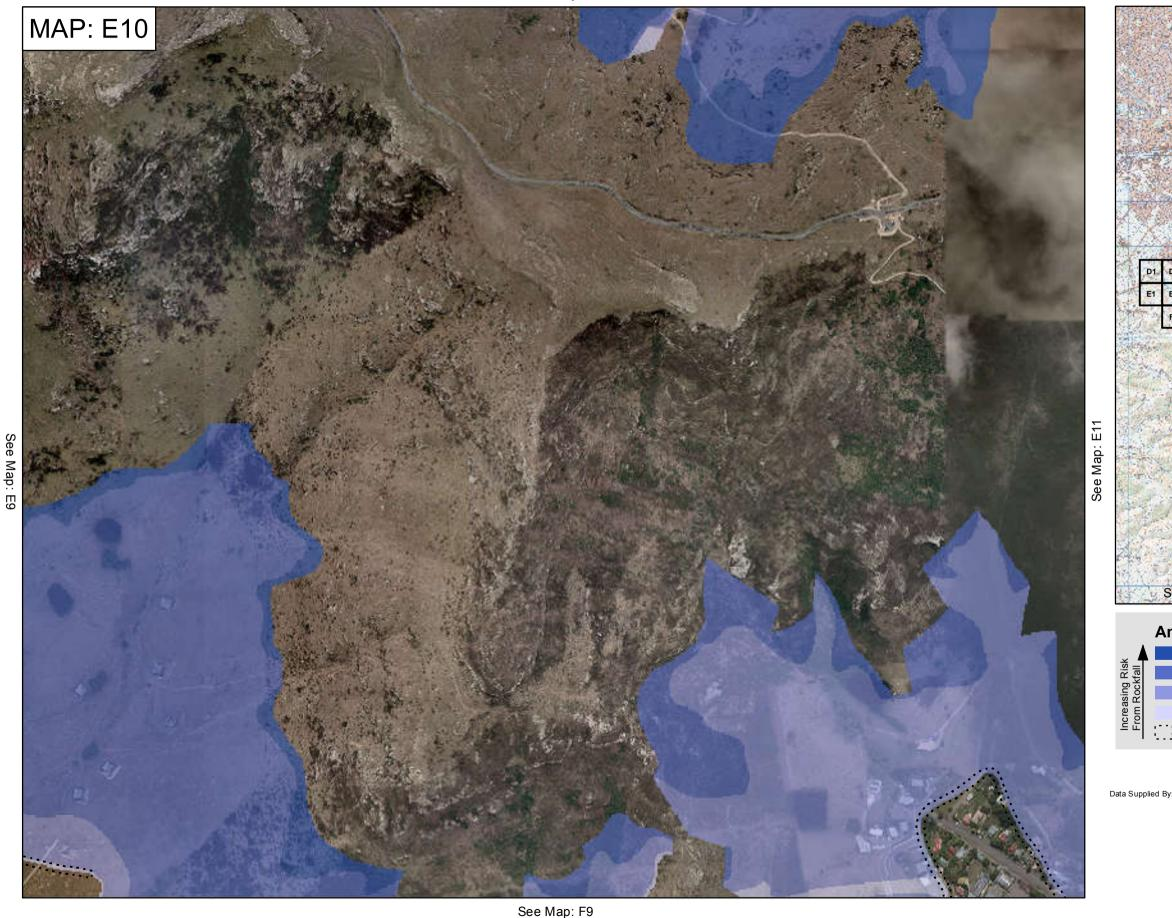


Maps Produced By





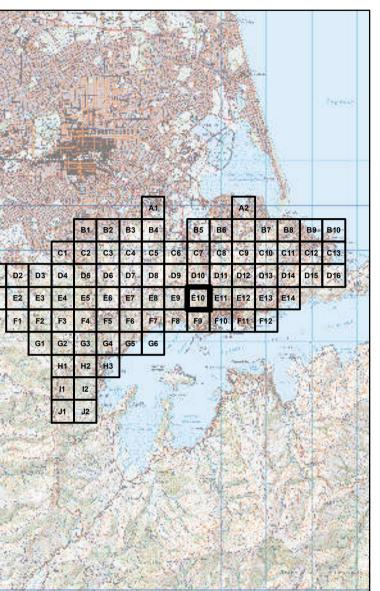
See Map: D10



DISCLAIMER: These data and accompanying reports have been prepared by the Institute of Geological and Nuclear Sciences Limited (GNS Science) exclusively for and under contract to the Canterbury Earthquake Recovery Authority and Christchurch City Council. These data and reports consider the risk associated with geological hazards. As there is always uncertainty inherent within the nature of natural events GNS Science gives no warranties of any kind concerning its assessment and estimates, including accuracy, completeness, timeliness or fitness for purpose and accepts no responsibility for any actions taken based on, or reliance placed on them by any person or organisation other than the Canterbury Earthquake Recovery Authority and Christchurch City Council. GNS Science excludes to the full extent permitted by law any liability to any person or organisation other than the Canterbury Earthquake Recovery Authority and Christchurch City Council for any loss, damage or expense, direct or indirect, and however caused, whether through negligence or otherwise, resulting from any person or organisation's use of, or reliance on this report.



New Zealand Transverse Mercator Geodetic Datum of New Zealand 2000 17/07/2013



Sourced from NZTopo Database. Crown Copyright Reserved

Annual Risk Yr5



Notes:

These maps should be read in conjunction with supporting technical reports.

Uncoloured areas are those not considered in the risk assessment. It is not implied that in uncoloured areas no risk exists.


File resolution reduced for easier web download.





Maps Produced By





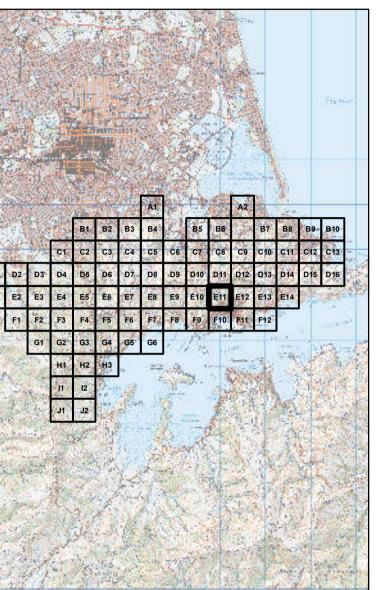
See Map: D11



DISCLAIMER: These data and accompanying reports have been prepared by the Institute of Geological and Nuclear Sciences Limited (GNS Science) exclusively for and under contract to the Canterbury Earthquake Recovery Authority and Christchurch City Council. These data and reports consider the risk associated with geological hazards. As there is always uncertainty inherent within the nature of natural events GNS Science gives no warranties of any kind concerning its assessment and estimates, including accuracy, completeness, timeliness or fitness for purpose and accepts no responsibility for any actions taken based on, or reliance placed on them by any person or organisation other than the Canterbury Earthquake Recovery Authority and Christchurch City Council. GNS Science excludes to the full extent permitted by law any liability to any person or organisation other than the Canterbury Earthquake Recovery Authority and Christchurch City Council for any loss, damage or expense, direct or indirect, and however caused, whether through negligence or otherwise, resulting from any person or organisation's use of, or reliance on this report.



New Zealand Transverse Mercator Geodetic Datum of New Zealand 2000 17/07/2013



Sourced from NZTopo Database. Crown Copyright Reserved

Annual Risk Yr5



Notes:

These maps should be read in conjunction with supporting technical reports.

Uncoloured areas are those not considered in the risk assessment. It is not implied that in uncoloured areas no risk exists.


File resolution reduced for easier web download.





Maps Produced By





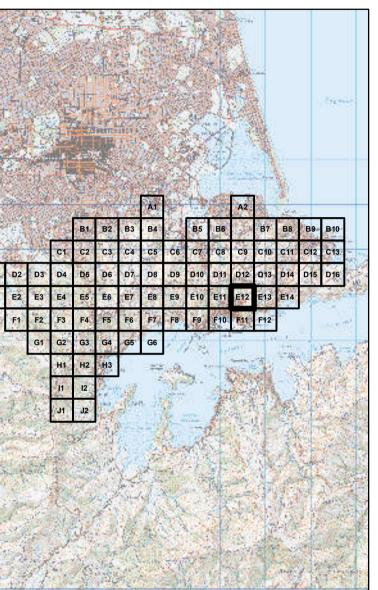
See Map: D12



DISCLAIMER: These data and accompanying reports have been prepared by the Institute of Geological and Nuclear Sciences Limited (GNS Science) exclusively for and under contract to the Canterbury Earthquake Recovery Authority and Christchurch City Council. These data and reports consider the risk associated with geological hazards. As there is always uncertainty inherent within the nature of natural events GNS Science gives no warranties of any kind concerning its assessment and estimates, including accuracy, completeness, timeliness or fitness for purpose and accepts no responsibility for any actions taken based on, or reliance placed on them by any person or organisation other than the Canterbury Earthquake Recovery Authority and Christchurch City Council. GNS Science excludes to the full extent permitted by law any liability to any person or organisation other than the Canterbury Earthquake Recovery Authority and Christchurch City Council for any loss, damage or expense, direct or indirect, and however caused, whether through negligence or otherwise, resulting from any person or organisation's use of, or reliance on this report.



New Zealand Transverse Mercator Geodetic Datum of New Zealand 2000 17/07/2013



Sourced from NZTopo Database. Crown Copyright Reserved

Annual Risk Yr5



Notes:

These maps should be read in conjunction with supporting technical reports.

Uncoloured areas are those not considered in the risk assessment. It is not implied that in uncoloured areas no risk exists.


File resolution reduced for easier web download.



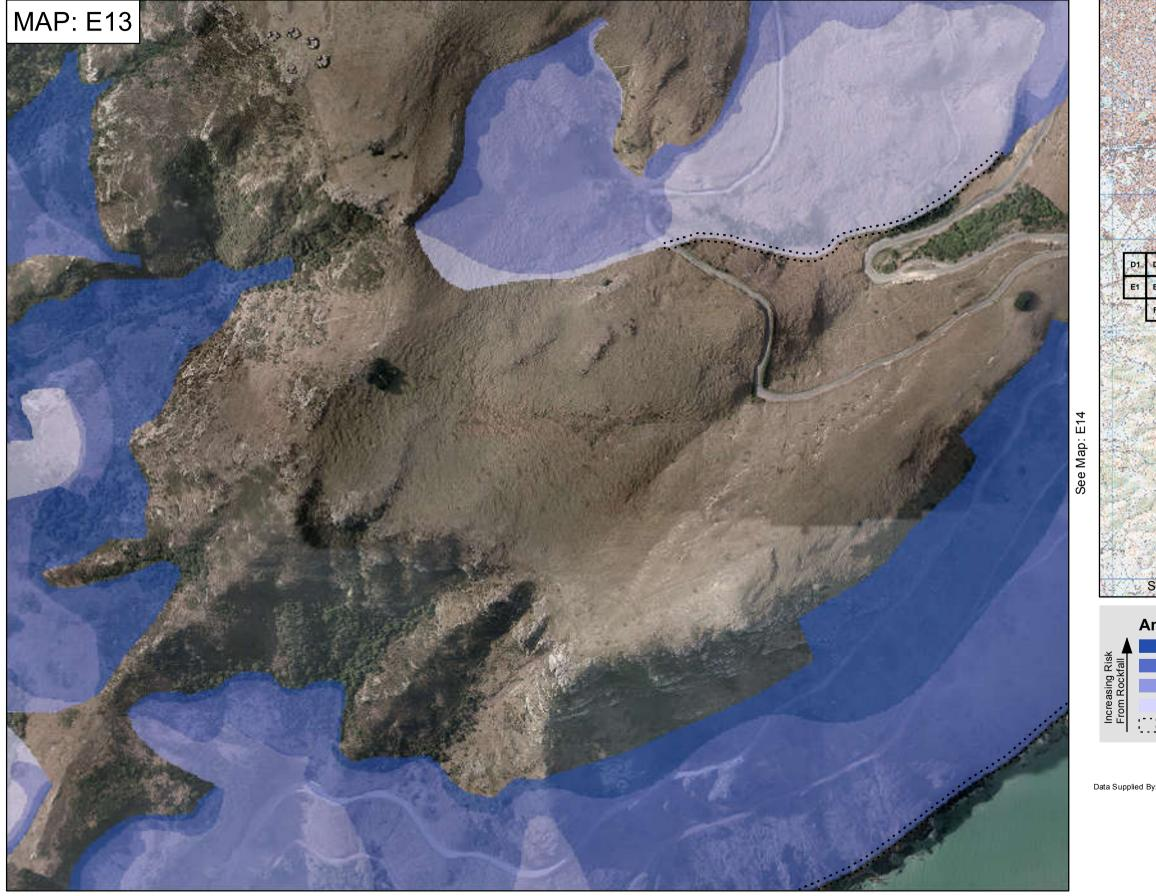


Maps Produced By





See Map: D13

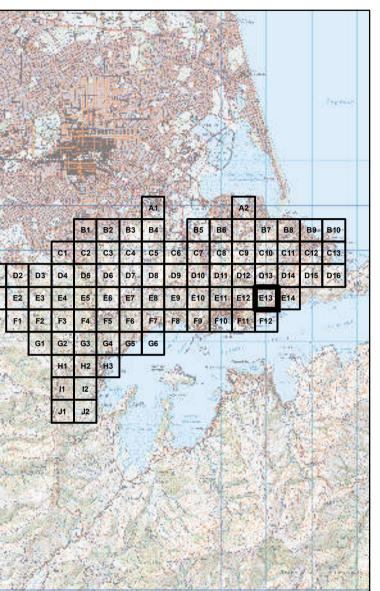


DISCLAIMER: These data and accompanying reports have been prepared by the Institute of Geological and Nuclear Sciences Limited (GNS Science) exclusively for and under contract to the Canterbury Earthquake Recovery Authority and Christchurch City Council. These data and reports consider the risk associated with geological hazards. As there is always uncertainty inherent within the nature of natural events GNS Science gives no warranties of any kind concerning its assessment and estimates, including accuracy, completeness, timeliness or fitness for purpose and accepts no responsibility for any actions taken based on, or reliance placed on them by any person or organisation other than the Canterbury Earthquake Recovery Authority and Christchurch City Council. GNS Science excludes to the full extent permitted by law any liability to any person or organisation other than the Canterbury Earthquake Recovery Authority and Christchurch City Council for any loss, damage or expense, direct or indirect, and however caused, whether through negligence or otherwise, resulting from any person or organisation's use of, or reliance on this report.

See Map: F12



New Zealand Transverse Mercator Geodetic Datum of New Zealand 2000 17/07/2013



Sourced from NZTopo Database. Crown Copyright Reserved

Annual Risk Yr5



Notes:

These maps should be read in conjunction with supporting technical reports.

Uncoloured areas are those not considered in the risk assessment. It is not implied that in uncoloured areas no risk exists.


File resolution reduced for easier web download.



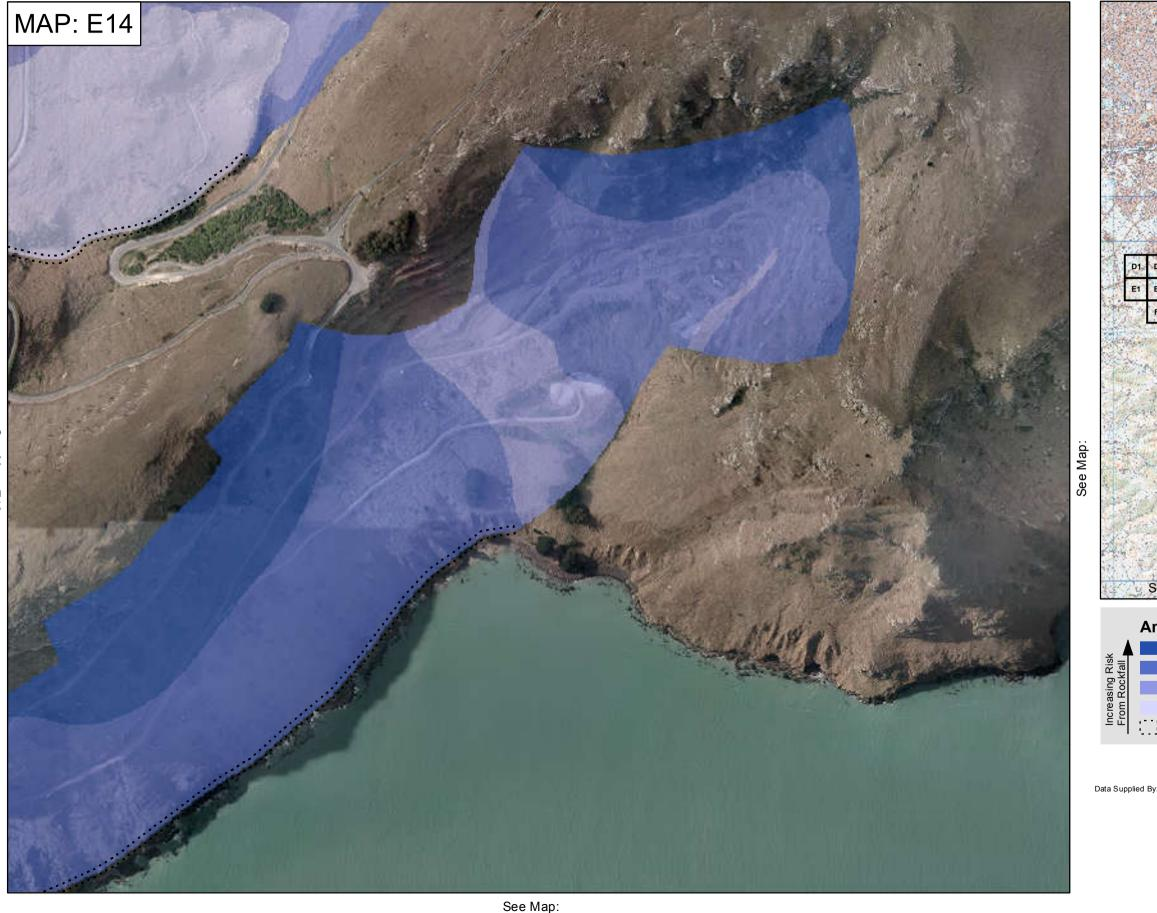


Maps Produced By





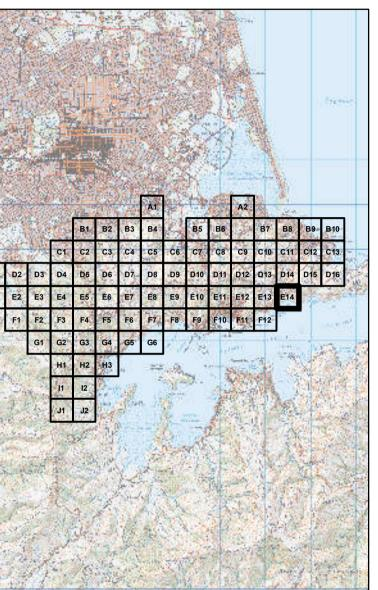
See Map: D14



DISCLAIMER: These data and accompanying reports have been prepared by the Institute of Geological and Nuclear Sciences Limited (GNS Science) exclusively for and under contract to the Canterbury Earthquake Recovery Authority and Christchurch City Council. These data and reports consider the risk associated with geological hazards. As there is always uncertainty inherent within the nature of natural events GNS Science gives no warranties of any kind concerning its assessment and estimates, including accuracy, completeness, timeliness or fitness for purpose and accepts no responsibility for any actions taken based on, or reliance placed on them by any person or organisation other than the Canterbury Earthquake Recovery Authority and Christchurch City Council. GNS Science excludes to the full extent permitted by law any liability to any person or organisation other than the Canterbury Earthquake Recovery Authority and Christchurch City Council for any loss, damage or expense, direct or indirect, and however caused, whether through negligence or otherwise, resulting from any person or organisation's use of, or reliance on this report.



New Zealand Transverse Mercator Geodetic Datum of New Zealand 2000 17/07/2013



Sourced from NZTopo Database. Crown Copyright Reserved

Annual Risk Yr5



Notes:

These maps should be read in conjunction with supporting technical reports.

Uncoloured areas are those not considered in the risk assessment. It is not implied that in uncoloured areas no risk exists.


File resolution reduced for easier web download.





Maps Produced By





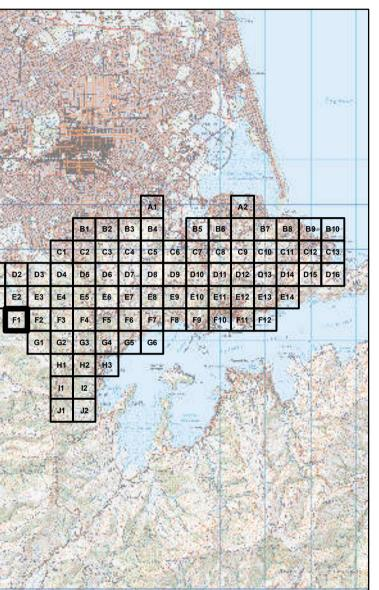
See Map: E2



DISCLAIMER: These data and accompanying reports have been prepared by the Institute of Geological and Nuclear Sciences Limited (GNS Science) exclusively for and under contract to the Canterbury Earthquake Recovery Authority and Christchurch City Council. These data and reports consider the risk associated with geological hazards. As there is always uncertainty inherent within the nature of natural events GNS Science gives no warranties of any kind concerning its assessment and estimates, including accuracy, completeness, timeliness or fitness for purpose and accepts no responsibility for any actions taken based on, or reliance placed on them by any person or organisation other than the Canterbury Earthquake Recovery Authority and Christchurch City Council. GNS Science excludes to the full extent permitted by law any liability to any person or organisation other than the Canterbury Earthquake Recovery Authority and Christchurch City Council for any loss, damage or expense, direct or indirect, and however caused, whether through negligence or otherwise, resulting from any person or organisation's use of, or reliance on this report.



New Zealand Transverse Mercator Geodetic Datum of New Zealand 2000 17/07/2013



Sourced from NZTopo Database. Crown Copyright Reserved

Annual Risk Yr5



Notes:

These maps should be read in conjunction with supporting technical reports.

Uncoloured areas are those not considered in the risk assessment. It is not implied that in uncoloured areas no risk exists.


File resolution reduced for easier web download.





Maps Produced By





See Map: E3

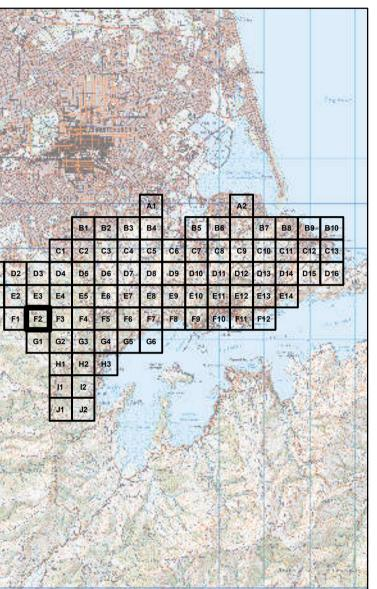


See Map: G1

DISCLAIMER: These data and accompanying reports have been prepared by the Institute of Geological and Nuclear Sciences Limited (GNS Science) exclusively for and under contract to the Canterbury Earthquake Recovery Authority and Christchurch City Council. These data and reports consider the risk associated with geological hazards. As there is always uncertainty inherent within the nature of natural events GNS Science gives no warranties of any kind concerning its assessment and estimates, including accuracy, completeness, timeliness or fitness for purpose and accepts no responsibility for any actions taken based on, or reliance placed on them by any person or organisation other than the Canterbury Earthquake Recovery Authority and Christchurch City Council. GNS Science excludes to the full extent permitted by law any liability to any person or organisation other than the Canterbury Earthquake Recovery Authority and Christchurch City Council for any loss, damage or expense, direct or indirect, and however caused, whether through negligence or otherwise, resulting from any person or organisation's use of, or reliance on this report.



New Zealand Transverse Mercator Geodetic Datum of New Zealand 2000 17/07/2013



Sourced from NZTopo Database. Crown Copyright Reserved

Annual Risk Yr5



Notes:

These maps should be read in conjunction with supporting technical reports.

Uncoloured areas are those not considered in the risk assessment. It is not implied that in uncoloured areas no risk exists.


File resolution reduced for easier web download.





Maps Produced By





See Map: E4

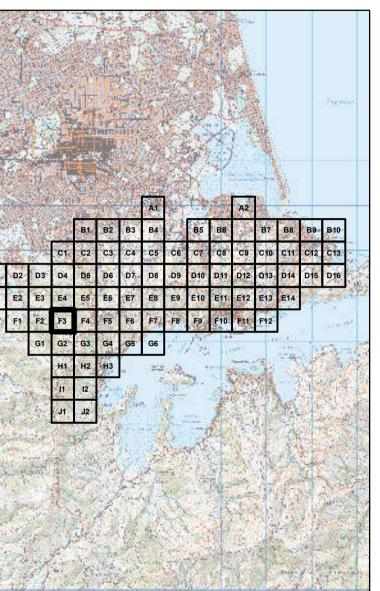


DISCLAIMER: These data and accompanying reports have been prepared by the Institute of Geological and Nuclear Sciences Limited (GNS Science) exclusively for and under contract to the Canterbury Earthquake Recovery Authority and Christchurch City Council. These data and reports consider the risk associated with geological hazards. As there is always uncertainty inherent within the nature of natural events GNS Science gives no warranties of any kind concerning its assessment and estimates, including accuracy, completeness, timeliness or fitness for purpose and accepts no responsibility for any actions taken based on, or reliance placed on them by any person or organisation other than the Canterbury Earthquake Recovery Authority and Christchurch City Council. GNS Science excludes to the full extent permitted by law any liability to any person or organisation other than the Canterbury Earthquake Recovery Authority and Christchurch City Council for any loss, damage or expense, direct or indirect, and however caused, whether through negligence or otherwise, resulting from any person or organisation's use of, or reliance on this report.

See Map: F2



New Zealand Transverse Mercator Geodetic Datum of New Zealand 2000 17/07/2013



Sourced from NZTopo Database. Crown Copyright Reserved

Annual Risk Yr5



Notes:

These maps should be read in conjunction with supporting technical reports.

Uncoloured areas are those not considered in the risk assessment. It is not implied that in uncoloured areas no risk exists.


File resolution reduced for easier web download.



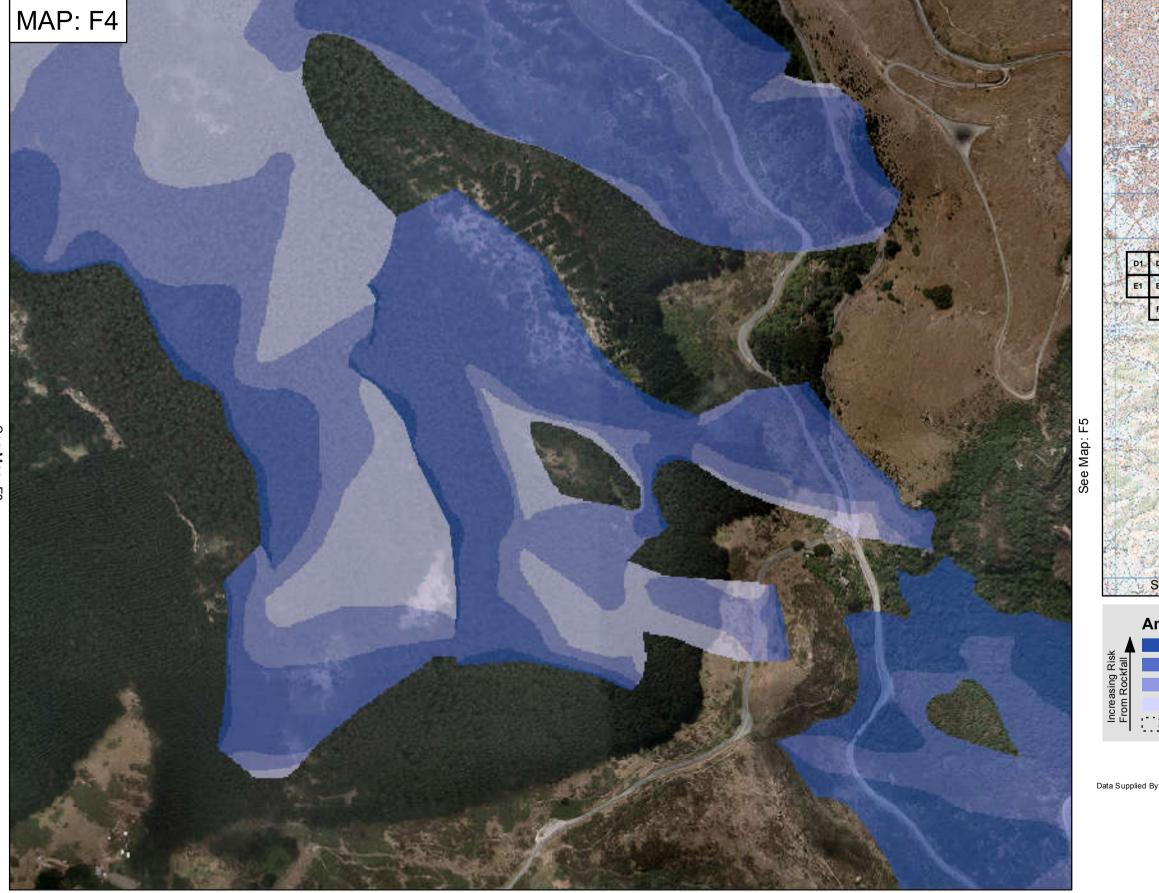


Maps Produced By





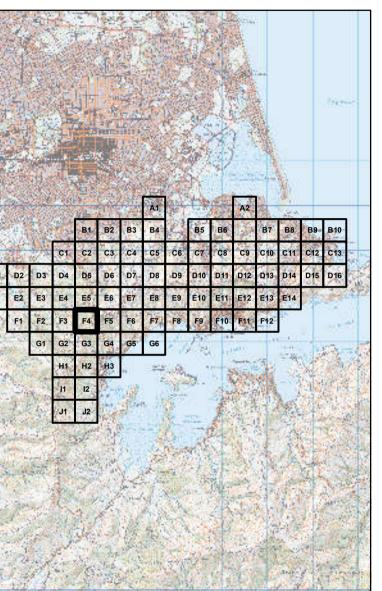
See Map: E5



DISCLAIMER: These data and accompanying reports have been prepared by the Institute of Geological and Nuclear Sciences Limited (GNS Science) exclusively for and under contract to the Canterbury Earthquake Recovery Authority and Christchurch City Council. These data and reports consider the risk associated with geological hazards. As there is always uncertainty inherent within the nature of natural events GNS Science gives no warranties of any kind concerning its assessment and estimates, including accuracy, completeness, timeliness or fitness for purpose and accepts no responsibility for any actions taken based on, or reliance placed on them by any person or organisation other than the Canterbury Earthquake Recovery Authority and Christchurch City Council. GNS Science excludes to the full extent permitted by law any liability to any person or organisation other than the Canterbury Earthquake Recovery Authority and Christchurch City Council for any loss, damage or expense, direct or indirect, and however caused, whether through negligence or otherwise, resulting from any person or organisation's use of, or reliance on this report.



New Zealand Transverse Mercator Geodetic Datum of New Zealand 2000 17/07/2013



Sourced from NZTopo Database. Crown Copyright Reserved

Annual Risk Yr5



Notes:

These maps should be read in conjunction with supporting technical reports.

Uncoloured areas are those not considered in the risk assessment. It is not implied that in uncoloured areas no risk exists.


File resolution reduced for easier web download.



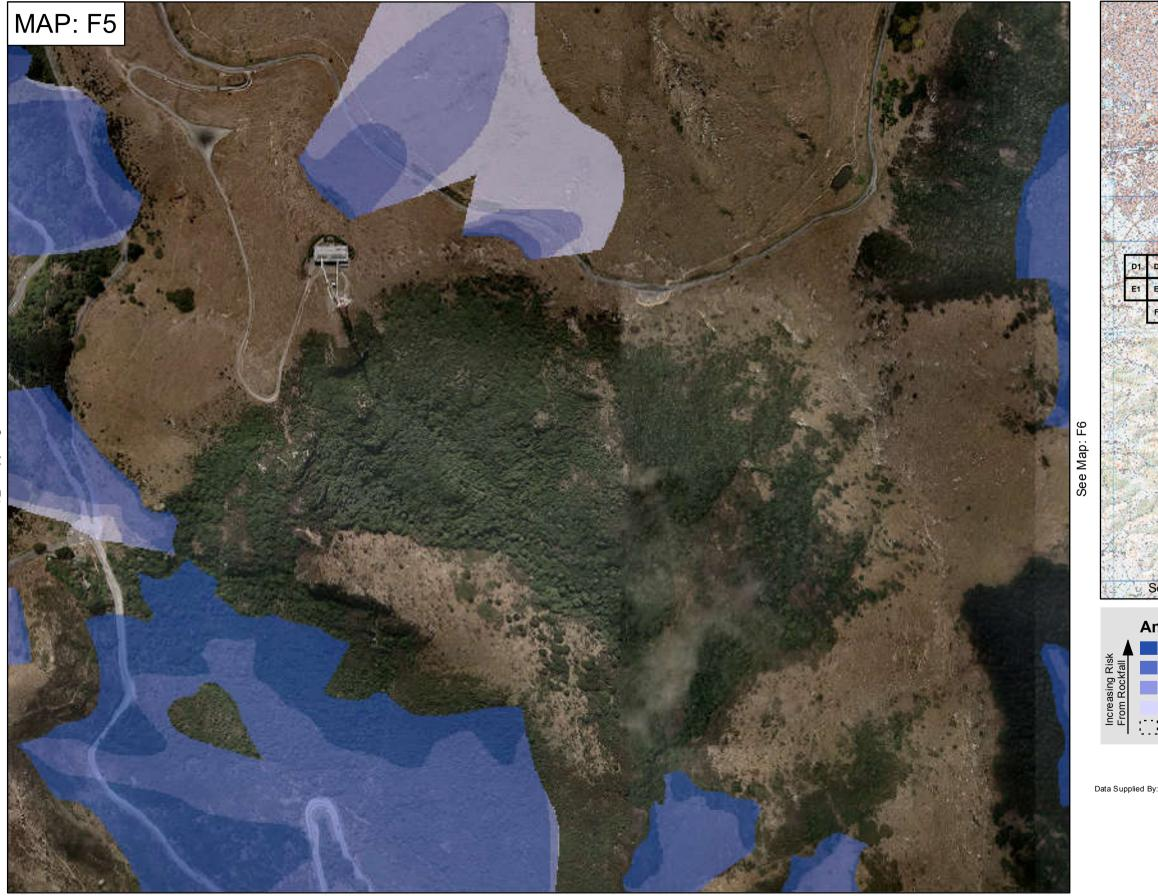


Maps Produced By



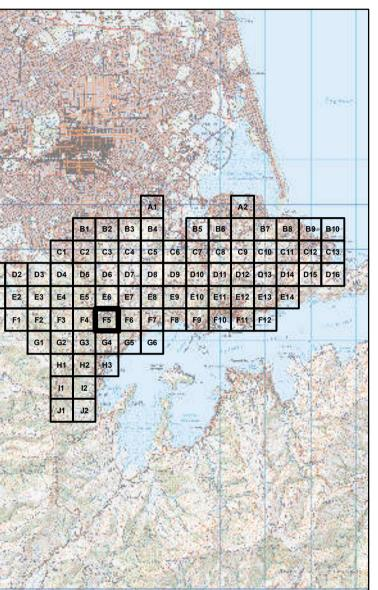


See Map: E6



DISCLAIMER: These data and accompanying reports have been prepared by the Institute of Geological and Nuclear Sciences Limited (GNS Science) exclusively for and under contract to the Canterbury Earthquake Recovery Authority and Christchurch City Council. These data and reports consider the risk associated with geological hazards. As there is always uncertainty inherent within the nature of natural events GNS Science gives no warranties of any kind concerning its assessment and estimates, including accuracy, completeness, timeliness or fitness for purpose and accepts no responsibility for any actions taken based on, or reliance placed on them by any person or organisation other than the Canterbury Earthquake Recovery Authority and Christchurch City Council. GNS Science excludes to the full extent permitted by law any liability to any person or organisation other than the Canterbury Earthquake Recovery Authority and Christchurch City Council for any loss, damage or expense, direct or indirect, and however caused, whether through negligence or otherwise, resulting from any person or organisation's use of, or reliance on this report.

New Zealand Transverse Mercator Geodetic Datum of New Zealand 2000 17/07/2013



Sourced from NZTopo Database. Crown Copyright Reserved

Annual Risk Yr5



Notes:

These maps should be read in conjunction with supporting technical reports.

Uncoloured areas are those not considered in the risk assessment. It is not implied that in uncoloured areas no risk exists.


File resolution reduced for easier web download.





Maps Produced By



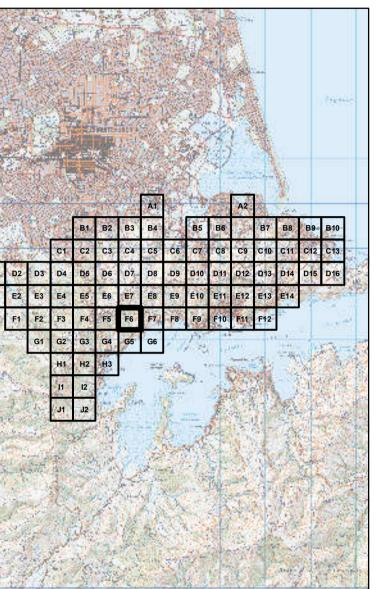


See Map: E7



DISCLAIMER: These data and accompanying reports have been prepared by the Institute of Geological and Nuclear Sciences Limited (GNS Science) exclusively for and under contract to the Canterbury Earthquake Recovery Authority and Christchurch City Council. These data and reports consider the risk associated with geological hazards. As there is always uncertainty inherent within the nature of natural events GNS Science gives no warranties of any kind concerning its assessment and estimates, including accuracy, completeness, timeliness or fitness for purpose and accepts no responsibility for any actions taken based on, or reliance placed on them by any person or organisation other than the Canterbury Earthquake Recovery Authority and Christchurch City Council. GNS Science excludes to the full extent permitted by law any liability to any person or organisation other than the Canterbury Earthquake Recovery Authority and Christchurch City Council for any loss, damage or expense, direct or indirect, and however caused, whether through negligence or otherwise, resulting from any person or organisation's use of, or reliance on this report.

New Zealand Transverse Mercator Geodetic Datum of New Zealand 2000 17/07/2013



Sourced from NZTopo Database. Crown Copyright Reserved

Annual Risk Yr5



Notes:

These maps should be read in conjunction with supporting technical reports.

Uncoloured areas are those not considered in the risk assessment. It is not implied that in uncoloured areas no risk exists.


File resolution reduced for easier web download.



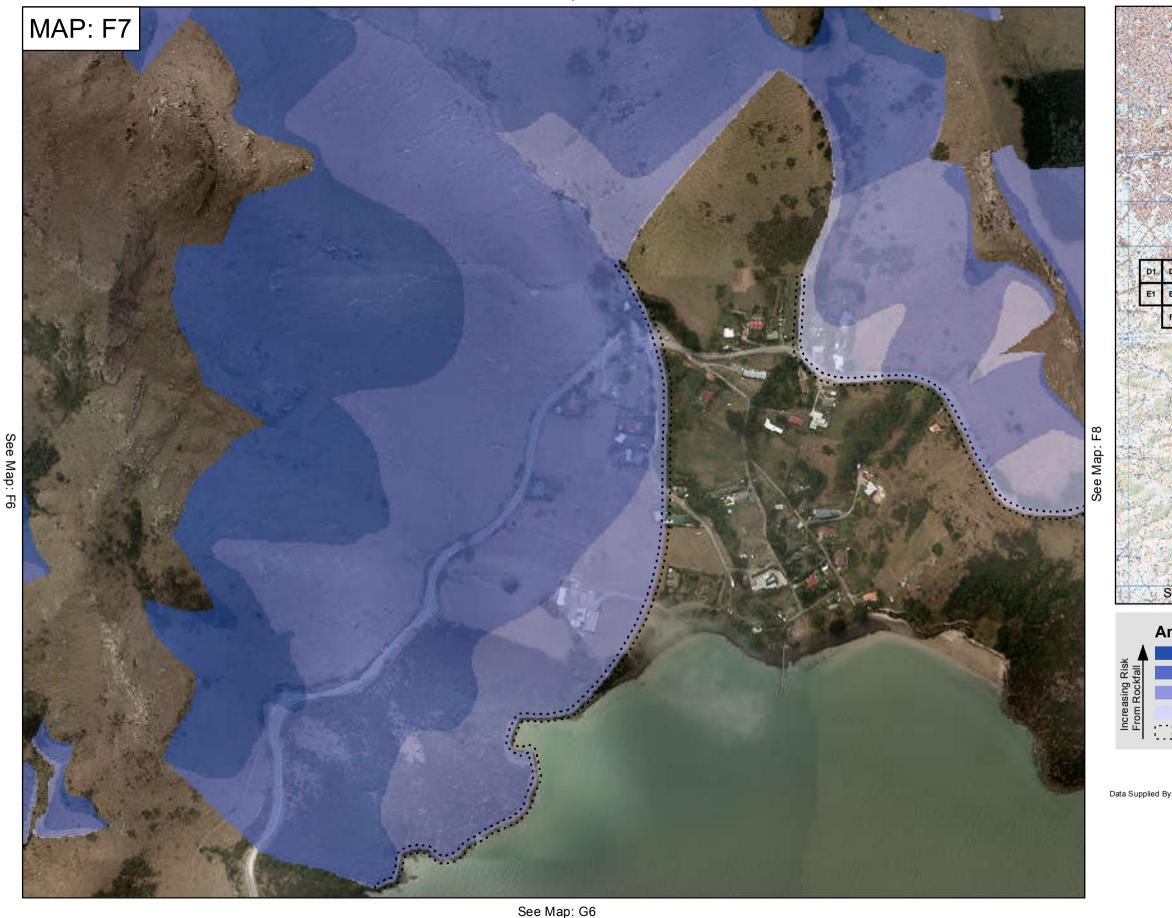


Maps Produced By



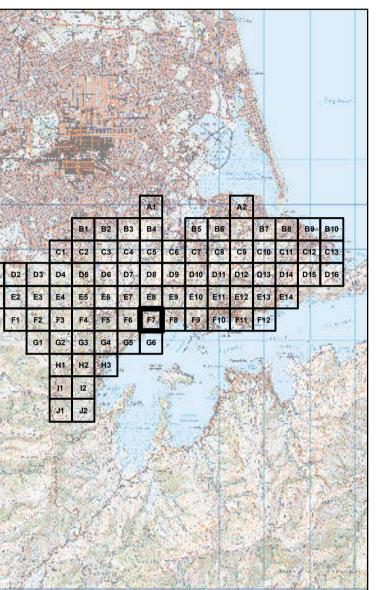


See Map: E8





New Zealand Transverse Mercator Geodetic Datum of New Zealand 2000 17/07/2013



Sourced from NZTopo Database. Crown Copyright Reserved

Annual Risk Yr5



Notes:

These maps should be read in conjunction with supporting technical reports.

Uncoloured areas are those not considered in the risk assessment. It is not implied that in uncoloured areas no risk exists.


File resolution reduced for easier web download.





Maps Produced By





See Map: E9




DISCLAIMER: These data and accompanying reports have been prepared by the Institute of Geological and Nuclear Sciences Limited (GNS Science) exclusively for and under contract to the Canterbury Earthquake Recovery Authority and Christchurch City Council. These data and reports consider the risk associated with geological hazards. As there is always uncertainty inherent within the nature of natural events GNS Science gives no warranties of any kind concerning its assessment and estimates, including accuracy, completeness, timeliness or fitness for purpose and accepts no responsibility for any actions taken based on, or reliance placed on them by any person or organisation other than the Canterbury Earthquake Recovery Authority and Christchurch City Council. GNS Science excludes to the full extent permitted by law any liability to any person or organisation other than the Canterbury Earthquake Recovery Authority and Christchurch City Council for any loss, damage or expense, direct or indirect, and however caused, whether through negligence or otherwise, resulting from any person or organisation's use of, or reliance on this report.



New Zealand Transverse Mercator Geodetic Datum of New Zealand 2000 17/07/2013

is not implied that in uncoloured areas



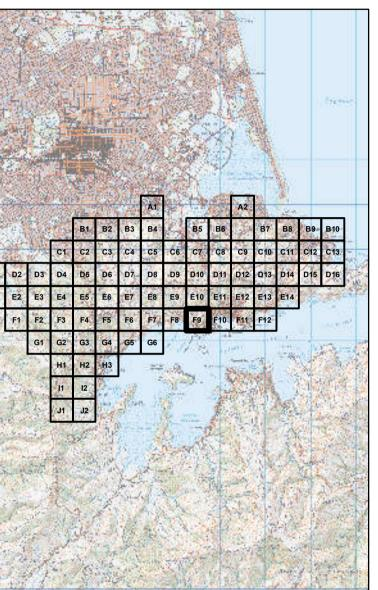
See Map: E10



DISCLAIMER: These data and accompanying reports have been prepared by the Institute of Geological and Nuclear Sciences Limited (GNS Science) exclusively for and under contract to the Canterbury Earthquake Recovery Authority and Christchurch City Council. These data and reports consider the risk associated with geological hazards. As there is always uncertainty inherent within the nature of natural events GNS Science gives no warranties of any kind concerning its assessment and estimates, including accuracy, completeness, timeliness or fitness for purpose and accepts no responsibility for any actions taken based on, or reliance placed on them by any person or organisation other than the Canterbury Earthquake Recovery Authority and Christchurch City Council. GNS Science excludes to the full extent permitted by law any liability to any person or organisation other than the Canterbury Earthquake Recovery Authority and Christchurch City Council for any loss, damage or expense, direct or indirect, and however caused, whether through negligence or otherwise, resulting from any person or organisation's use of, or reliance on this report.



New Zealand Transverse Mercator Geodetic Datum of New Zealand 2000 17/07/2013



Sourced from NZTopo Database. Crown Copyright Reserved

Annual Risk Yr5




Notes:

These maps should be read in conjunction with supporting technical reports.

Uncoloured areas are those not considered in the risk assessment. It is not implied that in uncoloured areas no risk exists.


File resolution reduced for easier web download.





Maps Produced By





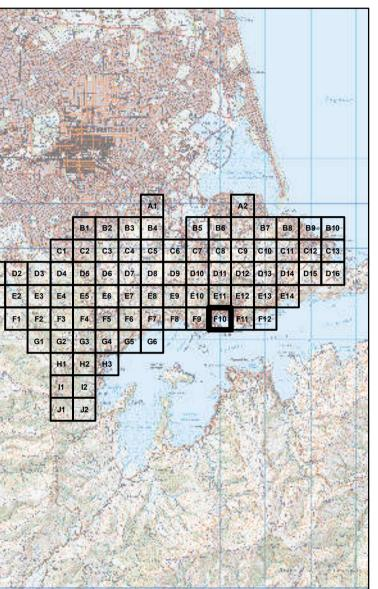
See Map: E11



DISCLAIMER: These data and accompanying reports have been prepared by the Institute of Geological and Nuclear Sciences Limited (GNS Science) exclusively for and under contract to the Canterbury Earthquake Recovery Authority and Christchurch City Council. These data and reports consider the risk associated with geological hazards. As there is always uncertainty inherent within the nature of natural events GNS Science gives no warranties of any kind concerning its assessment and estimates, including accuracy, completeness, timeliness or fitness for purpose and accepts no responsibility for any actions taken based on, or reliance placed on them by any person or organisation other than the Canterbury Earthquake Recovery Authority and Christchurch City Council. GNS Science excludes to the full extent permitted by law any liability to any person or organisation other than the Canterbury Earthquake Recovery Authority and Christchurch City Council for any loss, damage or expense, direct or indirect, and however caused, whether through negligence or otherwise, resulting from any person or organisation's use of, or reliance on this report.

See Map: F9

New Zealand Transverse Mercator Geodetic Datum of New Zealand 2000 17/07/2013



Sourced from NZTopo Database. Crown Copyright Reserved

Annual Risk Yr5



Notes:

These maps should be read in conjunction with supporting technical reports.

Uncoloured areas are those not considered in the risk assessment. It is not implied that in uncoloured areas no risk exists.


File resolution reduced for easier web download.





Maps Produced By





See Map: E12



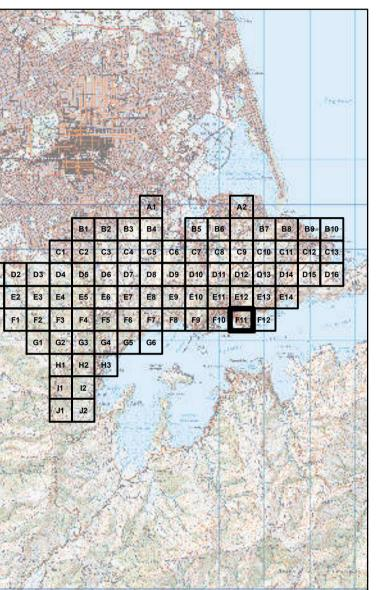
See Map:

DISCLAIMER: These data and accompanying reports have been prepared by the Institute of Geological and Nuclear Sciences Limited (GNS Science) exclusively for and under contract to the Canterbury Earthquake Recovery Authority and Christchurch City Council. These data and reports consider the risk associated with geological hazards. As there is always uncertainty inherent within the nature of natural events GNS Science gives no warranties of any kind concerning its assessment and estimates, including accuracy, completeness, timeliness or fitness for purpose and accepts no responsibility for any actions taken based on, or reliance placed on them by any person or organisation other than the Canterbury Earthquake Recovery Authority and Christchurch City Council. GNS Science excludes to the full extent permitted by law any liability to any person or organisation other than the Canterbury Earthquake Recovery Authority and Christchurch City Council for any loss, damage or expense, direct or indirect, and however caused, whether through negligence or otherwise, resulting from any person or organisation's use of, or reliance on this report.

See Map: F10



New Zealand Transverse Mercator Geodetic Datum of New Zealand 2000 17/07/2013



Sourced from NZTopo Database. Crown Copyright Reserved

Annual Risk Yr5



Notes:

These maps should be read in conjunction with supporting technical reports.

Uncoloured areas are those not considered in the risk assessment. It is not implied that in uncoloured areas no risk exists.


File resolution reduced for easier web download.





Maps Produced By





See Map: E13

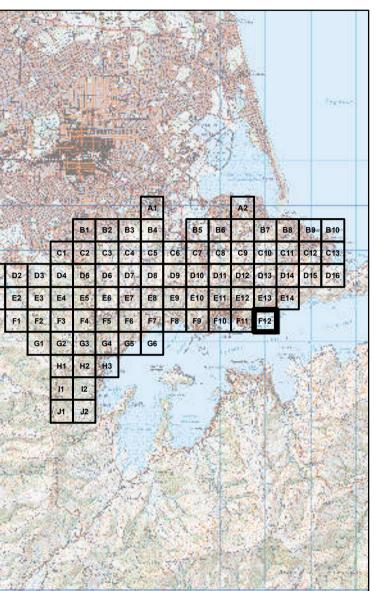


DISCLAIMER: These data and accompanying reports have been prepared by the Institute of Geological and Nuclear Sciences Limited (GNS Science) exclusively for and under contract to the Canterbury Earthquake Recovery Authority and Christchurch City Council. These data and reports consider the risk associated with geological hazards. As there is always uncertainty inherent within the nature of natural events GNS Science gives no warranties of any kind concerning its assessment and estimates, including accuracy, completeness, timeliness or fitness for purpose and accepts no responsibility for any actions taken based on, or reliance placed on them by any person or organisation other than the Canterbury Earthquake Recovery Authority and Christchurch City Council. GNS Science excludes to the full extent permitted by law any liability to any person or organisation other than the Canterbury Earthquake Recovery Authority and Christchurch City Council for any loss, damage or expense, direct or indirect, and however caused, whether through negligence or otherwise, resulting from any person or organisation's use of, or reliance on this report.



Man Produced

New Zealand Transverse Mercator Geodetic Datum of New Zealand 2000 17/07/2013



Sourced from NZTopo Database. Crown Copyright Reserved

Annual Risk Yr5



Notes:

These maps should be read in conjunction with supporting technical reports.

Uncoloured areas are those not considered in the risk assessment. It is not implied that in uncoloured areas no risk exists.


File resolution reduced for easier web download.





Maps Produced By





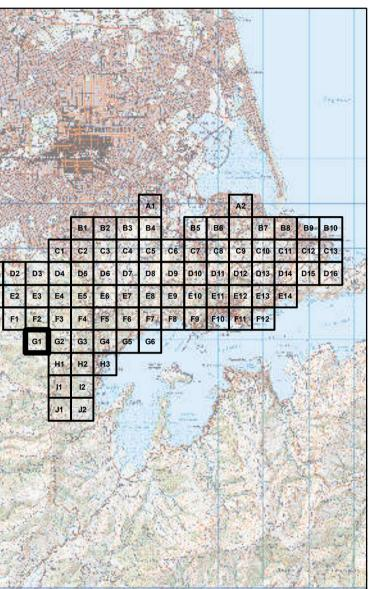
See Map: F2



DISCLAIMER: These data and accompanying reports have been prepared by the Institute of Geological and Nuclear Sciences Limited (GNS Science) exclusively for and under contract to the Canterbury Earthquake Recovery Authority and Christchurch City Council. These data and reports consider the risk associated with geological hazards. As there is always uncertainty inherent within the nature of natural events GNS Science gives no warranties of any kind concerning its assessment and estimates, including accuracy, completeness, timeliness or fitness for purpose and accepts no responsibility for any actions taken based on, or reliance placed on them by any person or organisation other than the Canterbury Earthquake Recovery Authority and Christchurch City Council. GNS Science excludes to the full extent permitted by law any liability to any person or organisation other than the Canterbury Earthquake Recovery Authority and Christchurch City Council for any loss, damage or expense, direct or indirect, and however caused, whether through negligence or otherwise, resulting from any person or organisation's use of, or reliance on this report.



New Zealand Transverse Mercator Geodetic Datum of New Zealand 2000 17/07/2013



Sourced from NZTopo Database. Crown Copyright Reserved

Annual Risk Yr5



Notes:

These maps should be read in conjunction with supporting technical reports.

Uncoloured areas are those not considered in the risk assessment. It is not implied that in uncoloured areas no risk exists.


File resolution reduced for easier web download.



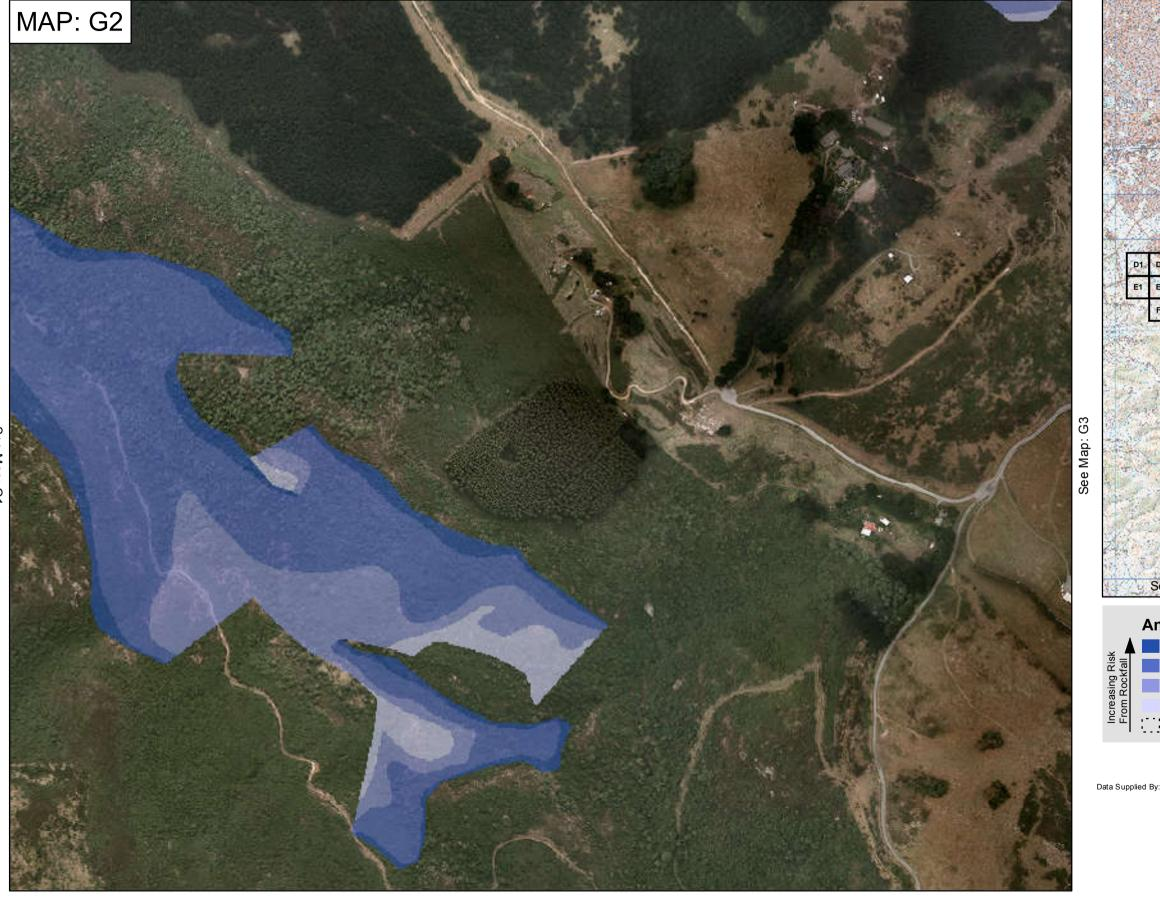


Maps Produced By





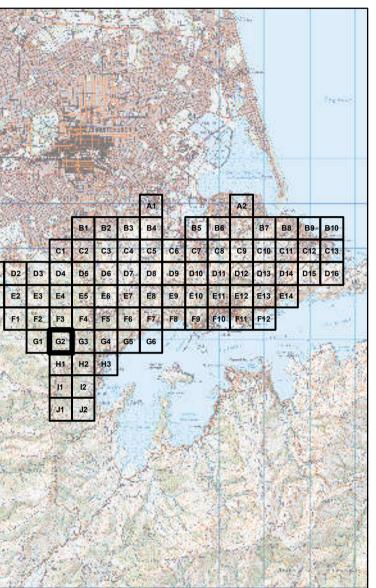
See Map: F3



DISCLAIMER: These data and accompanying reports have been prepared by the Institute of Geological and Nuclear Sciences Limited (GNS Science) exclusively for and under contract to the Canterbury Earthquake Recovery Authority and Christchurch City Council. These data and reports consider the risk associated with geological hazards. As there is always uncertainty inherent within the nature of natural events GNS Science gives no warranties of any kind concerning its assessment and estimates, including accuracy, completeness, timeliness or fitness for purpose and accepts no responsibility for any actions taken based on, or reliance placed on them by any person or organisation other than the Canterbury Earthquake Recovery Authority and Christchurch City Council. GNS Science excludes to the full extent permitted by law any liability to any person or organisation other than the Canterbury Earthquake Recovery Authority and Christchurch City Council for any loss, damage or expense, direct or indirect, and however caused, whether through negligence or otherwise, resulting from any person or organisation's use of, or reliance on this report.



New Zealand Transverse Mercator Geodetic Datum of New Zealand 2000 17/07/2013



Sourced from NZTopo Database. Crown Copyright Reserved

Annual Risk Yr5



Notes:

These maps should be read in conjunction with supporting technical reports.

Uncoloured areas are those not considered in the risk assessment. It is not implied that in uncoloured areas no risk exists.


File resolution reduced for easier web download.



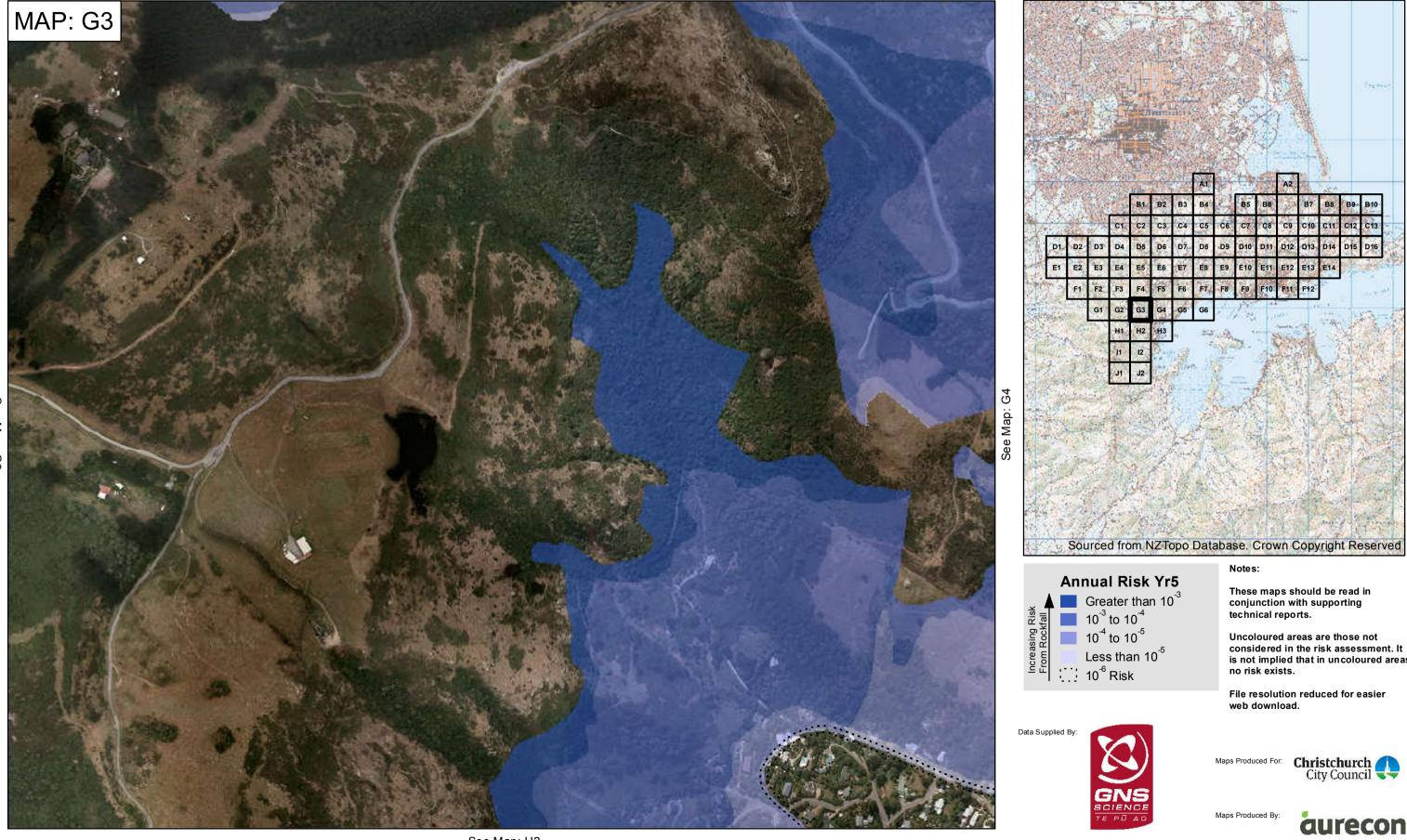


Maps Produced By





See Map: F4




DISCLAIMER: These data and accompanying reports have been prepared by the Institute of Geological and Nuclear Sciences Limited (GNS Science) exclusively for and under contract to the Canterbury Earthquake Recovery Authority and Christchurch City Council. These data and reports consider the risk associated with geological hazards. As there is always uncertainty inherent within the nature of natural events GNS Science gives no warranties of any kind concerning its assessment and estimates, including accuracy, completeness, timeliness or fitness for purpose and accepts no responsibility for any actions taken based on, or reliance placed on them by any person or organisation other than the Canterbury Earthquake Recovery Authority and Christchurch City Council. GNS Science excludes to the full extent permitted by law any liability to any person or organisation other than the Canterbury Earthquake Recovery Authority and Christchurch City Council for any loss, damage or expense, direct or indirect, and however caused, whether through negligence or otherwise, resulting from any person or organisation's use of, or reliance on this report.

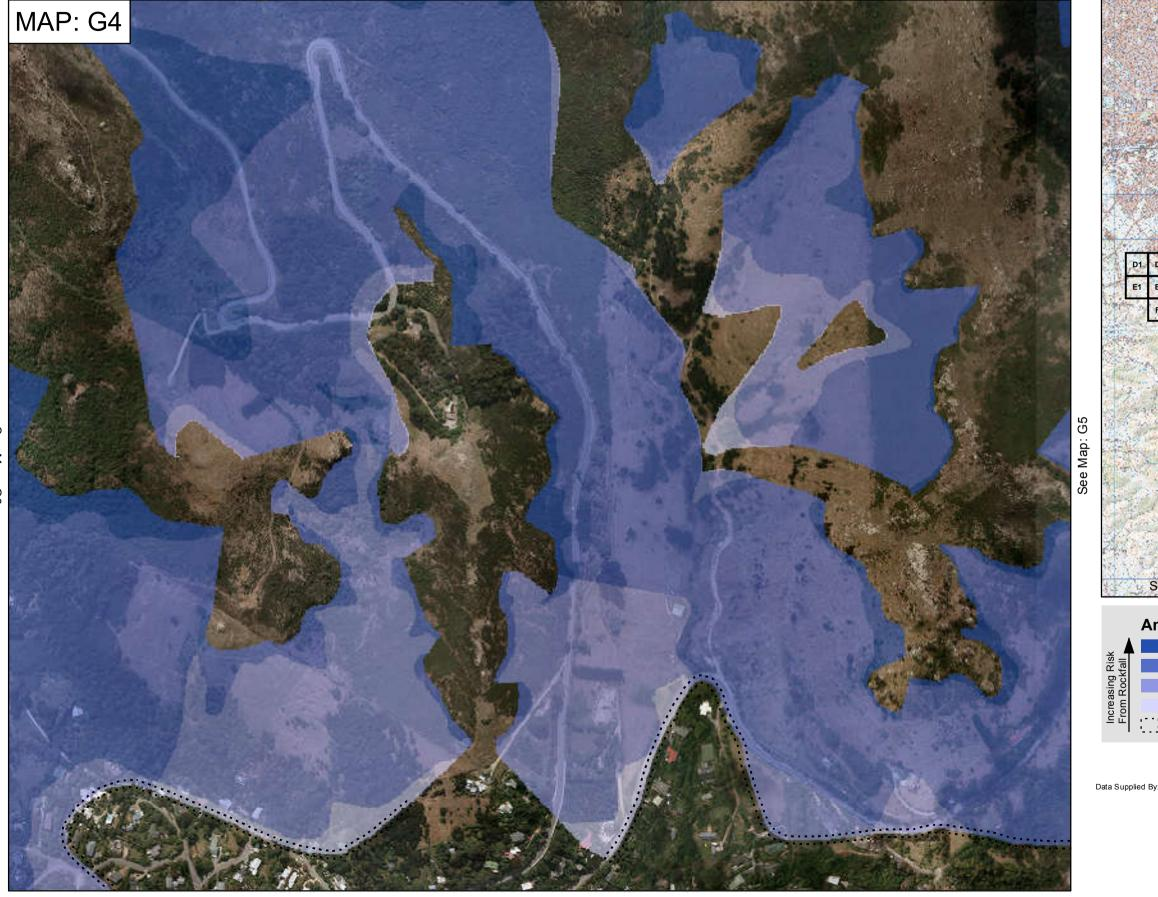


New Zealand Transverse Mercator Geodetic Datum of New Zealand 2000 17/07/2013

is not implied that in uncoloured areas



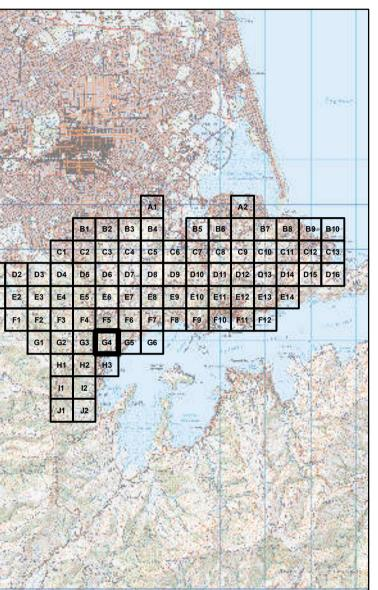
See Map: F5



DISCLAIMER: These data and accompanying reports have been prepared by the Institute of Geological and Nuclear Sciences Limited (GNS Science) exclusively for and under contract to the Canterbury Earthquake Recovery Authority and Christchurch City Council. These data and reports consider the risk associated with geological hazards. As there is always uncertainty inherent within the nature of natural events GNS Science gives no warranties of any kind concerning its assessment and estimates, including accuracy, completeness, timeliness or fitness for purpose and accepts no responsibility for any actions taken based on, or reliance placed on them by any person or organisation other than the Canterbury Earthquake Recovery Authority and Christchurch City Council. GNS Science excludes to the full extent permitted by law any liability to any person or organisation other than the Canterbury Earthquake Recovery Authority and Christchurch City Council for any loss, damage or expense, direct or indirect, and however caused, whether through negligence or otherwise, resulting from any person or organisation's use of, or reliance on this report.



New Zealand Transverse Mercator Geodetic Datum of New Zealand 2000 17/07/2013



Sourced from NZTopo Database. Crown Copyright Reserved

Annual Risk Yr5



Notes:

These maps should be read in conjunction with supporting technical reports.

Uncoloured areas are those not considered in the risk assessment. It is not implied that in uncoloured areas no risk exists.


File resolution reduced for easier web download.



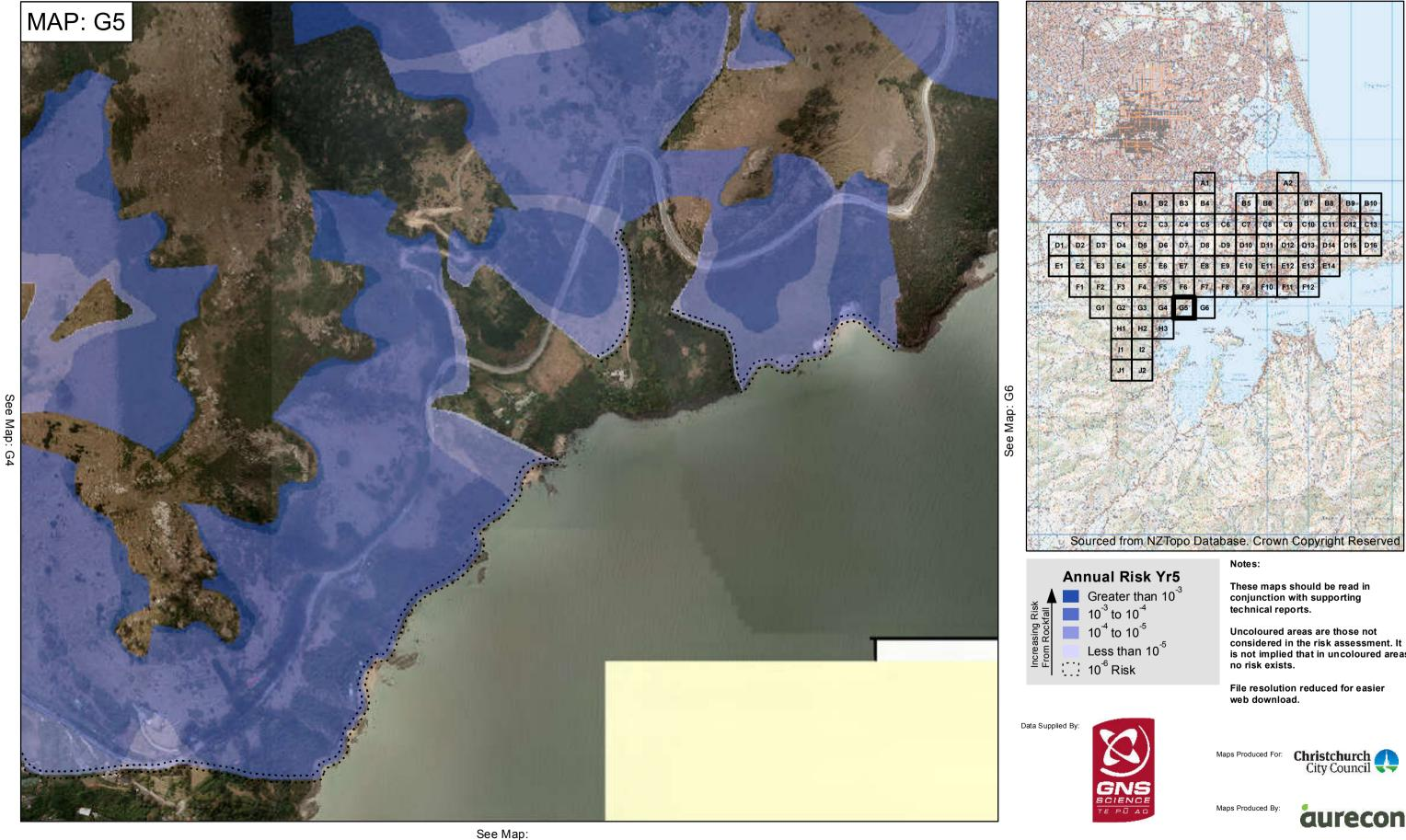


Maps Produced By





See Map: F6

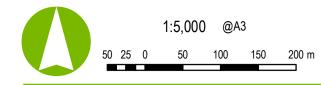


DISCLAIMER: These data and accompanying reports have been prepared by the Institute of Geological and Nuclear Sciences Limited (GNS Science) exclusively for and under contract to the Canterbury Earthquake Recovery Authority and Christchurch City Council. These data and reports consider the risk associated with geological hazards. As there is always uncertainty inherent within the nature of natural events GNS Science gives no warranties of any kind concerning its assessment and estimates, including accuracy, completeness, timeliness or fitness for purpose and accepts no responsibility for any actions taken based on, or reliance placed on them by any person or organisation other than the Canterbury Earthquake Recovery Authority and Christchurch City Council. GNS Science excludes to the full extent permitted by law any liability to any person or organisation other than the Canterbury Earthquake Recovery Authority and Christchurch City Council for any loss, damage or expense, direct or indirect, and however caused, whether through negligence or otherwise, resulting from any person or organisation's use of, or reliance on this report.

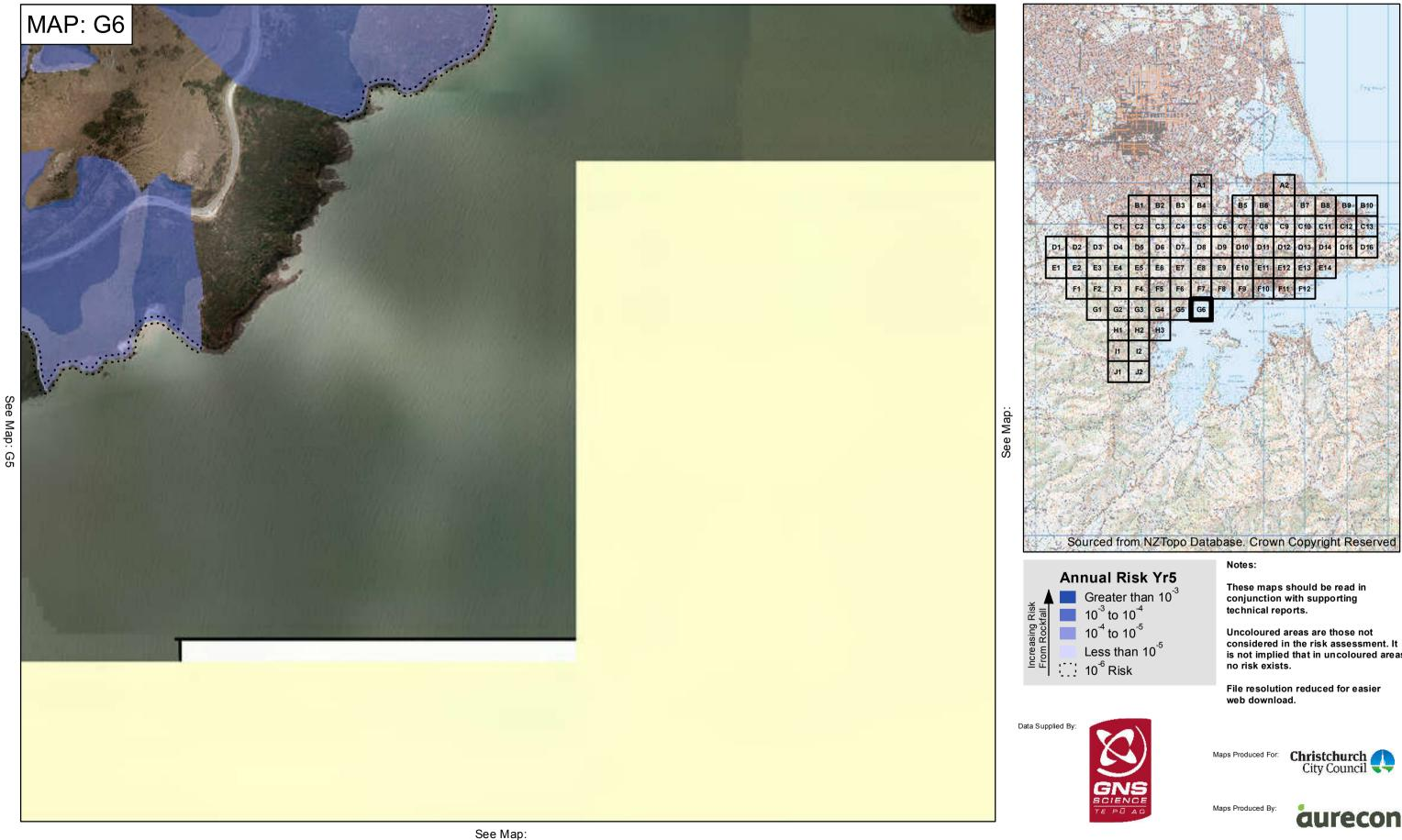


New Zealand Transverse Mercator Geodetic Datum of New Zealand 2000 17/07/2013

is not implied that in uncoloured areas



See Map: F7




DISCLAIMER: These data and accompanying reports have been prepared by the Institute of Geological and Nuclear Sciences Limited (GNS Science) exclusively for and under contract to the Canterbury Earthquake Recovery Authority and Christchurch City Council. These data and reports consider the risk associated with geological hazards. As there is always uncertainty inherent within the nature of natural events GNS Science gives no warranties of any kind concerning its assessment and estimates, including accuracy, completeness, timeliness or fitness for purpose and accepts no responsibility for any actions taken based on, or reliance placed on them by any person or organisation other than the Canterbury Earthquake Recovery Authority and Christchurch City Council. GNS Science excludes to the full extent permitted by law any liability to any person or organisation other than the Canterbury Earthquake Recovery Authority and Christchurch City Council for any loss, damage or expense, direct or indirect, and however caused, whether through negligence or otherwise, resulting from any person or organisation's use of, or reliance on this report.

Projection Man Produced

New Zealand Transverse Mercator Geodetic Datum of New Zealand 2000 17/07/2013

is not implied that in uncoloured areas



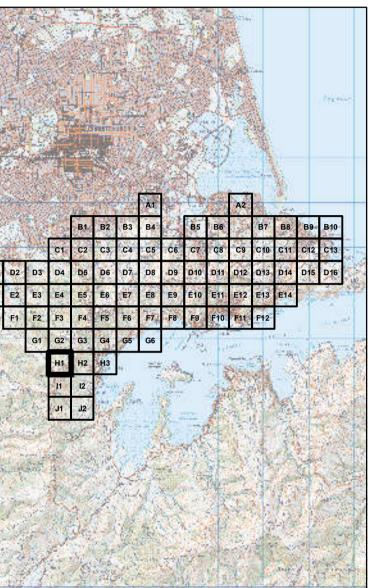
See Map: G2



DISCLAIMER: These data and accompanying reports have been prepared by the Institute of Geological and Nuclear Sciences Limited (GNS Science) exclusively for and under contract to the Canterbury Earthquake Recovery Authority and Christchurch City Council. These data and reports consider the risk associated with geological hazards. As there is always uncertainty inherent within the nature of natural events GNS Science gives no warranties of any kind concerning its assessment and estimates, including accuracy, completeness, timeliness or fitness for purpose and accepts no responsibility for any actions taken based on, or reliance placed on them by any person or organisation other than the Canterbury Earthquake Recovery Authority and Christchurch City Council. GNS Science excludes to the full extent permitted by law any liability to any person or organisation other than the Canterbury Earthquake Recovery Authority and Christchurch City Council for any loss, damage or expense, direct or indirect, and however caused, whether through negligence or otherwise, resulting from any person or organisation's use of, or reliance on this report.



New Zealand Transverse Mercator Geodetic Datum of New Zealand 2000 17/07/2013



Sourced from NZTopo Database. Crown Copyright Reserved

Annual Risk Yr5



Notes:

These maps should be read in conjunction with supporting technical reports.

Uncoloured areas are those not considered in the risk assessment. It is not implied that in uncoloured areas no risk exists.


File resolution reduced for easier web download.



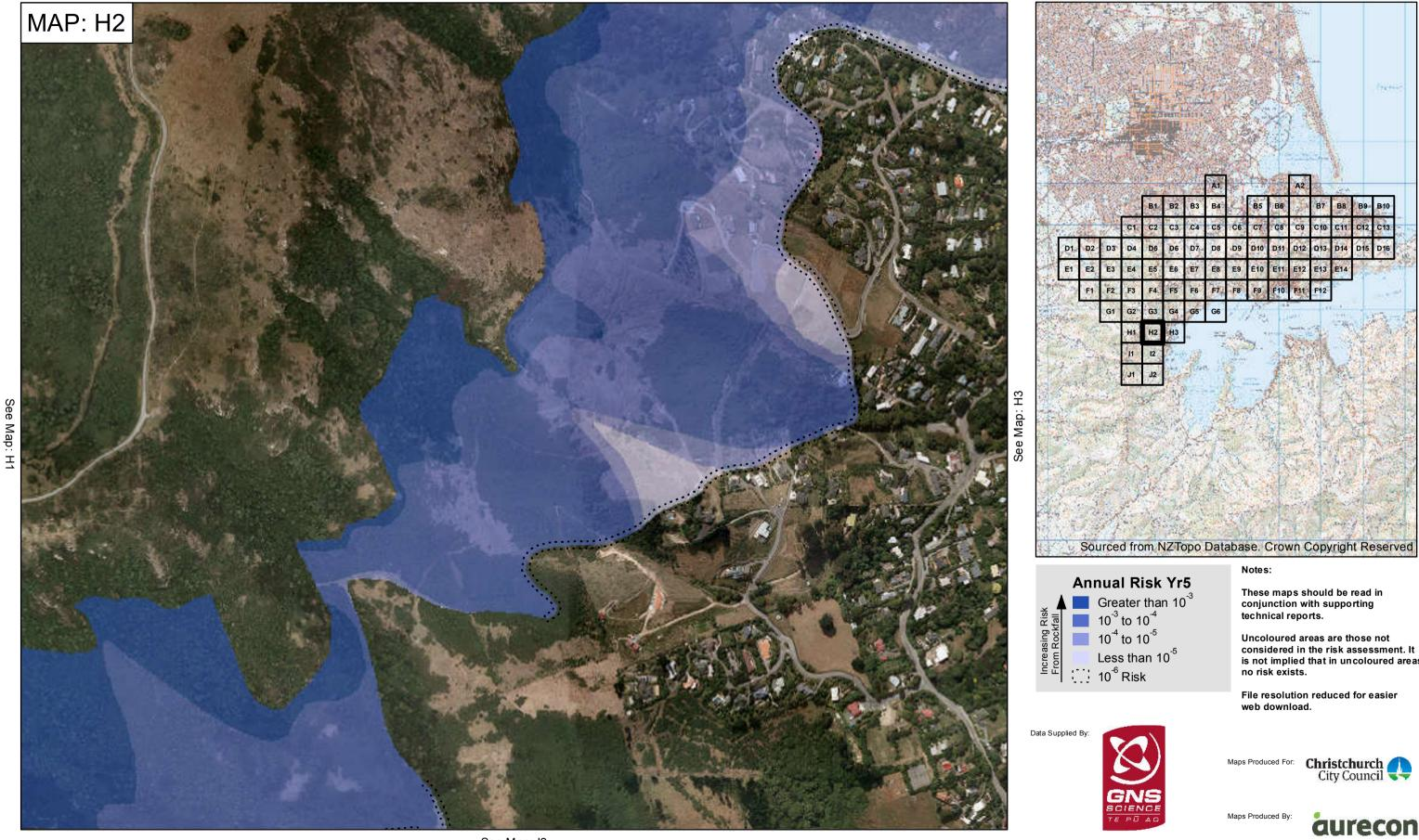


Maps Produced By





See Map: G3




DISCLAIMER: These data and accompanying reports have been prepared by the Institute of Geological and Nuclear Sciences Limited (GNS Science) exclusively for and under contract to the Canterbury Earthquake Recovery Authority and Christchurch City Council. These data and reports consider the risk associated with geological hazards. As there is always uncertainty inherent within the nature of natural events GNS Science gives no warranties of any kind concerning its assessment and estimates, including accuracy, completeness, timeliness or fitness for purpose and accepts no responsibility for any actions taken based on, or reliance placed on them by any person or organisation other than the Canterbury Earthquake Recovery Authority and Christchurch City Council. GNS Science excludes to the full extent permitted by law any liability to any person or organisation other than the Canterbury Earthquake Recovery Authority and Christchurch City Council for any loss, damage or expense, direct or indirect, and however caused, whether through negligence or otherwise, resulting from any person or organisation's use of, or reliance on this report.



New Zealand Transverse Mercator Geodetic Datum of New Zealand 2000 17/07/2013

is not implied that in uncoloured areas



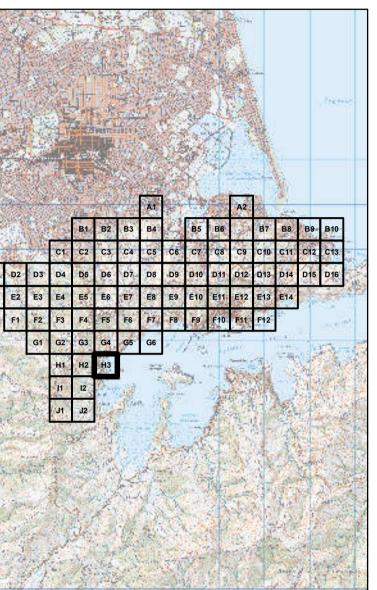
See Map: G4



DISCLAIMER: These data and accompanying reports have been prepared by the Institute of Geological and Nuclear Sciences Limited (GNS Science) exclusively for and under contract to the Canterbury Earthquake Recovery Authority and Christchurch City Council. These data and reports consider the risk associated with geological hazards. As there is always uncertainty inherent within the nature of natural events GNS Science gives no warranties of any kind concerning its assessment and estimates, including accuracy, completeness, timeliness or fitness for purpose and accepts no responsibility for any actions taken based on, or reliance placed on them by any person or organisation other than the Canterbury Earthquake Recovery Authority and Christchurch City Council. GNS Science excludes to the full extent permitted by law any liability to any person or organisation other than the Canterbury Earthquake Recovery Authority and Christchurch City Council for any loss, damage or expense, direct or indirect, and however caused, whether through negligence or otherwise, resulting from any person or organisation's use of, or reliance on this report.



New Zealand Transverse Mercator Geodetic Datum of New Zealand 2000 17/07/2013



Sourced from NZTopo Database. Crown Copyright Reserved

Annual Risk Yr5



Notes:

These maps should be read in conjunction with supporting technical reports.

Uncoloured areas are those not considered in the risk assessment. It is not implied that in uncoloured areas no risk exists.


File resolution reduced for easier web download.





Maps Produced By





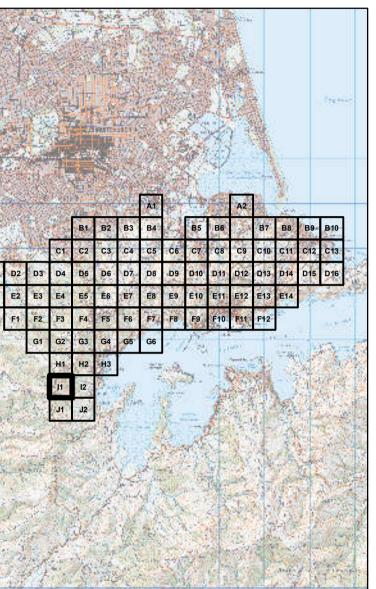
See Map: H1



DISCLAIMER: These data and accompanying reports have been prepared by the Institute of Geological and Nuclear Sciences Limited (GNS Science) exclusively for and under contract to the Canterbury Earthquake Recovery Authority and Christchurch City Council. These data and reports consider the risk associated with geological hazards. As there is always uncertainty inherent within the nature of natural events GNS Science gives no warranties of any kind concerning its assessment and estimates, including accuracy, completeness, timeliness or fitness for purpose and accepts no responsibility for any actions taken based on, or reliance placed on them by any person or organisation other than the Canterbury Earthquake Recovery Authority and Christchurch City Council. GNS Science excludes to the full extent permitted by law any liability to any person or organisation other than the Canterbury Earthquake Recovery Authority and Christchurch City Council for any loss, damage or expense, direct or indirect, and however caused, whether through negligence or otherwise, resulting from any person or organisation's use of, or reliance on this report.



New Zealand Transverse Mercator Geodetic Datum of New Zealand 2000 17/07/2013



Sourced from NZTopo Database. Crown Copyright Reserved

Annual Risk Yr5



Notes:

These maps should be read in conjunction with supporting technical reports.

Uncoloured areas are those not considered in the risk assessment. It is not implied that in uncoloured areas no risk exists.


File resolution reduced for easier web download.





Maps Produced By





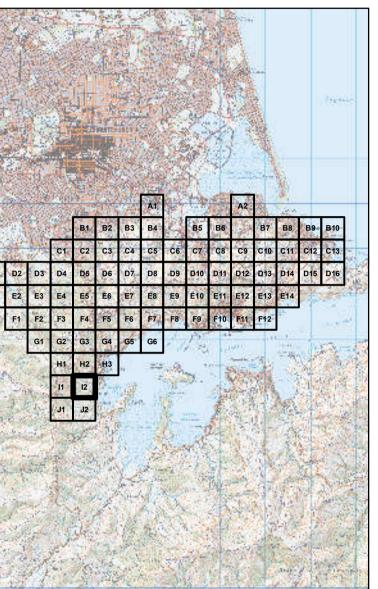
See Map: H2



DISCLAIMER: These data and accompanying reports have been prepared by the Institute of Geological and Nuclear Sciences Limited (GNS Science) exclusively for and under contract to the Canterbury Earthquake Recovery Authority and Christchurch City Council. These data and reports consider the risk associated with geological hazards. As there is always uncertainty inherent within the nature of natural events GNS Science gives no warranties of any kind concerning its assessment and estimates, including accuracy, completeness, timeliness or fitness for purpose and accepts no responsibility for any actions taken based on, or reliance placed on them by any person or organisation other than the Canterbury Earthquake Recovery Authority and Christchurch City Council. GNS Science excludes to the full extent permitted by law any liability to any person or organisation other than the Canterbury Earthquake Recovery Authority and Christchurch City Council for any loss, damage or expense, direct or indirect, and however caused, whether through negligence or otherwise, resulting from any person or organisation's use of, or reliance on this report.



New Zealand Transverse Mercator Geodetic Datum of New Zealand 2000 17/07/2013



Sourced from NZTopo Database. Crown Copyright Reserved

Annual Risk Yr5



Notes:

These maps should be read in conjunction with supporting technical reports.

Uncoloured areas are those not considered in the risk assessment. It is not implied that in uncoloured areas no risk exists.


File resolution reduced for easier web download.



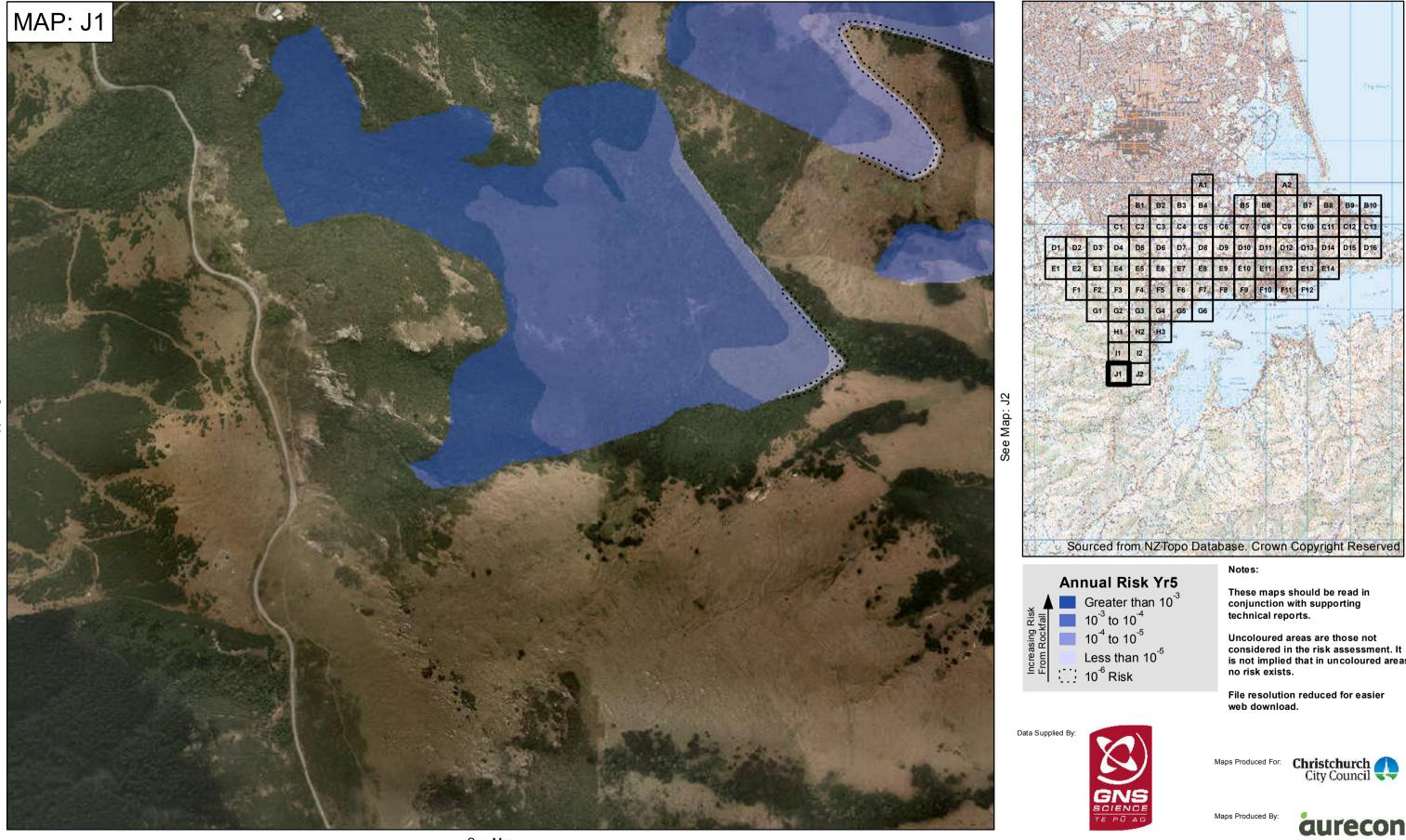


Maps Produced By





See Map: I1




See Map:

DISCLAIMER: These data and accompanying reports have been prepared by the Institute of Geological and Nuclear Sciences Limited (GNS Science) exclusively for and under contract to the Canterbury Earthquake Recovery Authority and Christchurch City Council. These data and reports consider the risk associated with geological hazards. As there is always uncertainty inherent within the nature of natural events GNS Science gives no warranties of any kind concerning its assessment and estimates, including accuracy, completeness, timeliness or fitness for purpose and accepts no responsibility for any actions taken based on, or reliance placed on them by any person or organisation other than the Canterbury Earthquake Recovery Authority and Christchurch City Council. GNS Science excludes to the full extent permitted by law any liability to any person or organisation other than the Canterbury Earthquake Recovery Authority and Christchurch City Council for any loss, damage or expense, direct or indirect, and however caused, whether through negligence or otherwise, resulting from any person or organisation's use of, or reliance on this report.



New Zealand Transverse Mercator Geodetic Datum of New Zealand 2000 17/07/2013

is not implied that in uncoloured areas



See Map: I2

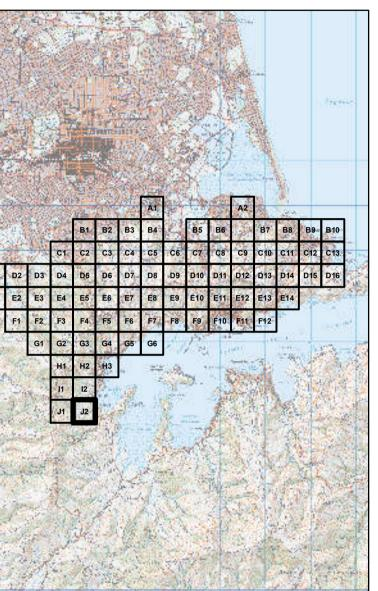


DISCLAIMER: These data and accompanying reports have been prepared by the Institute of Geological and Nuclear Sciences Limited (GNS Science) exclusively for and under contract to the Canterbury Earthquake Recovery Authority and Christchurch City Council. These data and reports consider the risk associated with geological hazards. As there is always uncertainty inherent within the nature of natural events GNS Science gives no warranties of any kind concerning its assessment and estimates, including accuracy, completeness, timeliness or fitness for purpose and accepts no responsibility for any actions taken based on, or reliance placed on them by any person or organisation other than the Canterbury Earthquake Recovery Authority and Christchurch City Council. GNS Science excludes to the full extent permitted by law any liability to any person or organisation other than the Canterbury Earthquake Recovery Authority and Christchurch City Council for any loss, damage or expense, direct or indirect, and however caused, whether through negligence or otherwise, resulting from any person or organisation's use of, or reliance on this report.

See Map:



New Zealand Transverse Mercator Geodetic Datum of New Zealand 2000 17/07/2013



Sourced from NZTopo Database. Crown Copyright Reserved

Annual Risk Yr5




Notes:

These maps should be read in conjunction with supporting technical reports.

Uncoloured areas are those not considered in the risk assessment. It is not implied that in uncoloured areas no risk exists.

File resolution reduced for easier web download.





Maps Produced By

