43below

Licensed Cadastral Surveyors PO Box 41014, Ferrymead, Christchurch 8247 +64 29 284 7266 survey@43below.co.nz

08 June 2015

Joseph and Associates Ltd PO Box 6724 Christchurch 8442

Attn Mr Justin Roberts

Dear Justin

3rd BUILDING PROFILE SURVEY - OUR CITY - 159 OXFORD TCE

We have now completed the 3rd survey of the 'Our City Building' resurvey of 'Our City' building on Oxford Terrace.

The field survey took place on 15th May 2015 at the request of Justin Roberts. The purpose of the survey was to establish a benchmark before the implosion of the NZ Police Station situated some 200m south west of the subject site. The implosion took place on 31 May 2015

Initially, a revisit was requested post implosion to determine movement (if any) due to ground movement caused by the implosion. The requirement for the second visit post implosion was subsequently not required.

The same methodology was adopted as per previous surveys - the positions on the face of the building were all surveyed by Direct Reflective methods with both left and right instrument readings being recorded. Distances were reduced to the horizontal - the same positions were surveyed as with the first and second visits

We have shown the measured values from the survey on 15^{th} May 2015. There is little evidence of movement of the building over the course of the 3 visit. The west elevation (sheet 14/3) shows a small amount of movement between the 1^{st} and 3^{rd} visit.

The Kate Sheppard National Memorial was surveyed again. The values measured and reduced compare within survey limits of the original survey.

Please feel free to contact us if you have any queries.

Kind Regards

Paul Durkin Regd Surveyor

4 3 b e l o w licensed cadastral surveyors m 029 284 7266 e survey@43below.co.nz


DATE: (1) 29 May 2012 (2) 07 May 2013 (3) 15 May 2015 SCALE: NTS dwgref: 120580 07/3

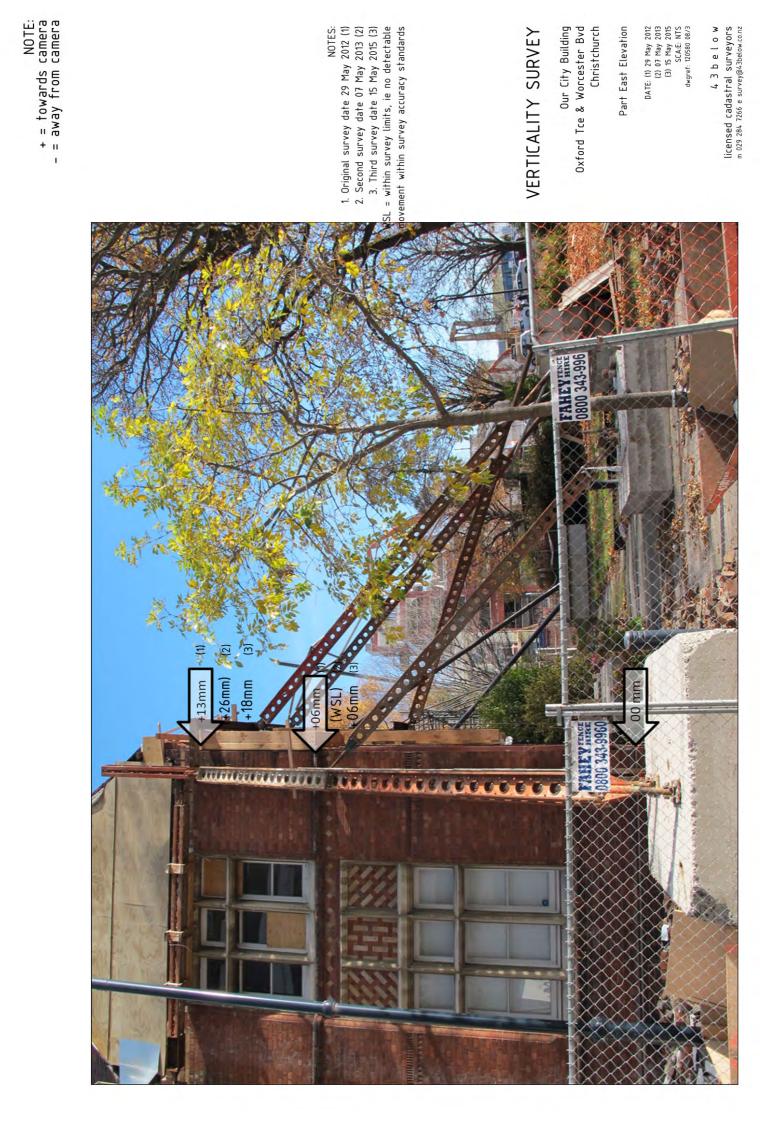
Location Diagram

Our City Building Oxford Tce & Worcester Bvd Christchurch

VERTICALITY SURVEY

NOTES:
1. Original survey date 29 May 2012 (1)
2. Second survey date 07 May 2013 (2)
3. Third survey date 15 May 2015 (3)
4. WSL = within survey limits, ie no detectable movement within survey accuracy standards







43below licensed cadastral surveyors m 029 284 7266 e survey@43below.co.nz

DATE: (1) 29 May 2012 (2) 07 May 2013 (3) 15 May 2015 SCALE: NTS dwgref: 120580 010/3

Our City Building

Oxford Tce & Worcester Bvd

Christchurch

Part East Elevation

NOTES: 1. Original survey date 29 May 2012 (1) 2. Second survey date 07 May 2013 (2) 3. Third survey date 15 May 2015 (3) . = within survey limits, ie no detectable vement within survey accuracy standards

NOTES: 1. Original survey date 29 May 2012 (1) 2. Second survey date 07 May 2013 (2) 3. Third survey date 15 May 2015 (3) SL = within survey limits, ie no detectable Our City Building Oxford Tce & Worcester Bvd Christchurch ovement within survey accuracy standards Part South Elevation VERTICALITY SURVEY +50mm mm6 +18mm 00mm

NOTE: + = towards camera - = away from camera

+ = rowarus camera - = away from camera

4 3 b e l o w licensed cadastral surveyors m 029 284 7266 e survey@43below.co.nz

2

DATE: (1) 29 May 2012 (2) 07 May 2013 (3) 15 May 2015 (3) 15 May 2015 SCALE: NTS dwgref: 120580 11/3



43below licensed cadastral surveyors m 029 284 7266 e survey@43below.co.nz

DATE: (1) 29 May 2012 (2) 07 May 2013 (3) 15 May 2015 SCALE: NTS dwgref: 120580 12/3

Our City Building Oxford Tce & Worcester Bvd

Christchurch

Part South Elevation

NOTES: 1. Original survey date 29 May 2012 (1) 2. Second survey date 07 May 2013 (2) 3. Third survey date 15 May 2015 (3) 'SL = within survey limits, ie no detectable novement within survey accuracy standards




43below licensed cadastral surveyors m 029 284 7266 e survey@43below.co.nz


Part West Elevation DATE: (1) 29 May 2012 (2) 07 May 2013 (3) 15 May 2015 (3) 15 May 2015 SCALE: NTS dwgref: 120580 13/3

Our City Building Oxford Tce & Worcester Bvd

Christchurch

NOTES: WSL = within survey limits, ie no detectable movement within survey accuracy standards Original survey date 29 May 2012 (1)
 Second survey date 07 May 2013 (2)
 Third survey date 15 May 2015 (3)





43below licensed cadastral surveyors m 029 284 7266 e survey@43below.co.nz

DATE: (1) 29 May 2012 (2) 07 May 2013 (3) 15 May 2015 SCALE: NTS dwgref: 120580 16/3

Relative Levels

Our City Building Oxford Tce & Worcester Bvd Christchurch

VERTICALITY SURVEY

NOTES: 1. Original survey date 29 May 2012 (1) 2. Second survey date 07 May 2013 (2) 3. Third survey date 15 May 2015 (3) VSL = within survey limits, ie no detectable novement within survey accuracy standards

