

Proposed Plan Change 13



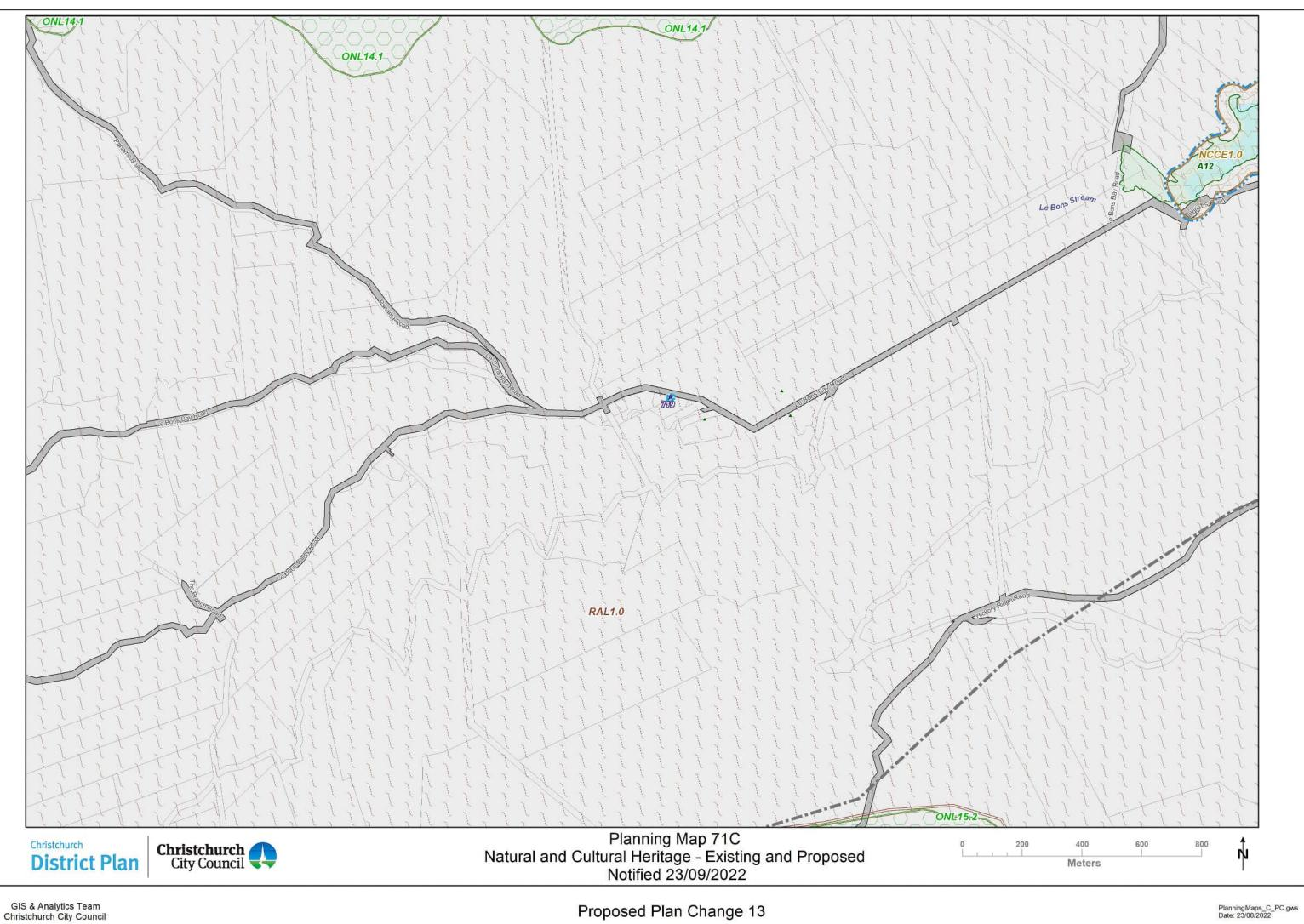
For information, acknowledgements and disclaimers relating to external data sources used in the planning maps please see the Data Sources page: https://ccc.govt.nz/the-council/plans-strategies-policies-and-bylaws/plans/christchurch-district-plan/additional-information/data-sources/





Legend Natural and Cultural Heritage Notified 23/09/2022

GIS & Analytics Team Christchurch City Council



IEGEND BELOW



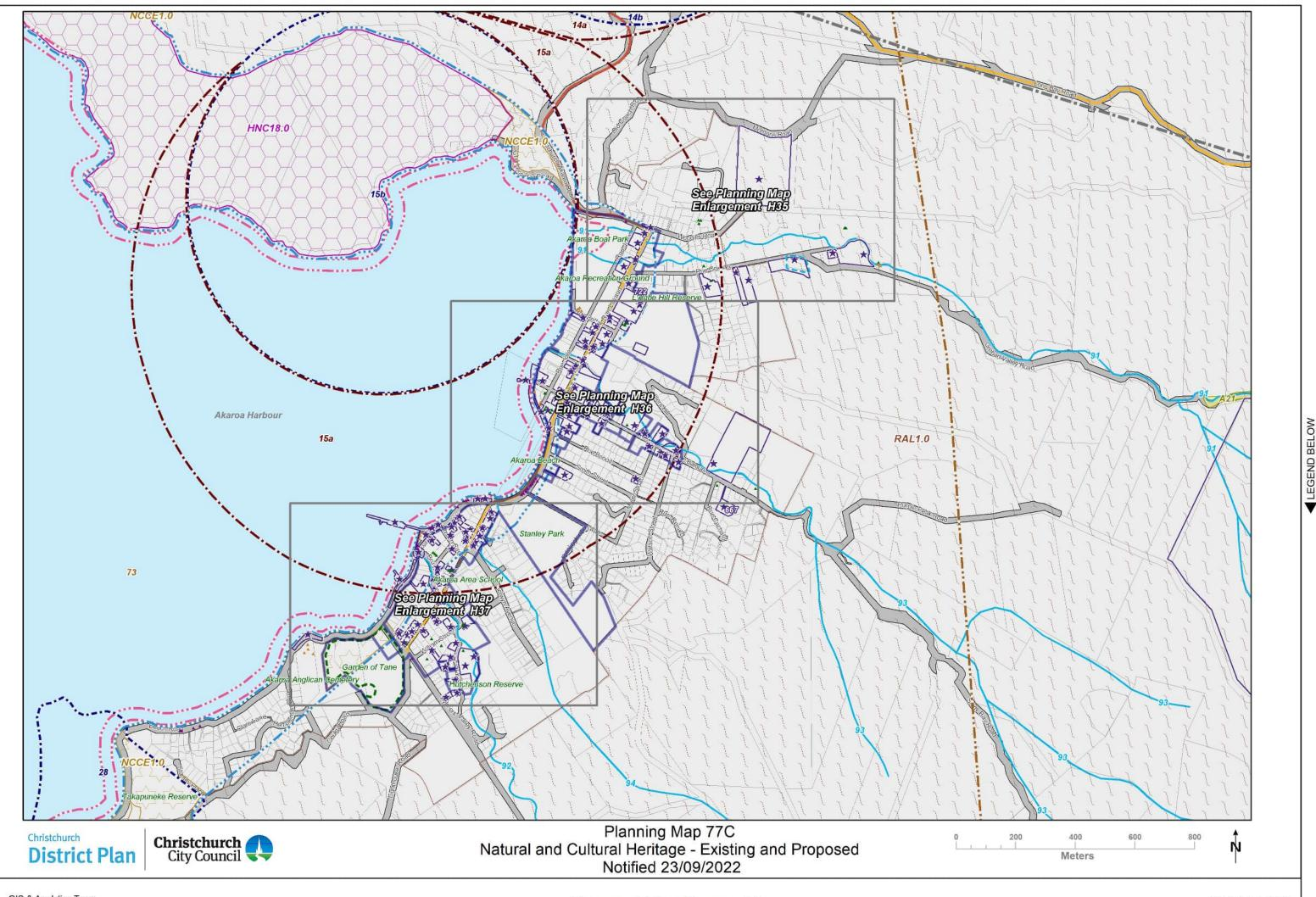
For information, acknowledgements and disclaimers relating to external data sources used in the planning maps please see the Data Sources page: https://ccc.govt.nz/the-council/plans-strategies-policies-and-bylaws/plans/christchurch-district-plan/additional-information/data-sources/





Legend Natural and Cultural Heritage Notified 23/09/2022

GIS & Analytics Team Christchurch City Council



Proposed Plan Change 13



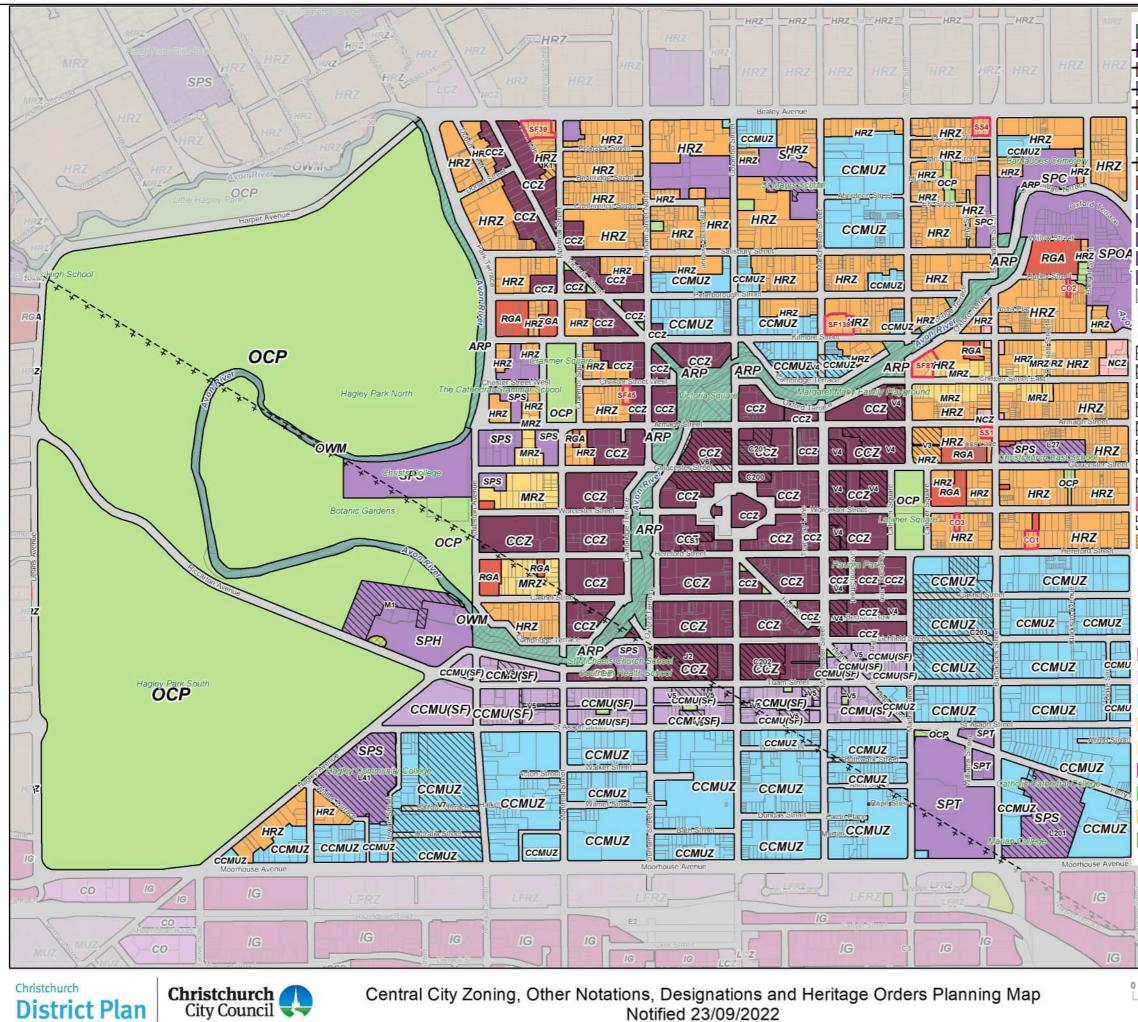
For information, acknowledgements and disclaimers relating to external data sources used in the planning maps please see the Data Sources page: https://ccc.govt.nz/the-council/plans-strategies-policies-and-bylaws/plans/christchurch-district-plan/additional-information/data-sources/





Legend Natural and Cultural Heritage Notified 23/09/2022

GIS & Analytics Team Christchurch City Council

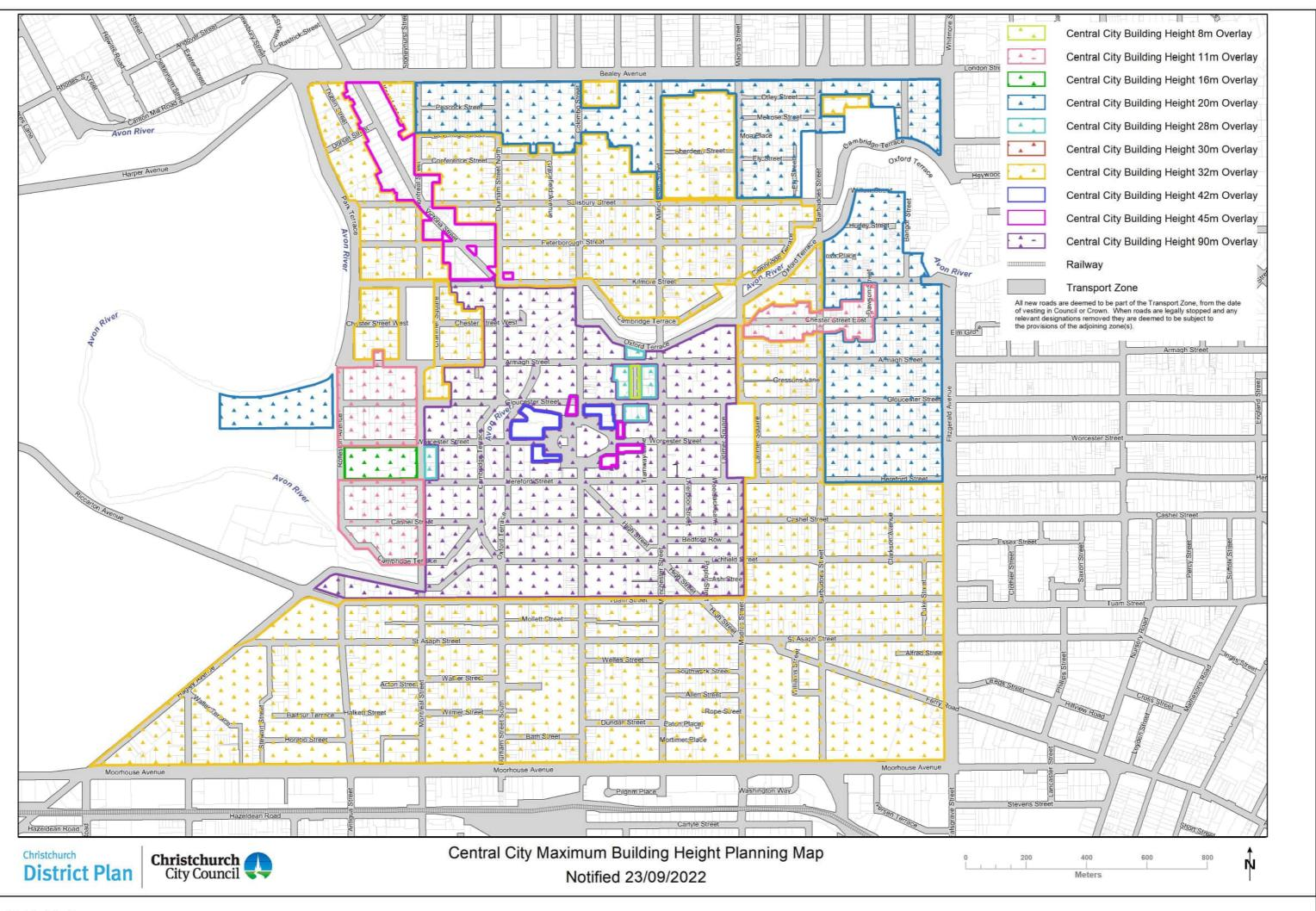


| 11                                      | ter in provident to the term   |
|---|--|
| ARP                                     | Avon River Precinct (Te Papa Ōtākaro)  |
| CSF                                     | Commercial Central City (South Frame) Mixed Use -  |
| CB                                      | Commercial Central City Business   |
| CCMU                                    | Commercial Central City Mixed Use  |
| CL                                      | Commercial Local   |
| OCP                                     | Open Space Community Parks   |
| OWM                                     | Open Space Water and Margins   |
| RCC                                     | Residential Central City   |
| RGA                                     | Residential Guest Accommodation  |
| SPC                                     | Specific Purpose Cemetery  |
| SPH                                     | Specific Purpose Hospital  |
| SPOA                                    | Specific Purpose (Õtākaro Avon River Corridor)   |
| SPS                                     | Specific Purpose School  |
| SPT                                     | Specific Purpose Tertiary Education  |
|   | Transport  |
| of vesting in Council                   | emed to be part of the Transport Zone, from the date<br>or Crown. When roads are legally stopped and any<br>s removed they are deemed to be subject to<br>adjoining zone(s). |
| 11116/1117                              | Christchurch City Council  |
| 1111#1111                               | Minister supporting Greater Christchurch Regeneration  |
| 1111411112                              | Minister for Courts  |
| 1111#1111                               | Minister of Defence  |
| 11118/11/12                             | Minister of Education  |
| 111111111111111111111111111111111111111 | Minister of Health   |
| 11118/1113                              | Spark New Zealand Trading Limited  |
| ()() <b>N</b> ()))                      | Ōtākaro Limited  |
| A                                       | Scheduled Activity   |

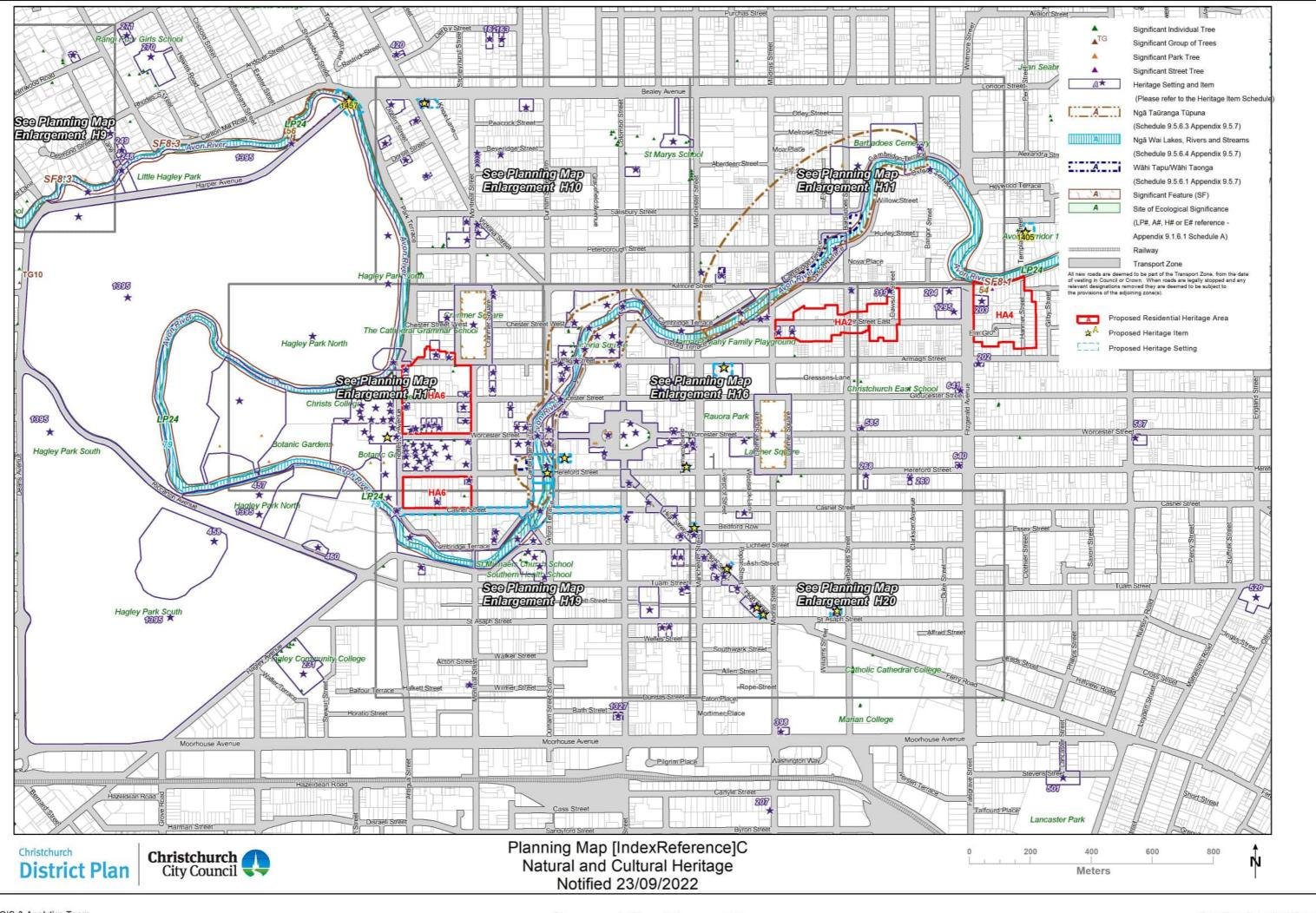
| A           | Scheduled Activity                                     |
|-------------|--|
| E E E E E E | Christchurch International Airport Protection Surfaces |
|             | Heritage Order   |
|             |  |

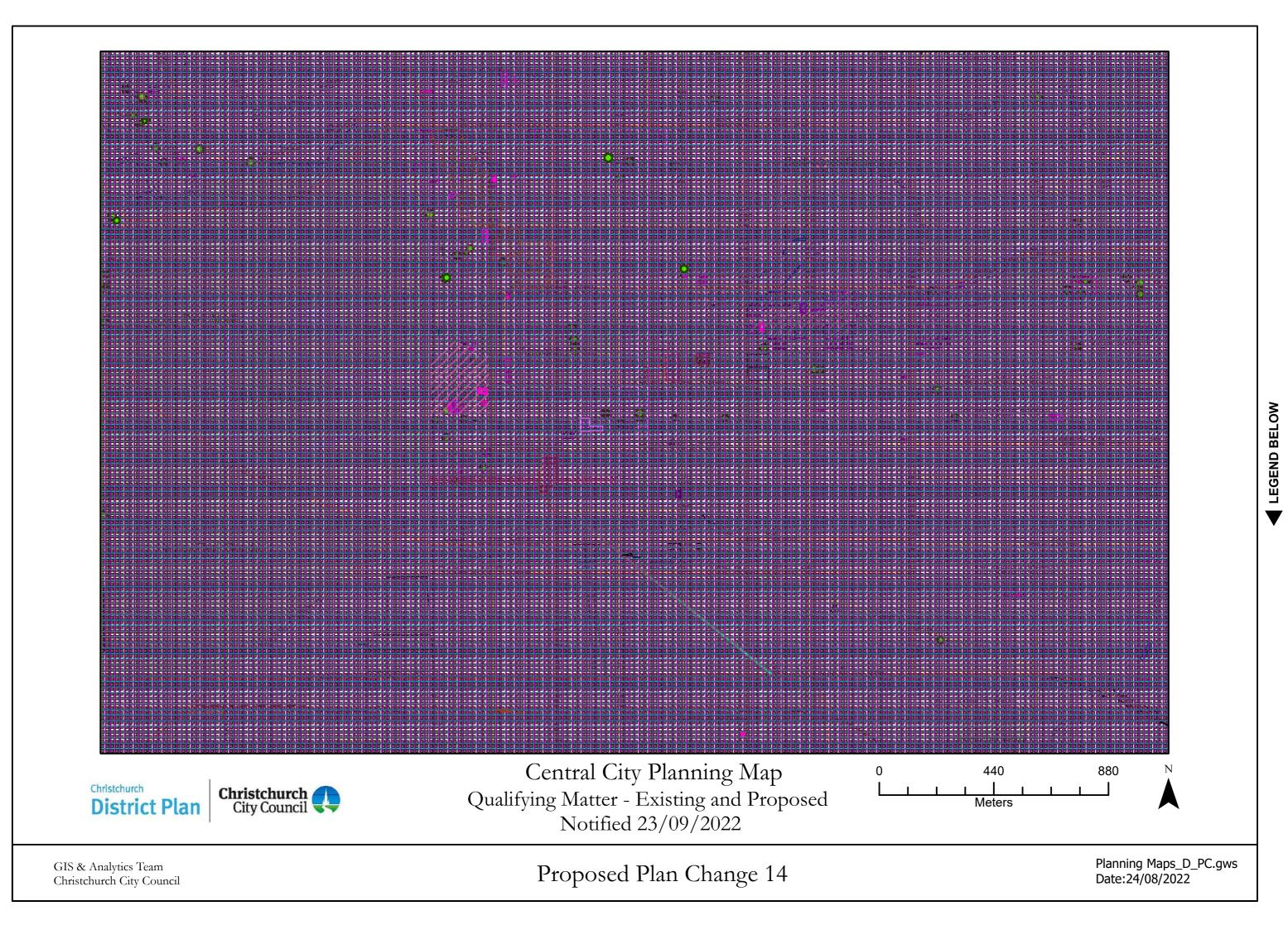
| Proposed Plan Change 14                       |
|---|
| City centre zone                              |
| Central City Mixed Use Zone (South Frame)     |
| Central City Mixed Use Zone                   |
| High density residential zone                 |
| Medium density residential zone               |
| Cathedral Square and Victoria Street Precinct |
| New Regent Street Height Precinct             |
| Arts Centre Height Precinct                   |
| High Density Residential Precinct             |
|   |

|     | IG      | IG         | 10<br>NOZ | Then ,   |
|-----|---------|------------|-----------|----------|
| IG  | Lancast | er Parr El | MRZ       | Ince MRZ |
| ÎG  | 200     | 400        | 600       | 800      |
| í í | 200     | Meters     | 000       | Ñ        |

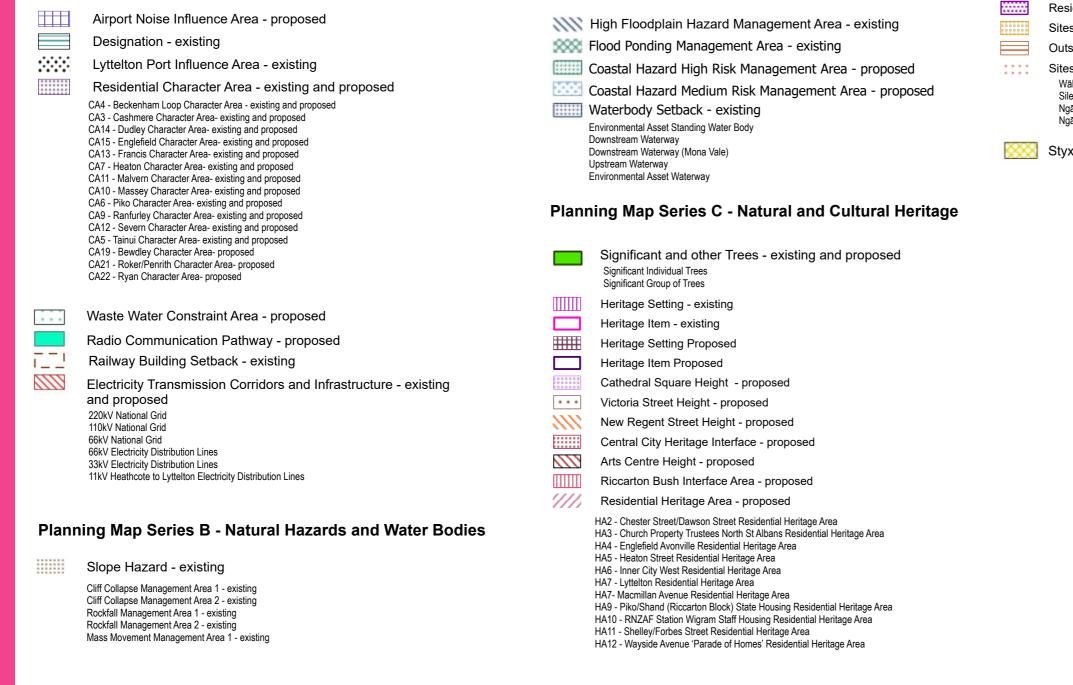


Proposed Plan Change 14





## Planning Map Series A - Zones, Other Notations, Designations and Heritage Orders



The District boundary is as defined in the Resource Management Act, which uses the definition from the Local Government Act. The line on these maps representing the District boundary is indicative and for information purposes only. The actual boundary is as defined in the legislation. Determining rights and obligations under the District Plan where the District boundary is relevant may require a formal survey.

The District Plan planning maps are at a scale of 1:10000. Use at any other scale than specified on each map is for information purposes only, and does not form part of the District Plan

For information, acknowledgements and disclaimers relating to external data sources used in the planning maps please see the Data Sources page: https://ccc.govt.nz/the-council/plans-strategies-policies-and-bylaws/plans/christchurch-district-plan/additional-information/data-sources/



Legend Qualifying Matters - Existing and Proposed Notified 23/09/2022

GIS & Analytics Team Christchurch City Council

Matters

Qualifying

Proposed Plan Change 14

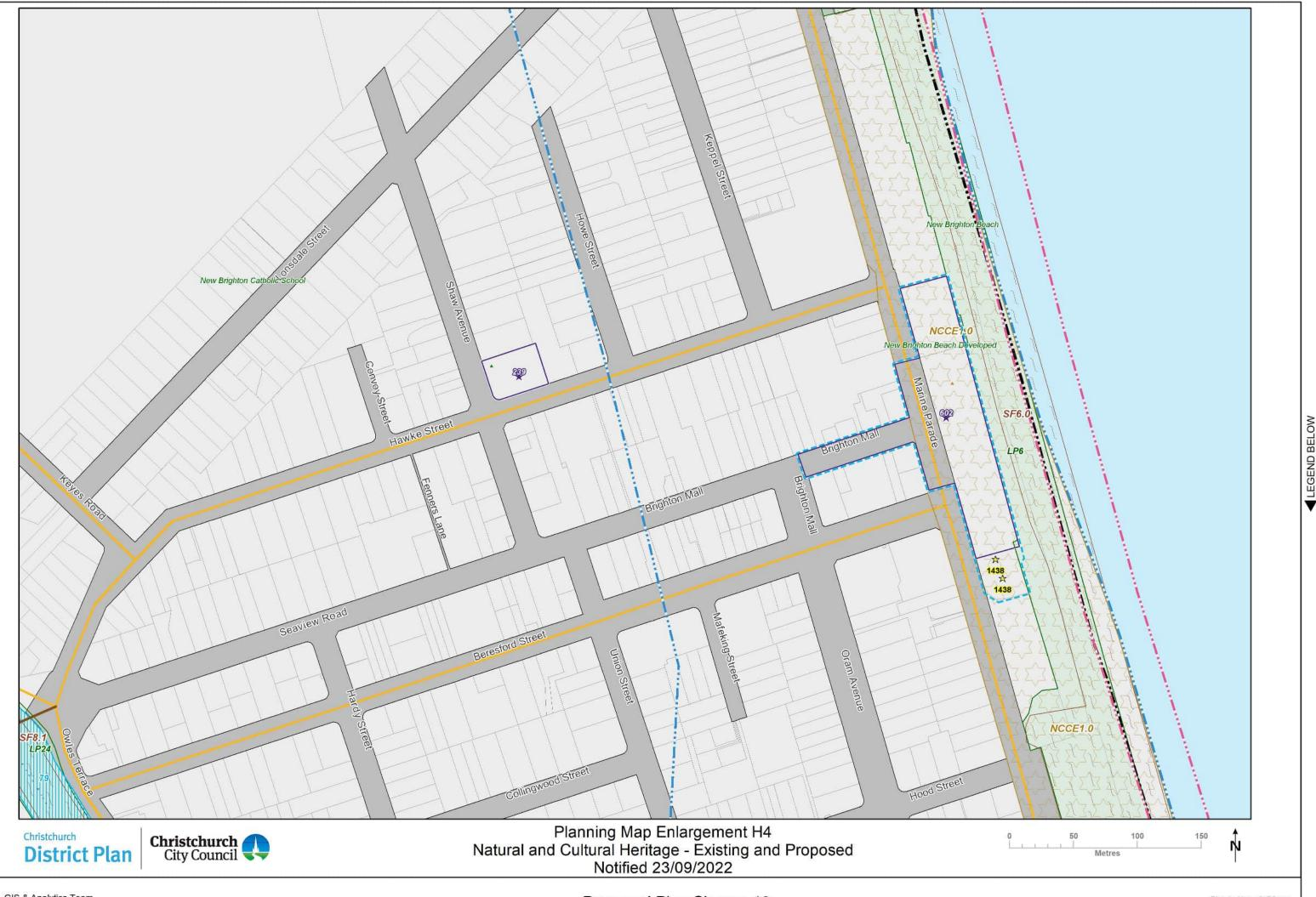
Residential Heritage Area Interface - proposed Sites of Ecological Significance - existing

Outstanding Nature Features and Landscapes - existing

Sites of Cultural Significance - existing

Wāhi Tapu/Wahi Taonga Silent Files Ngā Tūranga Tūpuna Ngā Wai

Styx River Setback - existing



Proposed Plan Change 13



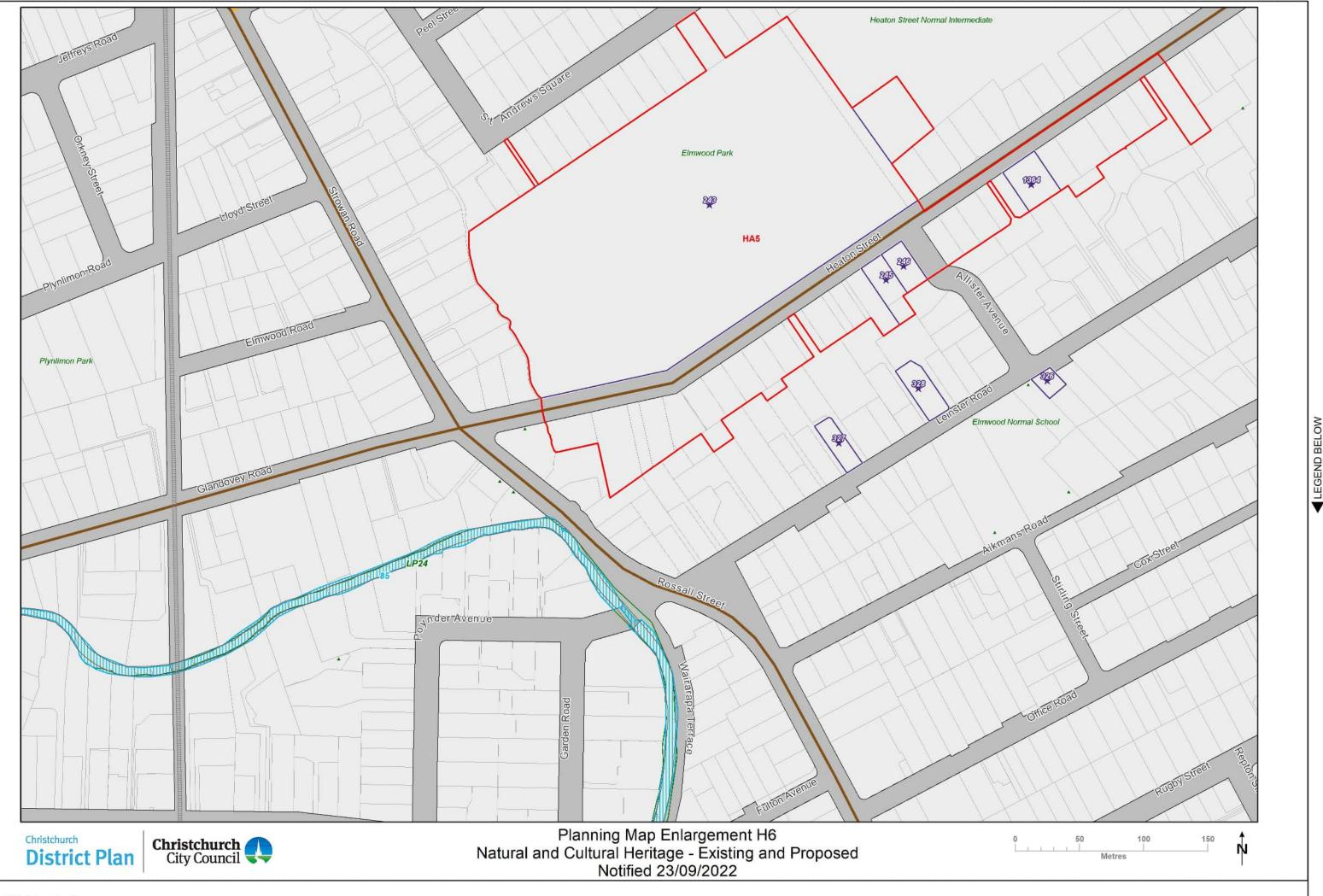
For information, acknowledgements and disclaimers relating to external data sources used in the planning maps please see the Data Sources page: https://ccc.govt.nz/the-council/plans-strategies-policies-and-bylaws/plans/christchurch-district-plan/additional-information/data-sources/





Legend Natural and Cultural Heritage Notified 23/09/2022

GIS & Analytics Team Christchurch City Council



Proposed Plan Change 13



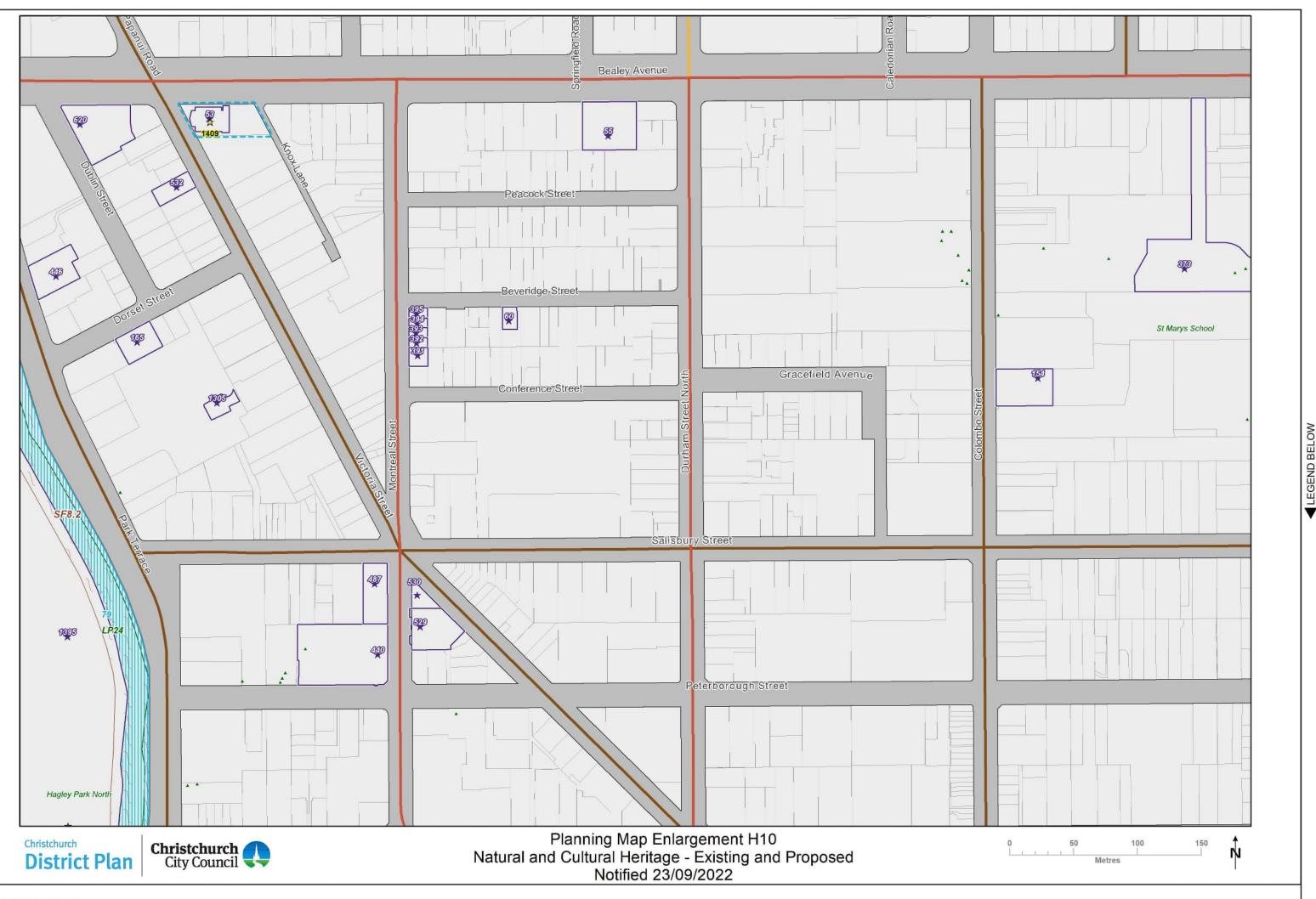
For information, acknowledgements and disclaimers relating to external data sources used in the planning maps please see the Data Sources page: https://ccc.govt.nz/the-council/plans-strategies-policies-and-bylaws/plans/christchurch-district-plan/additional-information/data-sources/





Legend Natural and Cultural Heritage Notified 23/09/2022

GIS & Analytics Team Christchurch City Council



Proposed Plan Change 13



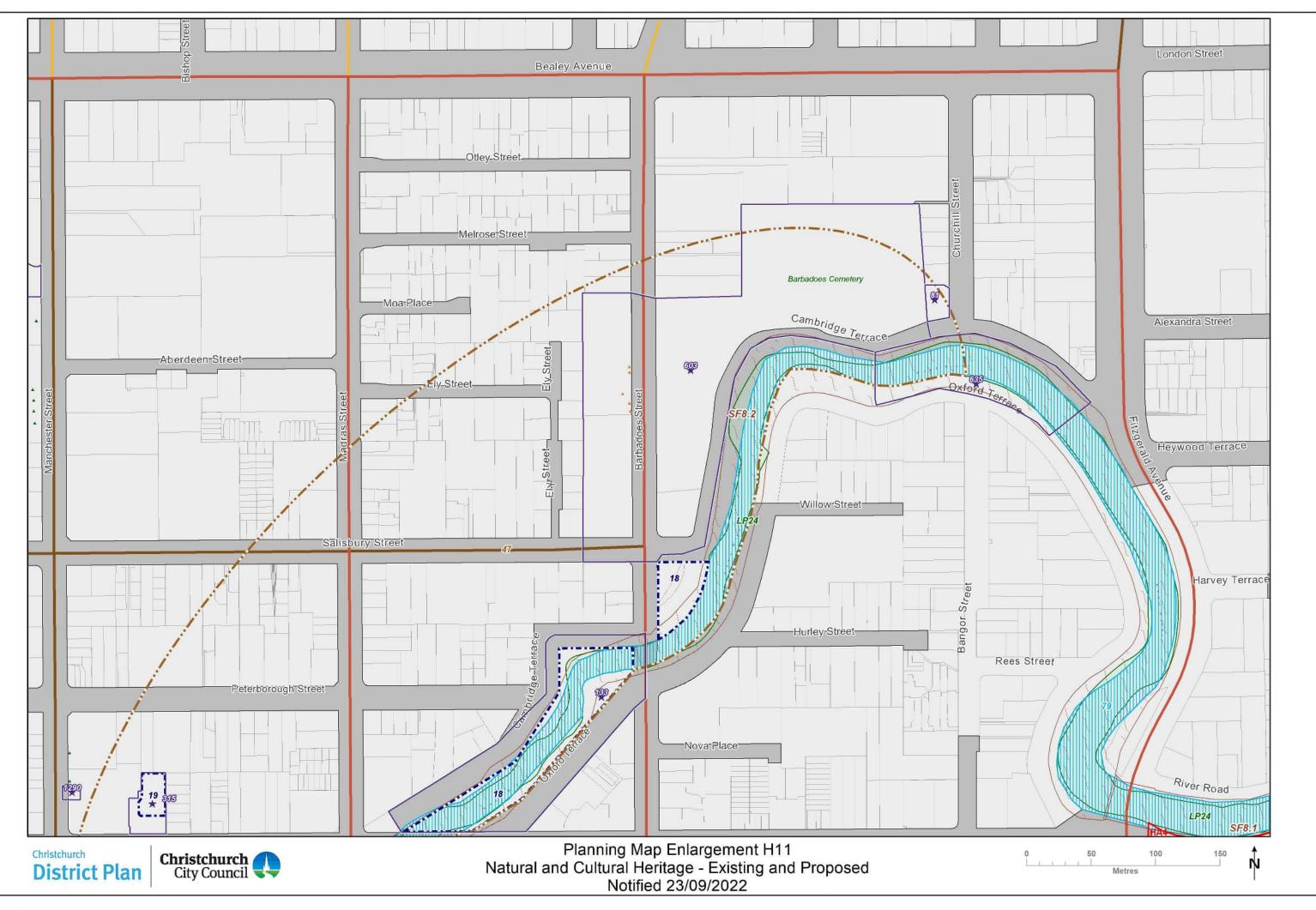
For information, acknowledgements and disclaimers relating to external data sources used in the planning maps please see the Data Sources page: https://ccc.govt.nz/the-council/plans-strategies-policies-and-bylaws/plans/christchurch-district-plan/additional-information/data-sources/





Legend Natural and Cultural Heritage Notified 23/09/2022

GIS & Analytics Team Christchurch City Council



Proposed Plan Change 13

PlanningMaps\_C\_PC.gws Date:23/08/2022 IEGEND BELOW



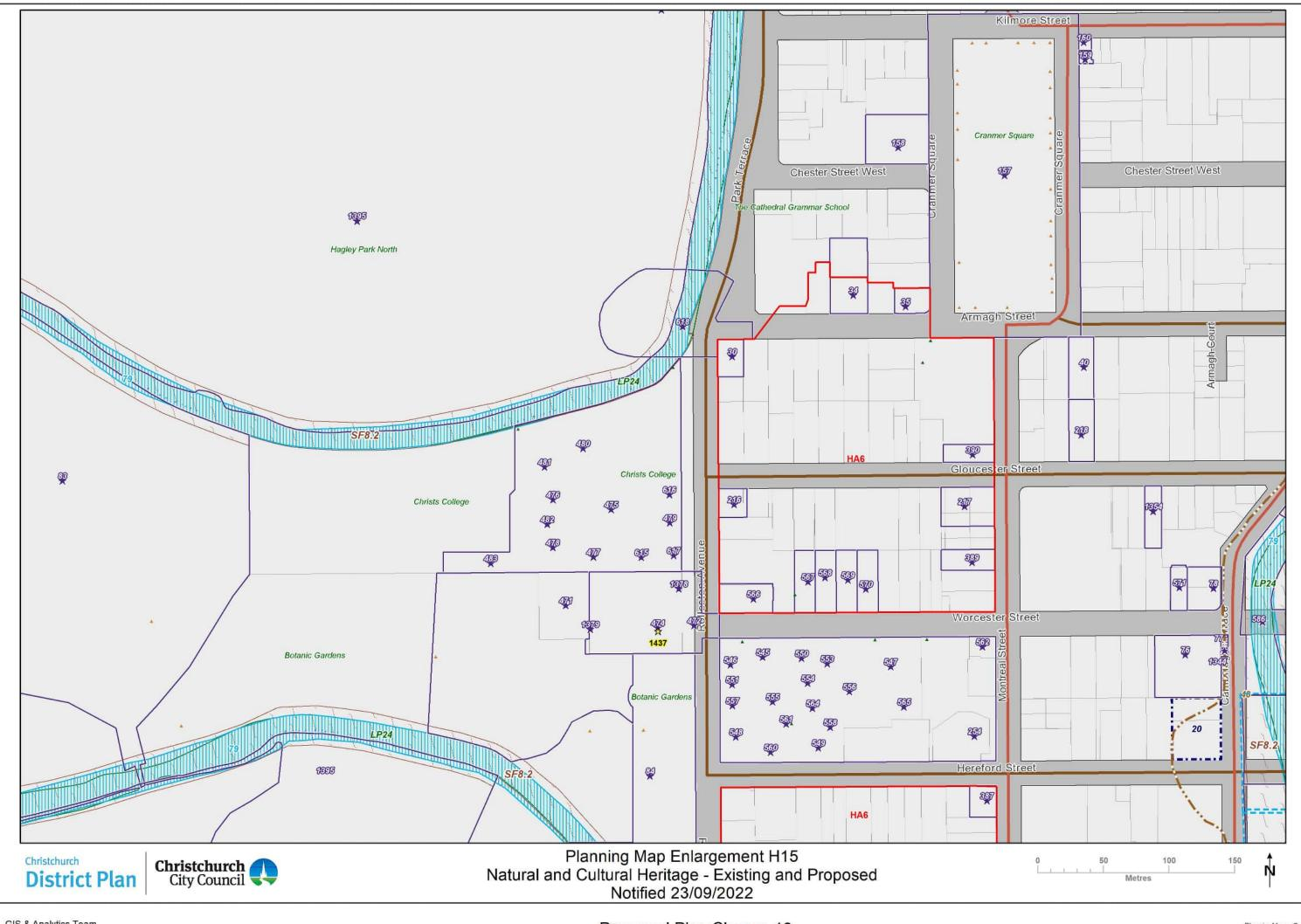
For information, acknowledgements and disclaimers relating to external data sources used in the planning maps please see the Data Sources page: https://ccc.govt.nz/the-council/plans-strategies-policies-and-bylaws/plans/christchurch-district-plan/additional-information/data-sources/

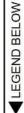




Legend Natural and Cultural Heritage Notified 23/09/2022

GIS & Analytics Team Christchurch City Council







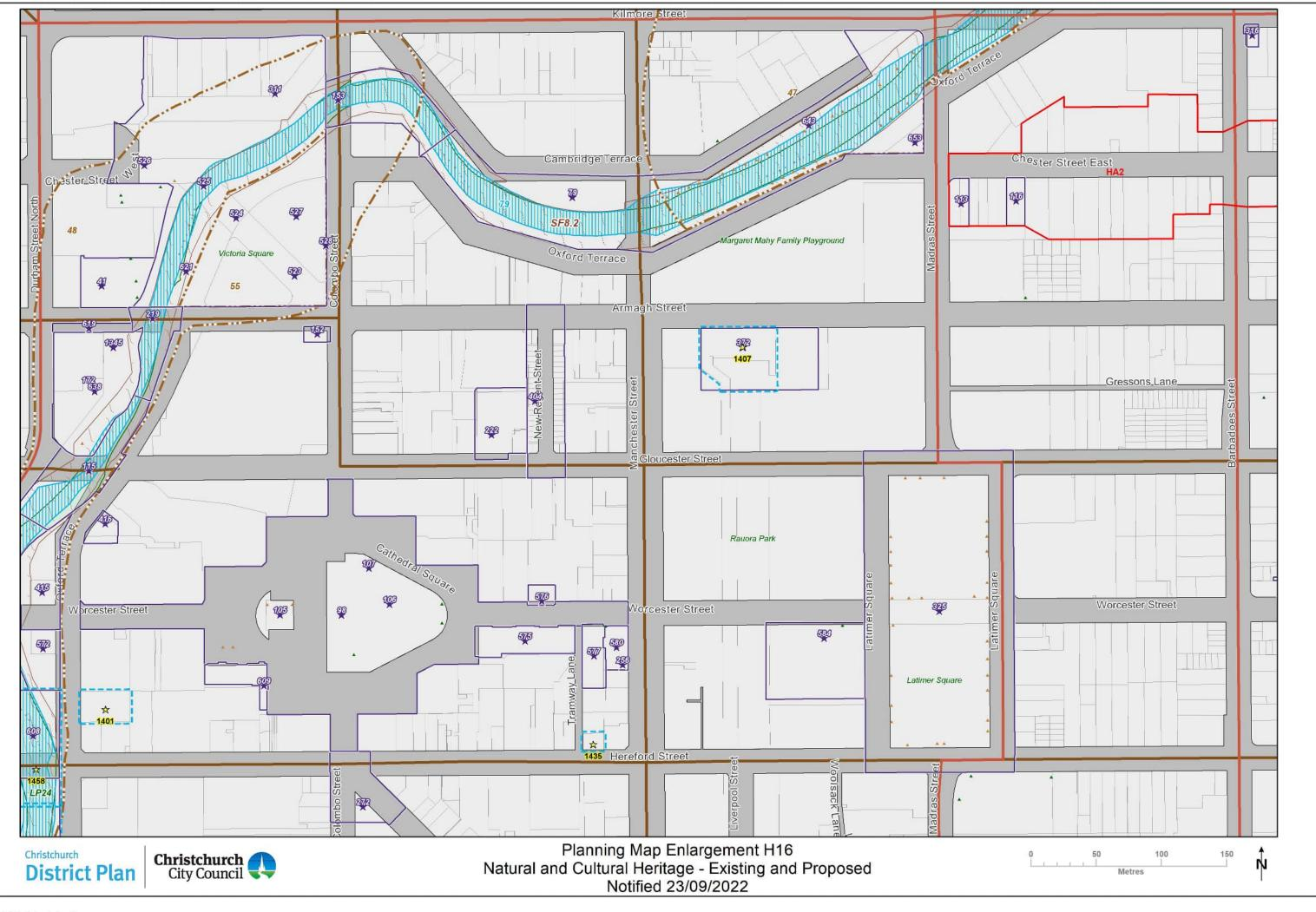
For information, acknowledgements and disclaimers relating to external data sources used in the planning maps please see the Data Sources page: https://ccc.govt.nz/the-council/plans-strategies-policies-and-bylaws/plans/christchurch-district-plan/additional-information/data-sources/





Legend Natural and Cultural Heritage Notified 23/09/2022

GIS & Analytics Team Christchurch City Council



Proposed Plan Change 13

IEGEND BELOV



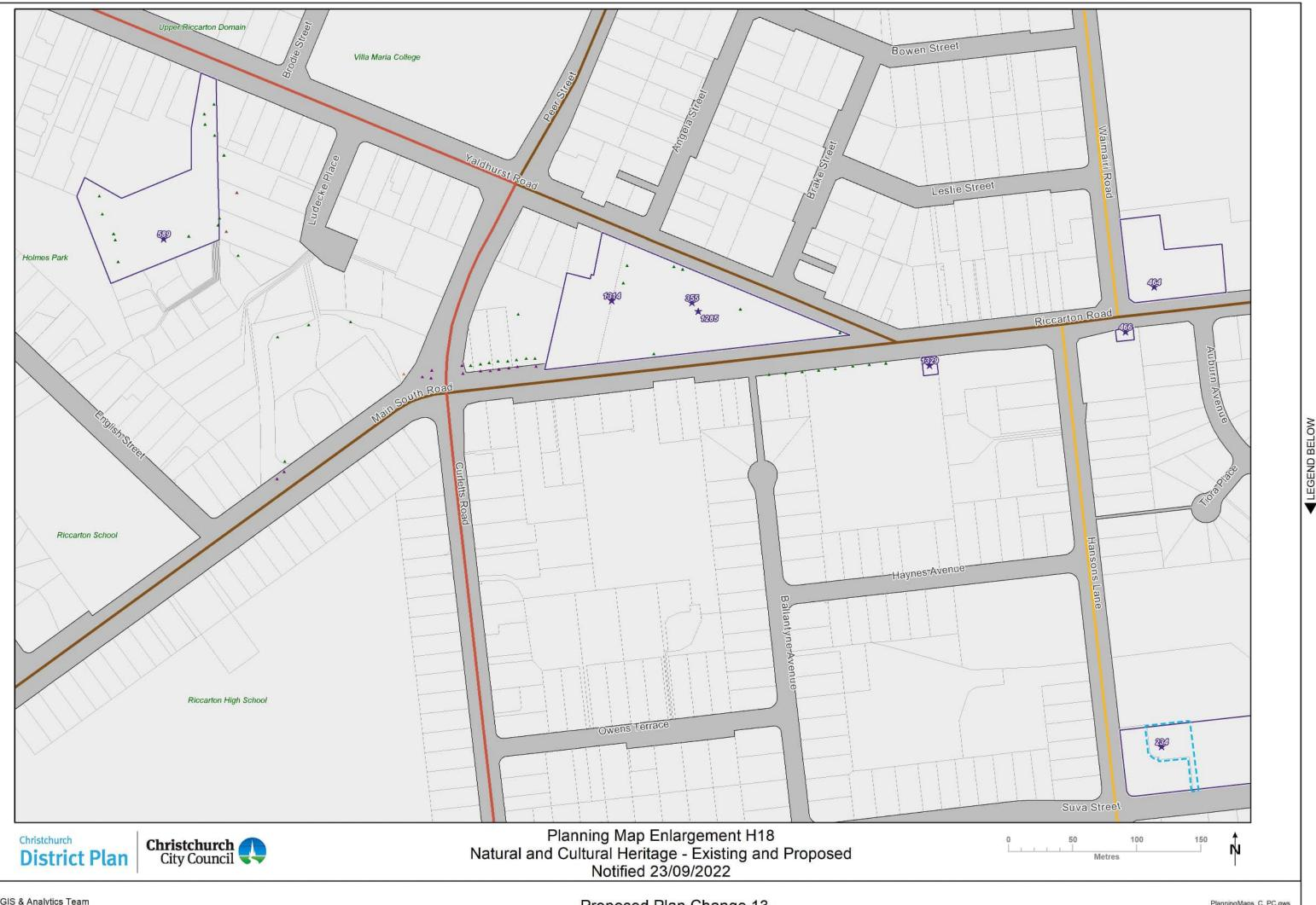
For information, acknowledgements and disclaimers relating to external data sources used in the planning maps please see the Data Sources page: https://ccc.govt.nz/the-council/plans-strategies-policies-and-bylaws/plans/christchurch-district-plan/additional-information/data-sources/





Legend Natural and Cultural Heritage Notified 23/09/2022

GIS & Analytics Team Christchurch City Council



Proposed Plan Change 13



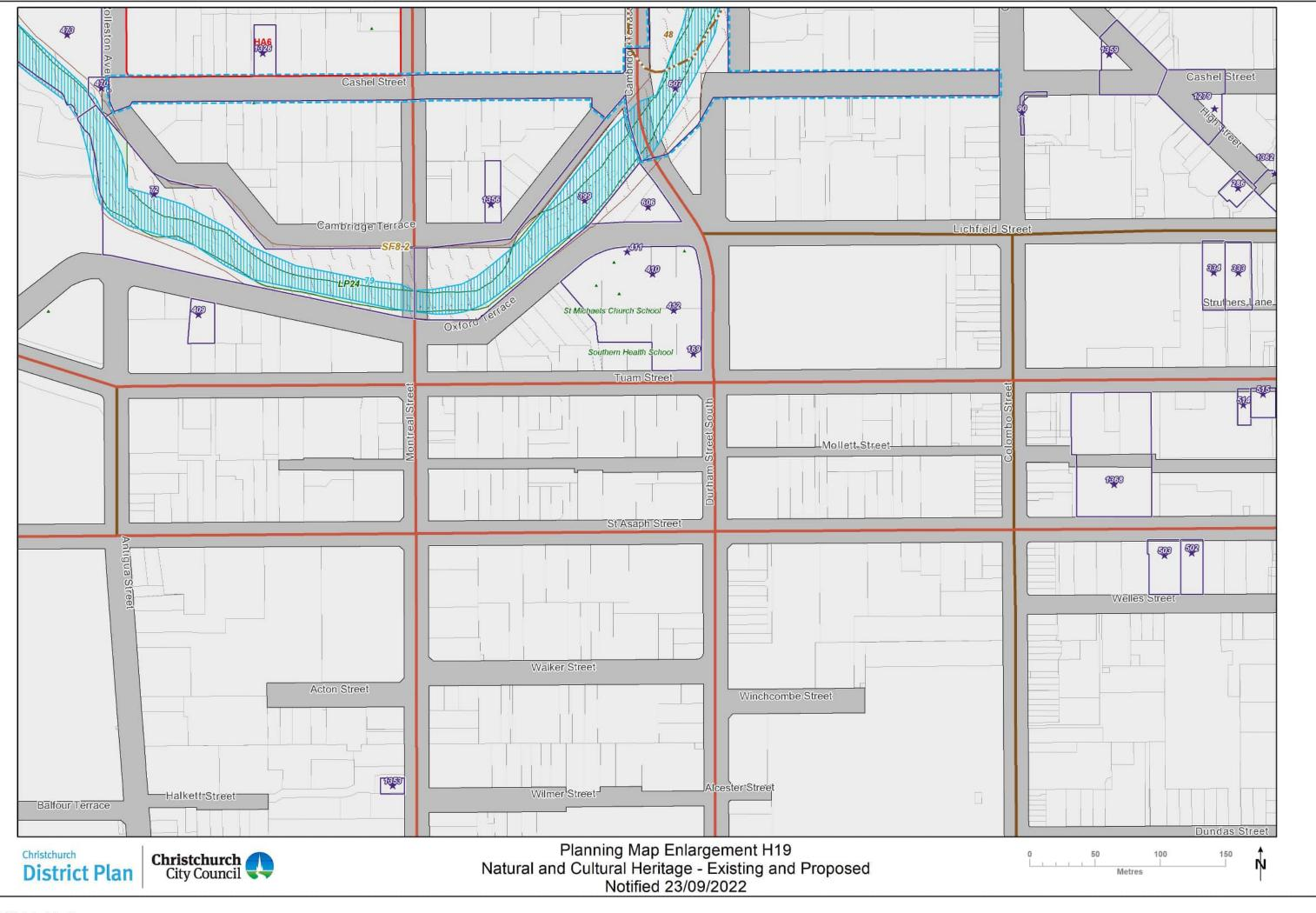
For information, acknowledgements and disclaimers relating to external data sources used in the planning maps please see the Data Sources page: https://ccc.govt.nz/the-council/plans-strategies-policies-and-bylaws/plans/christchurch-district-plan/additional-information/data-sources/





Legend Natural and Cultural Heritage Notified 23/09/2022

GIS & Analytics Team Christchurch City Council



Proposed Plan Change 13

LEGEND BELOW



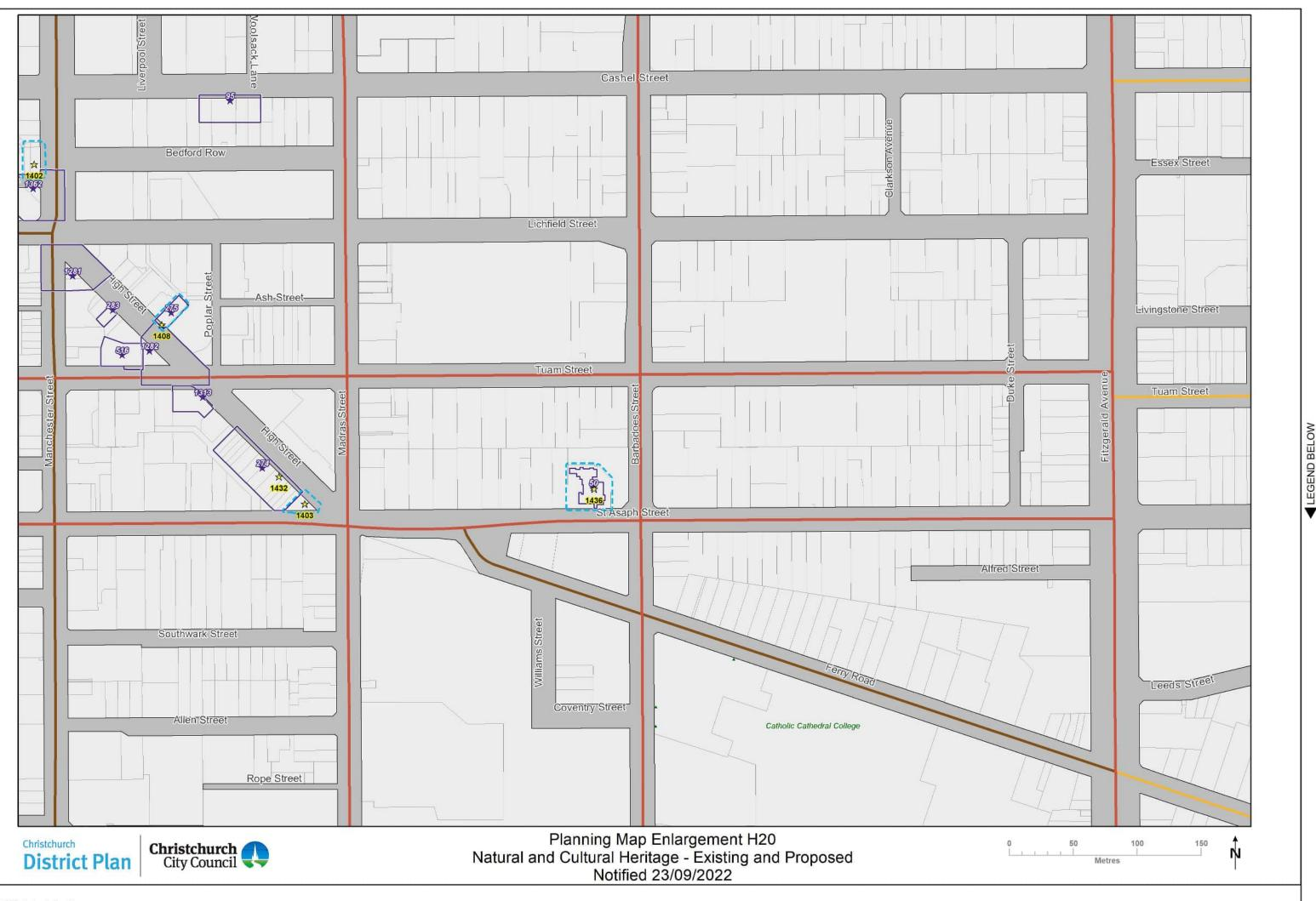
For information, acknowledgements and disclaimers relating to external data sources used in the planning maps please see the Data Sources page: https://ccc.govt.nz/the-council/plans-strategies-policies-and-bylaws/plans/christchurch-district-plan/additional-information/data-sources/





Legend Natural and Cultural Heritage Notified 23/09/2022

GIS & Analytics Team Christchurch City Council



Proposed Plan Change 13



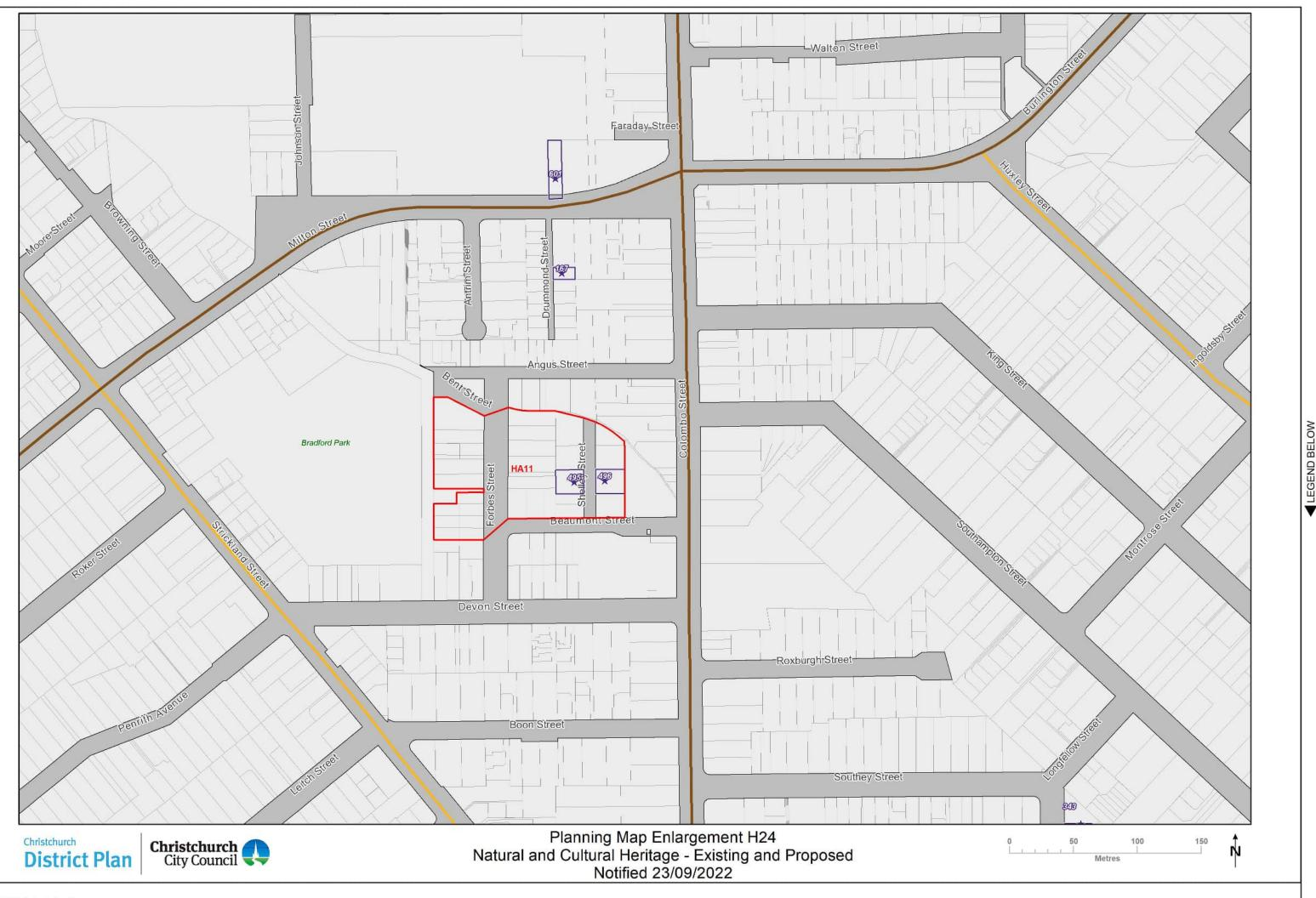
For information, acknowledgements and disclaimers relating to external data sources used in the planning maps please see the Data Sources page: https://ccc.govt.nz/the-council/plans-strategies-policies-and-bylaws/plans/christchurch-district-plan/additional-information/data-sources/





Legend Natural and Cultural Heritage Notified 23/09/2022

GIS & Analytics Team Christchurch City Council



Proposed Plan Change 13



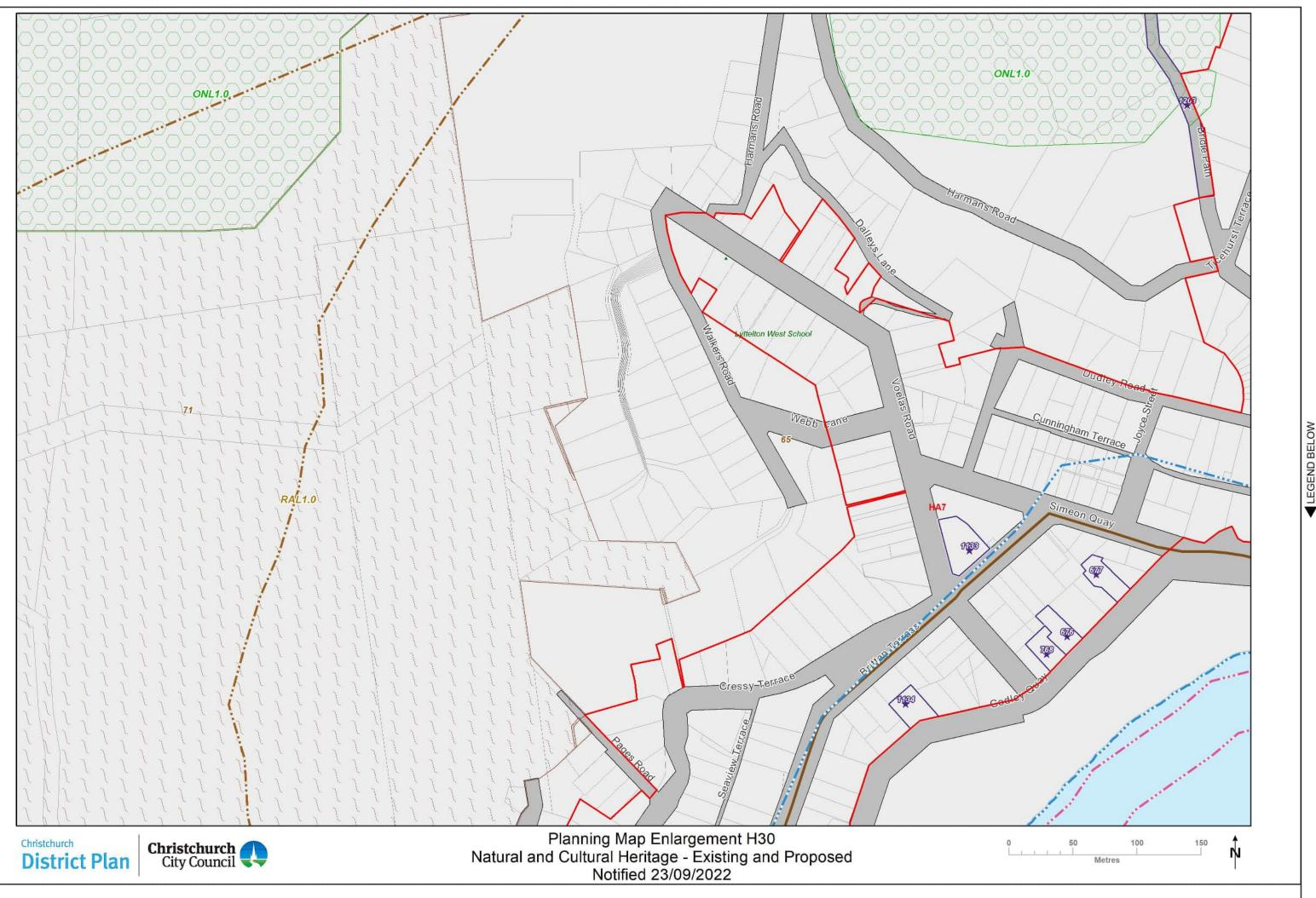
For information, acknowledgements and disclaimers relating to external data sources used in the planning maps please see the Data Sources page: https://ccc.govt.nz/the-council/plans-strategies-policies-and-bylaws/plans/christchurch-district-plan/additional-information/data-sources/





Legend Natural and Cultural Heritage Notified 23/09/2022

GIS & Analytics Team Christchurch City Council



Proposed Plan Change 13



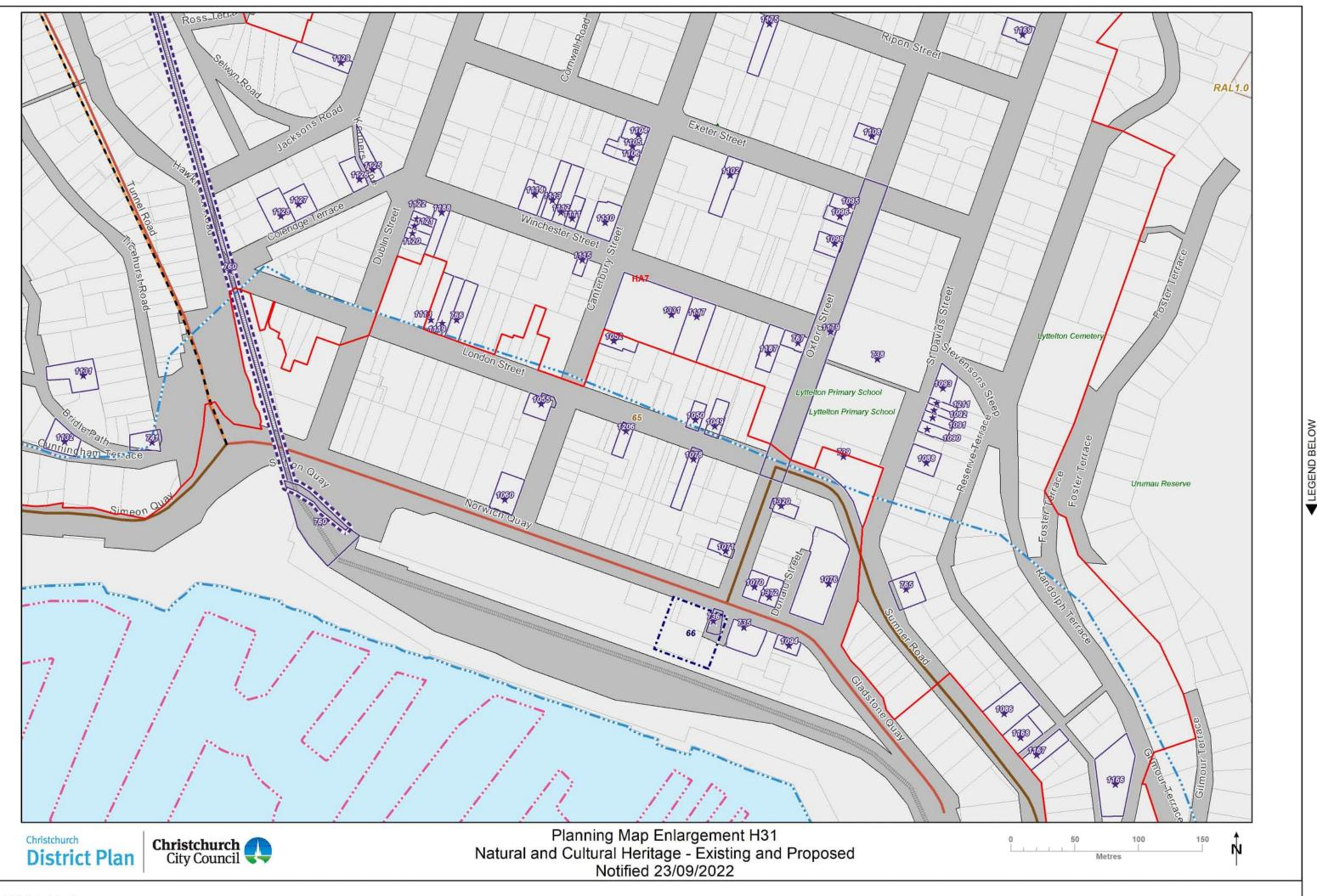
For information, acknowledgements and disclaimers relating to external data sources used in the planning maps please see the Data Sources page: https://ccc.govt.nz/the-council/plans-strategies-policies-and-bylaws/plans/christchurch-district-plan/additional-information/data-sources/





Legend Natural and Cultural Heritage Notified 23/09/2022

GIS & Analytics Team Christchurch City Council



Proposed Plan Change 13



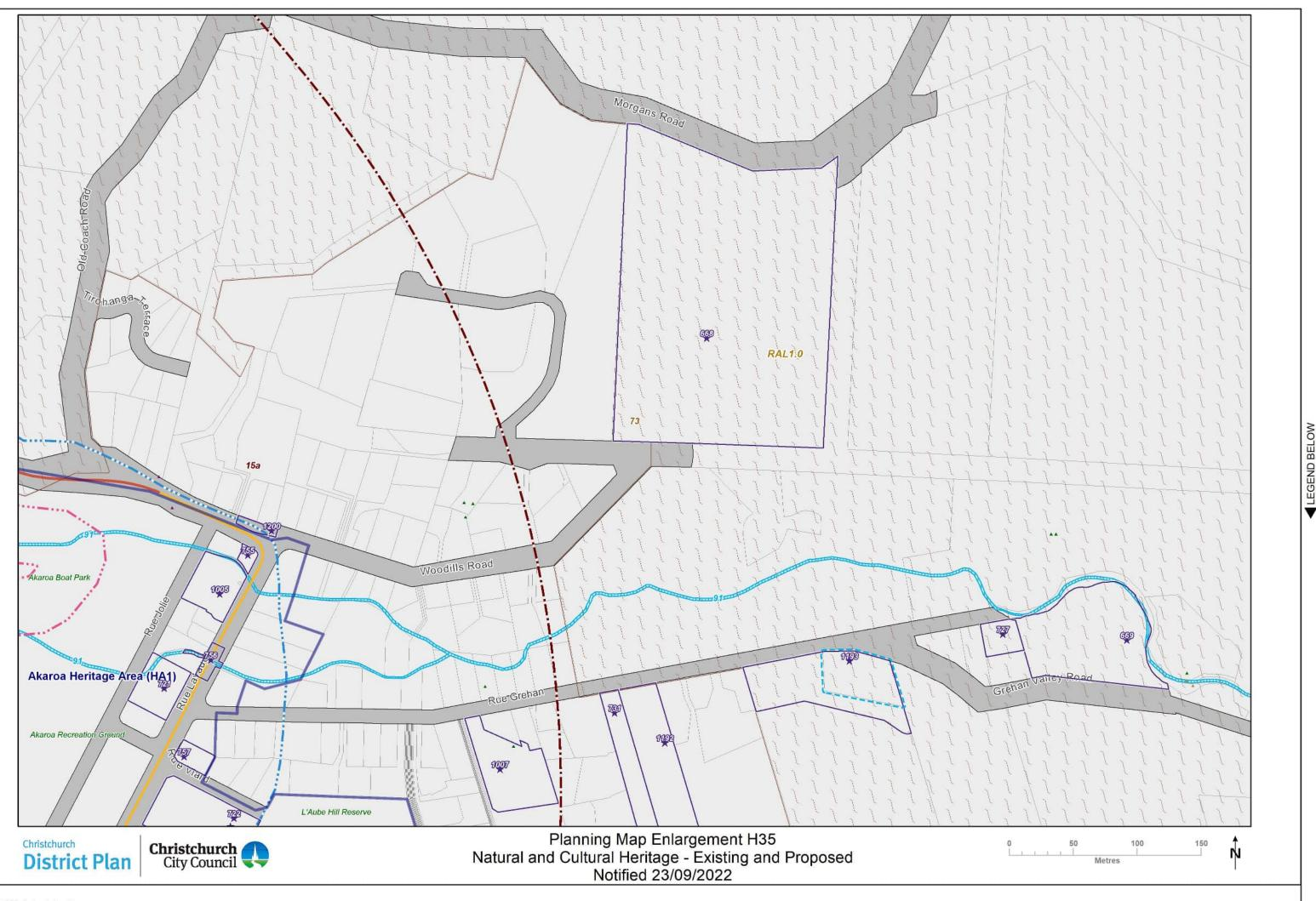
For information, acknowledgements and disclaimers relating to external data sources used in the planning maps please see the Data Sources page: https://ccc.govt.nz/the-council/plans-strategies-policies-and-bylaws/plans/christchurch-district-plan/additional-information/data-sources/





Legend Natural and Cultural Heritage Notified 23/09/2022

GIS & Analytics Team Christchurch City Council



Proposed Plan Change 13



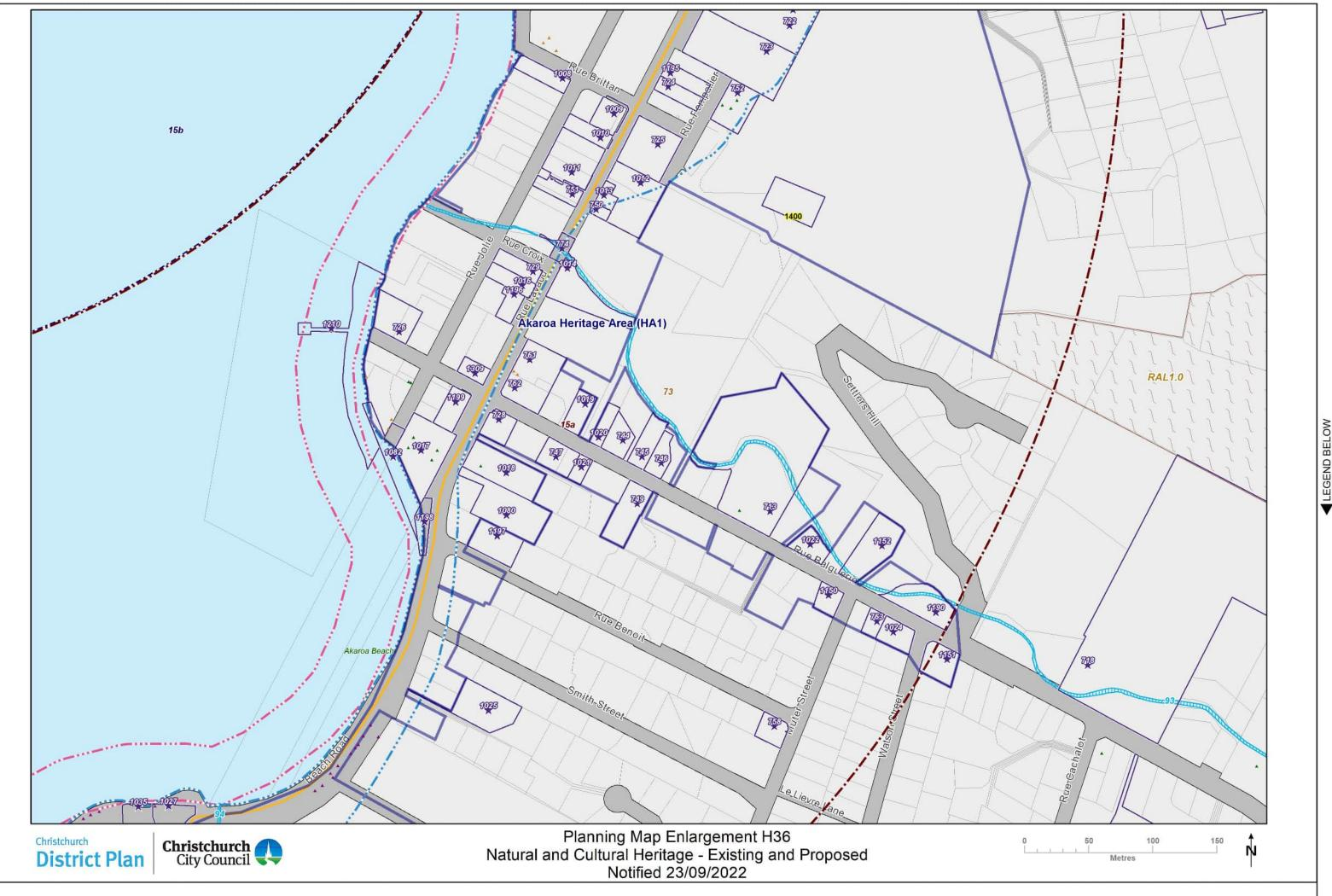
For information, acknowledgements and disclaimers relating to external data sources used in the planning maps please see the Data Sources page: https://ccc.govt.nz/the-council/plans-strategies-policies-and-bylaws/plans/christchurch-district-plan/additional-information/data-sources/





Legend Natural and Cultural Heritage Notified 23/09/2022

GIS & Analytics Team Christchurch City Council



Proposed Plan Change 13



For information, acknowledgements and disclaimers relating to external data sources used in the planning maps please see the Data Sources page: https://ccc.govt.nz/the-council/plans-strategies-policies-and-bylaws/plans/christchurch-district-plan/additional-information/data-sources/





Legend Natural and Cultural Heritage Notified 23/09/2022

GIS & Analytics Team Christchurch City Council



Proposed Plan Change 13



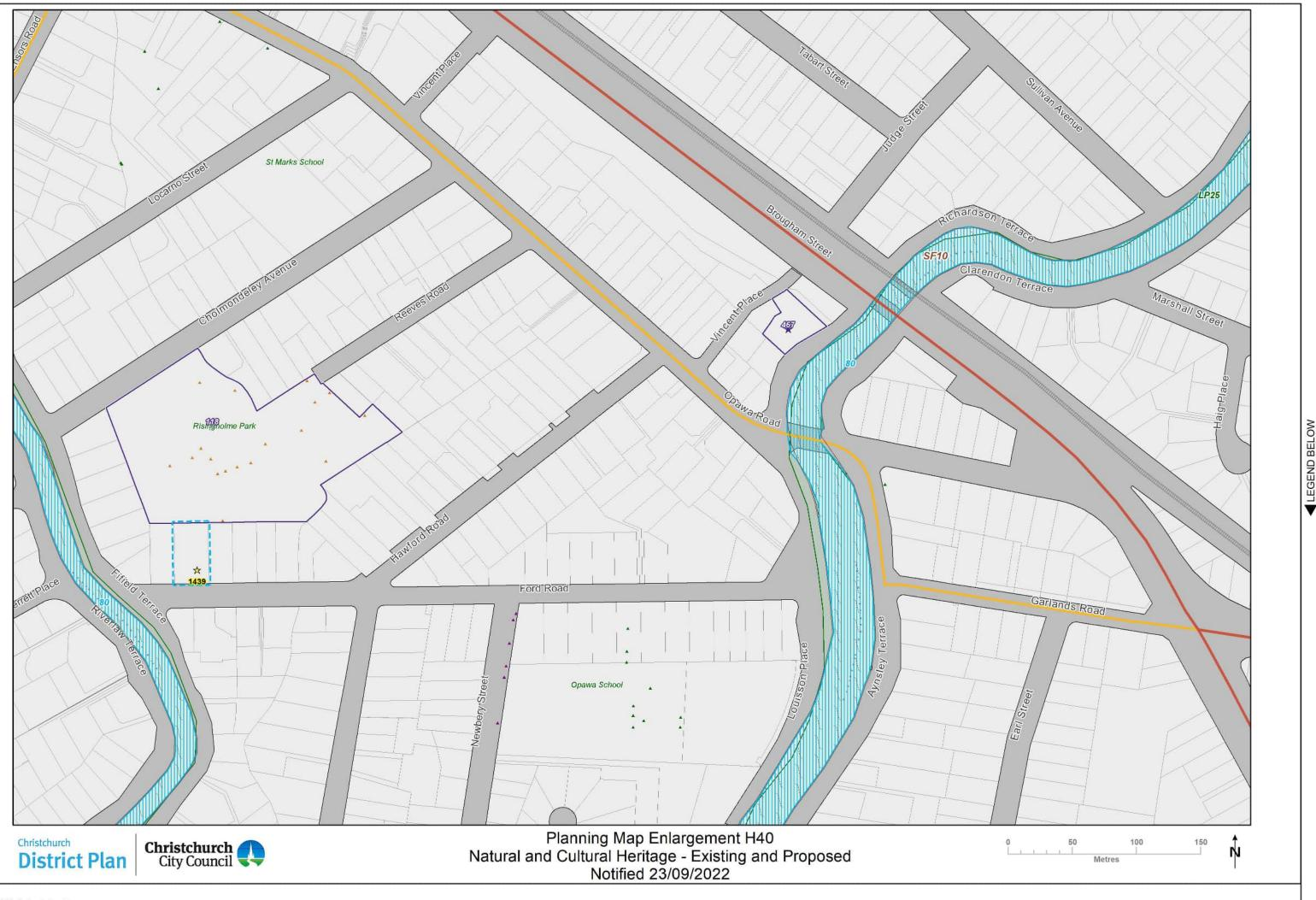
For information, acknowledgements and disclaimers relating to external data sources used in the planning maps please see the Data Sources page: https://ccc.govt.nz/the-council/plans-strategies-policies-and-bylaws/plans/christchurch-district-plan/additional-information/data-sources/





Legend Natural and Cultural Heritage Notified 23/09/2022

GIS & Analytics Team Christchurch City Council



Proposed Plan Change 13



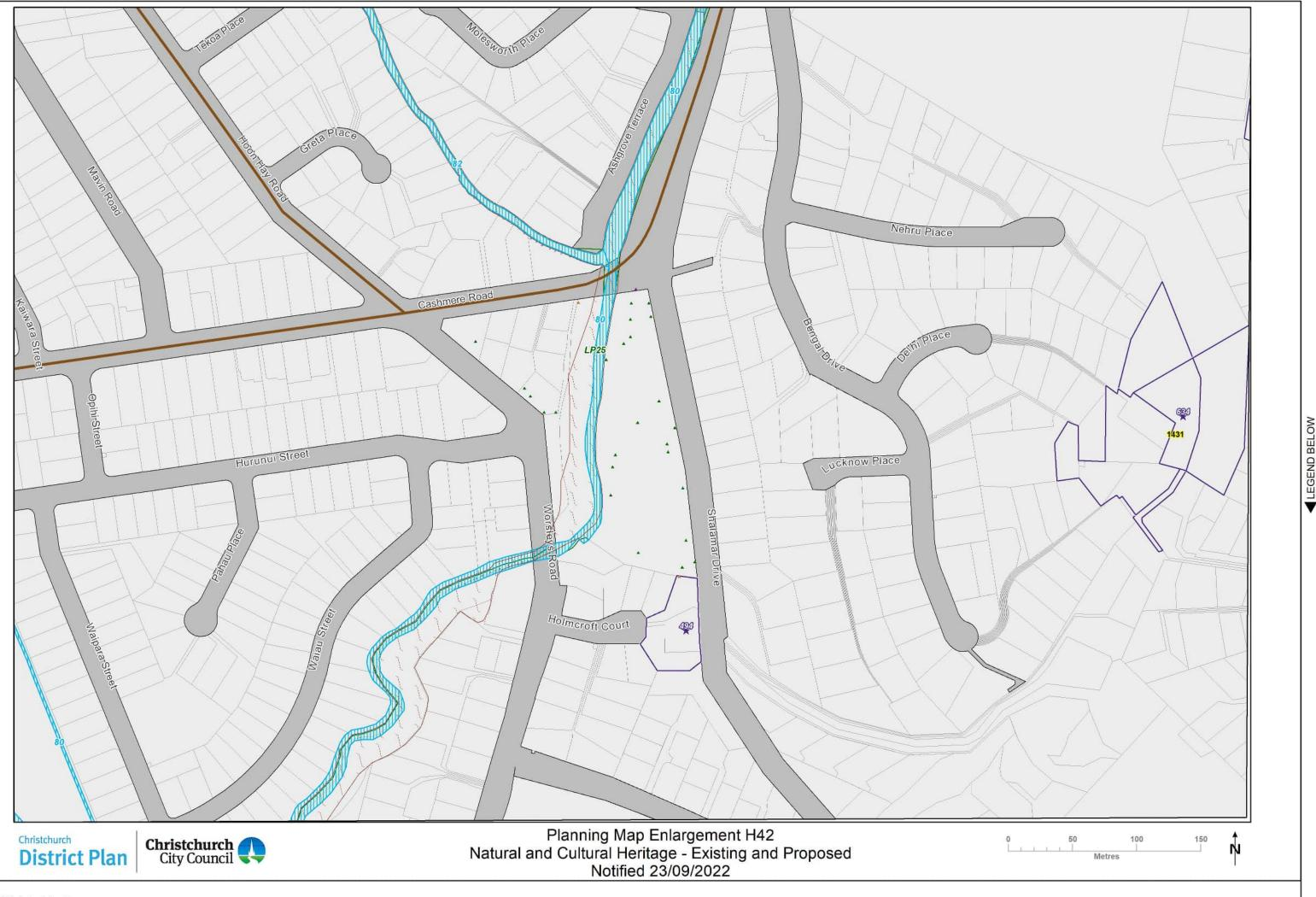
For information, acknowledgements and disclaimers relating to external data sources used in the planning maps please see the Data Sources page: https://ccc.govt.nz/the-council/plans-strategies-policies-and-bylaws/plans/christchurch-district-plan/additional-information/data-sources/





Legend Natural and Cultural Heritage Notified 23/09/2022

GIS & Analytics Team Christchurch City Council



Proposed Plan Change 13



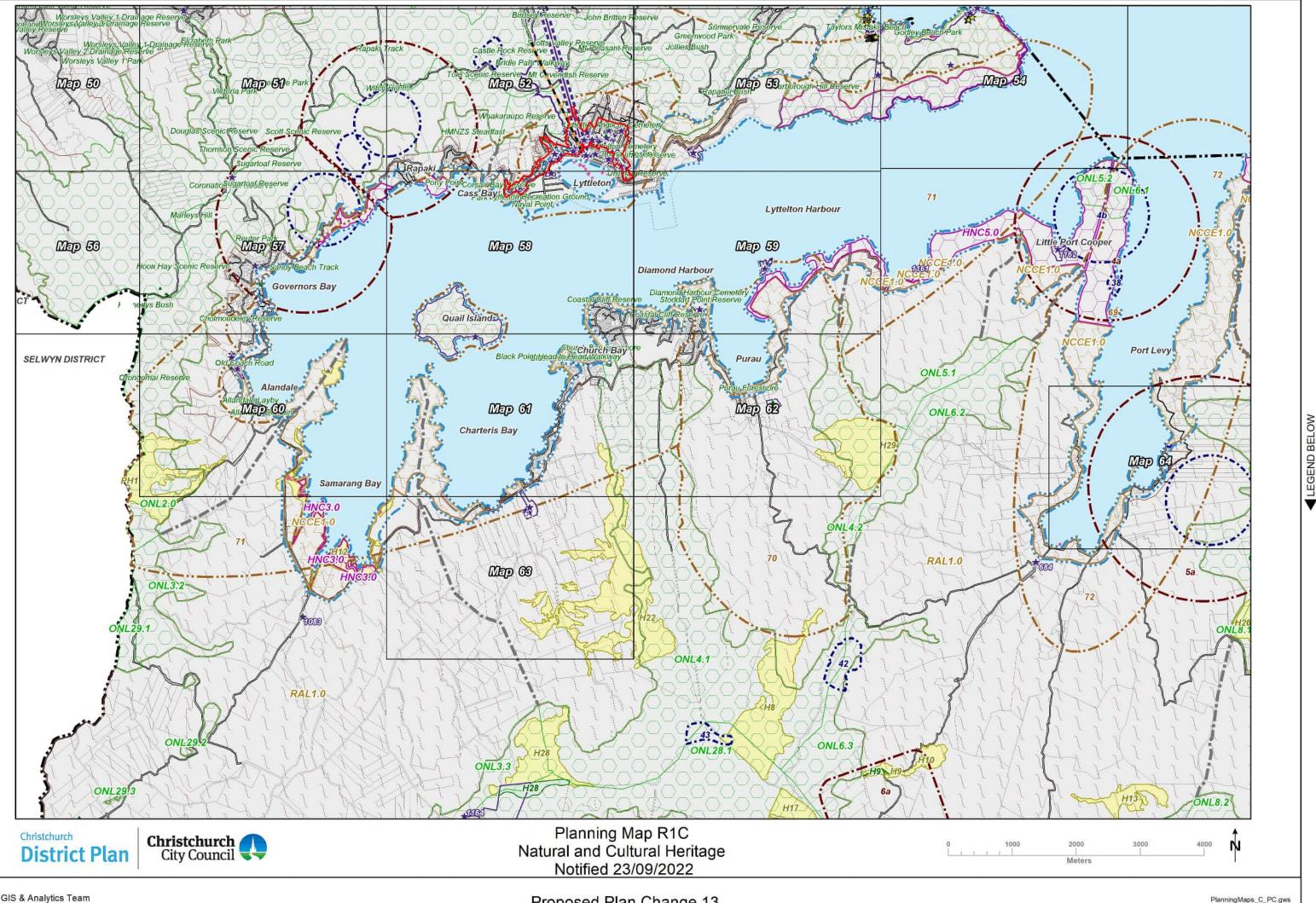
For information, acknowledgements and disclaimers relating to external data sources used in the planning maps please see the Data Sources page: https://ccc.govt.nz/the-council/plans-strategies-policies-and-bylaws/plans/christchurch-district-plan/additional-information/data-sources/





Legend Natural and Cultural Heritage Notified 23/09/2022

GIS & Analytics Team Christchurch City Council



PlanningMaps\_C\_PC.gws Date:23/08/2022



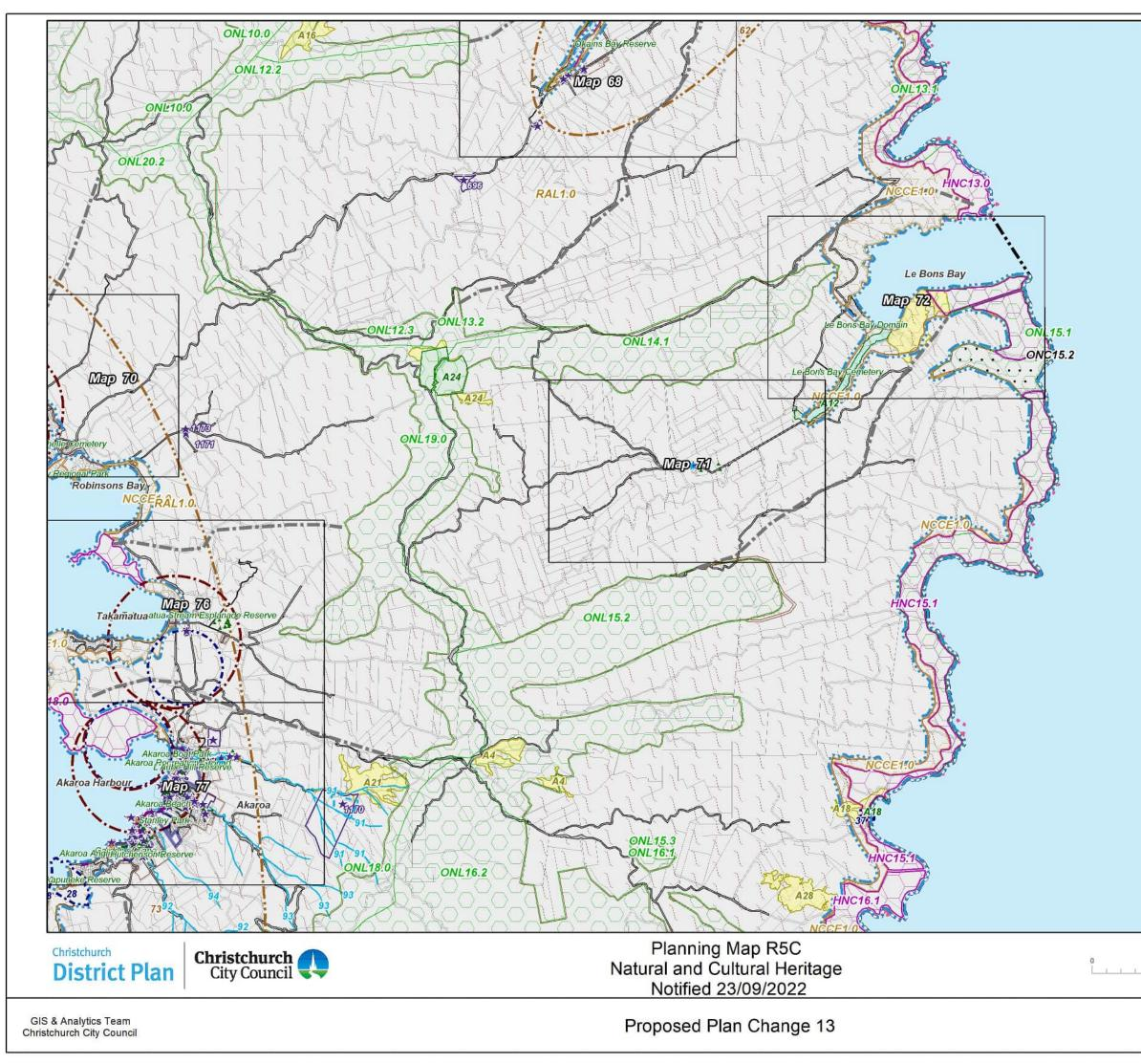
For information, acknowledgements and disclaimers relating to external data sources used in the planning maps please see the Data Sources page: https://ccc.govt.nz/the-council/plans-strategies-policies-and-bylaws/plans/christchurch-district-plan/additional-information/data-sources/





Legend Natural and Cultural Heritage Notified 23/09/2022

GIS & Analytics Team Christchurch City Council



| South Pac | ific Ocean          |      |      |  |        |
|-----------|---------------------|------|------|--|--------|
| 1000      | 2000<br>I<br>Meters | 3000 | 4000 | ₩<br>N<br>N<br>N<br>N<br>N<br>N<br>N<br>N<br>N<br>N<br>N<br>N<br>N | 2C aws |



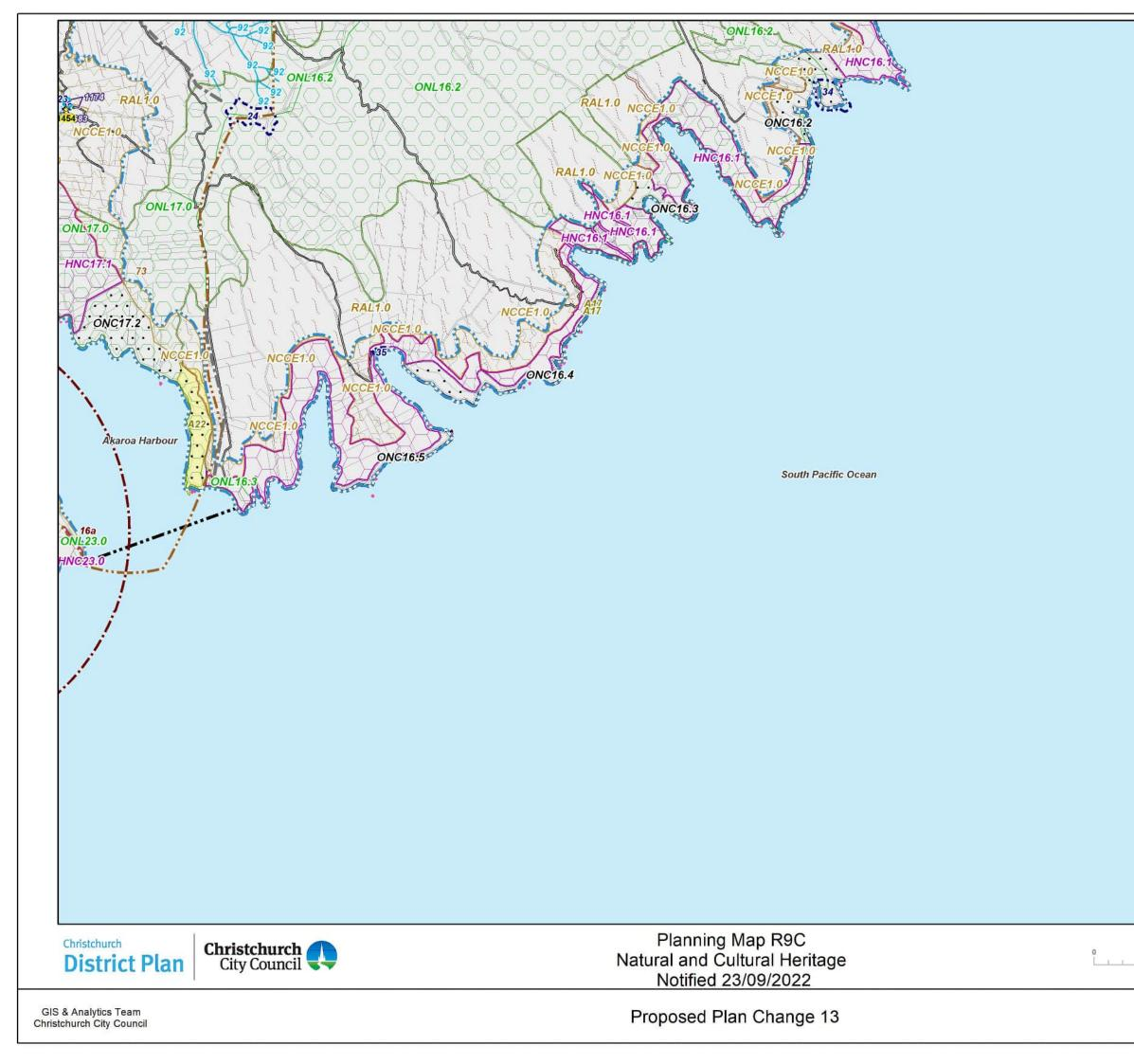
For information, acknowledgements and disclaimers relating to external data sources used in the planning maps please see the Data Sources page: https://ccc.govt.nz/the-council/plans-strategies-policies-and-bylaws/plans/christchurch-district-plan/additional-information/data-sources/





Legend Natural and Cultural Heritage Notified 23/09/2022

GIS & Analytics Team Christchurch City Council



| 1000        | 2000                | 3000     | 4000                       | Ň                         |       |
|-------------|---------------------|----------|----------------------------|---------------------------|-------|
| 1000<br>1 1 | 2000<br> <br>Meters | 3000<br> | 4000<br><br>Planr<br>Date: | ingMaps_C_P<br>23/08/2022 | C.gws |



For information, acknowledgements and disclaimers relating to external data sources used in the planning maps please see the Data Sources page: https://ccc.govt.nz/the-council/plans-strategies-policies-and-bylaws/plans/christchurch-district-plan/additional-information/data-sources/





Legend Natural and Cultural Heritage Notified 23/09/2022

GIS & Analytics Team Christchurch City Council